

### ORDINARY COUNCIL MEETING

Notice is hereby given that an Ordinary Meeting of Council will be held on Wednesday 21 May 2014 at the Council Chambers, Nabawa, commencing at 9:00am.

> Maurice Battilana CHIEF EXECUTIVE OFFICER

# UNCONFIRMED MINUTES

**MAY 2014** 

### DISCLAIMER



No responsibility whatsoever is implied or accepted by the Shire of Chapman Valley for any act, omission or statement or intimation occurring during Council Meeting. The Shire of Chapman Valley disclaims any liability for any loss whatsoever and howsoever caused arising out of reliance by any person or legal entity on any such act, omission or statement or intimation occurring during Council or Committee Meetings.

Any person or legal entity who acts or fails to act in reliance upon any statement, act or omission made in a Council Meeting does so at that person's or legal entity's own risk.

The Shire of Chapman Valley warns that anyone who has any application or request with the Shire of Chapman Valley must obtain and should rely on

### WRITTEN CONFIRMATION

of the outcome of the application or request of the decision made by the Shire of Chapman Valley.

Maurice Battilana CHIEF EXECUTIVE OFFICER

### INDEX

### 1.0 DECLARATION OF OPENING/ANNOUNCEMENTS OF VISITORS

### 2.0 LOYAL TOAST

### 3.0 RECORD OF ATTENDANCE / APOLOGIES / LEAVE OF ABSENCE (PREVIOUSLY APPROVED)

### 4.0 PUBLIC QUESTION TIME

### 5.0 APPLICATIONS FOR LEAVE OF ABSENCE

### 6.0 DISCLOSURE OF INTEREST

Members should fill in Disclosure of Interest forms for items in which they have a financial, proximity or impartiality interest and forward these to the Presiding Member before the meeting commences.

#### Section 5.60A:

"a person has a **financial interest** in a matter if it is reasonable to expect that the matter will, if dealt with by the local government, or an employee or committee of the local government or member of the council of the local government, in a particular way, result in a financial gain, loss, benefit or detriment for the person."

#### Section 5.60B:

"a person has a **proximity interest** in a matter if the matter concerns – (a) a proposed change to a planning scheme affecting land that adjoins the person's land; or (b) a proposed change to the zoning or use of land that adjoins the person's land; or (c) a proposed development (as defined in section 5.63(5)) of land that adjoins the person's land."

#### Regulation 34C (Impartiality):

"interest means an interest that could, or could reasonably be perceived to, adversely affect the impartiality of the person having the interest and includes an interest arising from kinship, friendship or membership of an association."

### 7.0 PETITIONS/DEPUTATIONS/PRESENTATIONS

Receival of petition regarding Bill Hemsley Park (previously provided under separate cover)

### 8.0 CONFIRMATION OF MINUTES FROM PREVIOUS MEETINGS

8.1 Ordinary Meeting of Council – 16 APRIL 2014 (*Previously provided under separate cover*)

### 9.0 OFFICERS REPORTS

### 9.1 MANAGER OF PLANNING

- 9.1.1 Proposed Subdivision, Waggrakine
- 9.1.2 Draft State Planning Policy 3.7 Planning For Bushfire Risk Management; & Draft Planning For Bushfire Risk Management Guidelines

### 9.2 FINANCE

- 9.2.1 Financial Reports for April 2014
- 9.2.2 Differential Rates 2014/2015
- 9.2.3 Local Government Master Lending Agreement
- 9.2.4 Shire of Chapman Valley 2014/15 Schedule of Fees and Charges

### 39

### PAGE NO.

7

3

### 9.3 CHIEF EXECUTIVE OFFICER

- 9.3.1 Commonwealth Audit Commission Funding To Local Governments
- 9.3.2 Chapman Valley Bush Fire Notice 2014/15
- 9.3.3 Annual Tenders 2014/2015
- 9.3.4 Review of Delegation Register
- 9.3.5 Review of Council Policies

### 10.0 ELECTED MEMBERS MOTIONS OF WHICH PREVIOUS NOTICE HAS BEEN GIVEN

- 11.0 ANNOUNCEMENTS BY PRESIDING MEMBER WITHOUT DISCUSSION
- 12.0 URGENT BUSINESS APPROVED BY THE PRESIDING MEMBER OR BY A DECISION OF THE COUNCIL
- 13.0 MATTERS FOR WHICH MEETING TO BE CLOSED TO MEMBERS OF THE PUBLIC
  - 13.1 Legal Agreement for removal of sand drift from Binnu East Road

### 14.0 CLOSURE

### **ORDER OF BUSINESS:**

### 1.0 DECLARATION OF OPENING/ANNOUNCEMENTS OF VISITORS

The Chairman, Cr Collingwood welcomed Elected Members and Staff and declared the meeting open at 9.04am

### 2.0 LOYAL TOAST

### 3.0 RECORD OF ATTENDANCE/APOLOGIES/LEAVE OF ABSENCE (PREVIOUSLY APPROVED)

### 3.1 Present

### a. Councillors

Member	Ward
Cr John Collingwood - President	North East Ward
Cr Trevor Royce	North East Ward (from 10.47am)
Cr Anthony Farrell	North East Ward (till 11.55am)
Cr Kirrilee Warr	North East Ward
Cr Peter Humphrey	South West Ward
Cr Veronica Wood	South West Ward
Cr Ian Maluish	South West Ward
Cr Pauline Forrester	North East Ward

### b. Staff

Officer	Position
Mr Maurice Battilana	Chief Executive Officer
Mr Simon Lancaster	Manager of Planning
Mrs Karen McKay	Executive Assistant (Minute Taker)
Dianne Raymond	Office Manager (from 9.53am to 10.40am)
Kristy Williams	Accountant ((from 9.53am to 10.40am)

### c. Visitors

Name	
Pedro Fonseca	Parkfalls Resident (till 9.20am)
Jill Thompson	Parkfalls Resident (till 9.20am)

### 3.2 <u>Apologies</u>

\_

Councillor	Ward
Nil	

### 4.0 PUBLIC QUESTION TIME

4.1 <u>Questions On Notice</u>

Nil

4.2 <u>Questions Without Notice</u>

Nil

### 5.0 APPLICATIONS FOR LEAVE OF ABSENCE

Nil

### 6.0 DISCLOSURE OF INTEREST

Nil

### 7.0 PETITIONS/DEPUTATIONS/PRESENTATIONS

A Petition regarding Bill Hemsley Park was received by Council.

Mr Fonesca and Ms Thompson addressed the meeting with their concerns regarding the draft concept plan for the Bill Hemsley Park.

Mr Fonesca questioned whether the Shire had considered the concerns of residents addressed in the petition?

Cr Collingwood answered that Council has not considered the petition at this stage.

Mr Fonesca read the petition with the concerns to Councillors and asked if the Shire had considered the possibility of undesirable use in the area and whether this could be an issue?

Cr Collingwood advised that currently this is still a Draft Concept Plan and these issues would need to be addressed by the Bill Hemsley Park Management Committee then by Council.

Mr Fonesca asked have the costs on ongoing maintenance been considered.

Cr Collingwood advised that the ongoing maintenance would be covered by all ratepayers in the Shire of Chapman Valley and that the committee will look at this also.

Cr Humphrey questioned whether representatives who have signed the petition can attend the Bill Hemsley Park Management Committee to address their concerns?

The Chief Executive Officer advised this Committee was not open to the public; however, the Committee could invite guests to to meeting if the considered this necessary to assist with their determinations.

Cr Maluish advised that he and Mr Tom Davies had a meeting with residents as representatives of the Parkfalls Management Committee and thought that all issues had been addressed.

Mr Fonesca stated he was not of the same opinion as Cr Maluish & Mr Davies and though the petitioners had a clearer understanding of the history they had not agreed to anything.

Cr Collingwood thanked Mr Fonesca and Ms Thompson for attending the meeting.

Mr Fonesca and Ms Thompson left the meeting at 9.20am

### 8.0 CONFIRMATION OF MINUTES FROM PREVIOUS MEETINGS

8.1 Ordinary Meeting of Council held on Wednesday 16 April 2014

That the minutes of the Ordinary Meeting of Council held Wednesday 16 April 2014 be confirmed as a true and accurate record.

### **COUNCIL RESOLUTION**

MOVED: CR FARRELL SECONDED: CR FORRESTER

That the minutes of the Ordinary Meeting of Council held Wednesday 16 April 2014 be confirmed as a true and accurate record.

Voting 7/0 CARRIED Minute Reference 04/14-1

### 9.0 OFFICERS REPORTS

## 9.1 Manager of Planning May 2014

### **Contents**

### 9.1 AGENDA ITEMS

- 9.1.1 Proposed Subdivision, Waggrakine
- 9.1.2 Draft State Planning Policy 3.7 Planning For Bushfire Risk Management; & Draft Planning For Bushfire Risk Management Guidelines

AGENDA ITEM:	9.1.1
SUBJECT:	PROPOSED SUBDIVISION, WAGGRAKINE
PROPONENT:	LANDWEST FOR D.BADDELEY
SITE:	LOT 172 DOLBYS DRIVE, WAGGRAKINE
FILE REFERENCE:	A1220
PREVIOUS REFERENCE:	08/13-2 & 04/14-2
DATE:	12 MAY 2014
AUTHOR:	SIMON LANCASTER

### DISCLOSURE OF INTEREST

Nil.

### BACKGROUND

Council is in receipt of correspondence from the Western Australian Planning Commission ('WAPC') seeking its comment upon an application to subdivide Lot 172 Dolbys Drive, Waggrakine. This report recommends conditional support for the subdivision application.

### COMMENT

Lot 172 Dolbys Drive is a 4.0001ha property that contains a residence and outbuilding located at the northern end which is elevated at the 65m contour, the property slopes southwards for approximately 300m down to the Dolby Creek which runs through the property at the 45m contour, there is a paddock used for the agistment of horses south of Dolby Creek that front Dolbys Drive. Lot 172 is largely cleared with the exception of some native vegetation along the Dolby Creek.

The residence upon Lot 172 gains access across Dolby Creek via a concrete culvert crossing point and common gravel driveway that is each half owned (with reciprocal access rights for the other half) by the landowners of Lot 172 and neighbouring Lot 171 to the east.



Figure 1 - Location Plan for Lot 172 Dolbys Drive, Waggrakine

The applicant proposes to excise the portion of the property that is south of Dolbys Creek onto a separate lot. Given that the area of Lot 172 that is north of Dolby Creek does not have any alternative road frontage to Dolbys Drive this would normally necessitate the connection being provided by the creation of a battleaxe access leg.

However, the Shire has been working towards achieving a recreational and native vegetation corridor along the Dolby Creek with the ultimate long-term strategic vision of linking the Moresby Range and the coast with a walking trail and wildlife corridor. The proposed subdivision represents an opportunity to create another section of this corridor as a reserve, but as the battleaxe access leg would create a strip of privately owned land across the watercourse, alternative solutions have been explored in this instance.



Figure 2 – Aerial photograph of Lot 172 Dolbys Drive, Waggrakine

Representatives of the Department of Water and Shire staff met with the landowner, their planning consultant and surveyor on-site to discuss the required width of a potential foreshore reserve. Following inspection of the relevant section of the Dolby Creek watercourse, Department of Water and Shire staff requested an area for the foreshore reserve greater than is currently fenced on-site, this being a conservative approach to allow for future potential embankment movement. This conservative approach was taken as the Shire would be responsible for the foreshore reserve, and the walk trail would need to be placed on an alignment that is sufficiently setback from the creek bank as it exists now and into the future.

Whilst the anticipated Shire assets ultimately within this section of the corridor would be limited to a walk trail and potentially some limestone benches, similar to those constructed elsewhere along Dolby Creek, the Shire must be mindful that when Dolby Creek does experience a flow event it can be quite significant as evidenced in Figure 3 (taken 1.1km downstream at the Chapman Road crossing) and there are numerous examples of infrastructure not having been appropriately setback in the wider region (e.g. the Beresford footpath and Drummond Cove basketball court) and therefore the foreshore reserve should be created at an appropriate width.

The subdivision application for Lot 172 Dolbys Drive, Waggrakine is included as Attachment 1.



Figure 3 – Dolby Creek during 1 in 200 year rainfall event

Figure 4 – Dolby Creek section within Lot 172



The creation of a foreshore reserve at the more conservative width recommended by the Department of Water does have the impact of reducing the area of land for the lot on the south side of Dolby Creek to 6,347m<sup>2</sup>. It is noted that this lot would be significantly less than the 1ha lot size normally required within the 'Rural Residential' zone, although there is some precedent for this with 19 lots within the Dolby Creek Estate to the east being permitted to be created below 1ha (with 4 of these being less than 7,000m<sup>2</sup> and the smallest being 6,771m<sup>2</sup>). This precedent was supported on the basis that the lots would have met a 1ha lot size requirement without the creation of a foreshore reserve, but the Shire instead sought the creation of a foreshore reserve to better serve the community with a passive recreational area that would ultimately form part of a wider recreational and conservation network. The developer for the Dolby Creek Estate provided the necessary 7.5298ha free of cost, prepared a Foreshore Management Plan and made payment toward its implementation.

The proposed southern lot would be 6,347m<sup>2</sup> in area and is currently vacant and used for the agistment of horses. The proposed northern lot would be 2.7626ha in area and would contain the existing residence, outbuilding and stables, this lot is proposed to gain access via a 1,354m<sup>2</sup> Right of Way ('ROW') that would be 8m in width. The ROW would incorporate the access for the

northern lot and the right of carriageway easement that serves adjoining Lot 171 to the east. The ROW could be widened by a further 8m at such time as adjoining Lot 171 was subdivided (extinguishing the need for a right of carriageway easement serving Lot 172 across Lot 171) thereby creating a 16m width access leg that could be converted to a road reserve, or maintained as a ROW. The foreshore reserve that is proposed to be created through this subdivision would be 4,669m<sup>2</sup> in area.



Figure 5 – View of north bank of Dolby Creek within Lot 172

Figure 6 – View of south bank of Dolby Creek within Lot 172



### STATUTORY ENVIRONMENT

Lot 172 Dolbys Drive, Waggrakine is zoned 'Rural Residential 1' under Shire of Chapman Valley Local Planning Scheme No.2 ('the Scheme'). Section 4.2.4 of the Scheme lists the objectives of the 'Rural Residential' zone are to:

"(a) Provide for residential development within a low-density environment;

(b) Provide for other land-uses compatible with a high level of residential amenity;

(c) Prevent the establishment of land-uses more appropriately undertaken in commercial and/or industrial areas; and

(d) Protect the environmental and landscape values of the land."

Figure 7 – extract from the Scheme No.2 map illustrating the location of Lot 172 in context to the section of the Dolby Creek corridor that has already been created and the Special Control Area 2 - Moresby Range Landscape Protection Area zone



Section 1.6 sets out the aims of the Scheme, for which Council should have regard for, and this includes:

- "(a) Provide for a variety of lifestyle opportunities;
- (b) Provide for appropriate diversification of agricultural and other economic activities;
- (c) Preserve agriculturally productive land and protect such land from ad hoc fragmentation or incompatible development;
- (d) Protect, preserve and enhance the environment, natural and cultural heritage, and landscape and streetscape values;
- (f) Protect the landscape and environmental values of the Moresby Ranges and associated valleys;
- (g) Protect, and provide for the appropriate development of, coastal and riverine areas, and water supplies."

Section 5.19 of the Scheme lists the following general requirements for the Rural Residential zone:

"5.19.1 Structure Plan

- (a) Subdivision, development and land use shall generally be in accordance with the structure plan as adopted by the Local Government and the Western Australian Planning Commission;
- (b) Subdivision, development and land-use shall generally be in accordance with any other matters outlined on the structure plan; and
- (c) In addition to such other provisions of the Scheme as may affect it, any land that is included in a Rural Residential Zone or Rural Smallholding Zone shall be subject to those provisions as may be specifically set out against it in Schedules 11 or 12.
- 5.19.2 Dwellings Only one dwelling is permitted on any lot within the Rural Residential and Rural Smallholding zone, although the Local Government may, at its discretion, also approve one ancillary accommodation unit.
- 5.19.3 Vegetation

- (a) No clearing or destruction of any remnant vegetation or revegetation shall be permitted except for:
  - (i) Clearing to comply with the requirements of the Bush Fires Act 1954 (as amended), the Local Government's Bush Fire Notice and/or any fire management plan endorsed by the Local Government, and the Environmental Protection (Clearing of Native Vegetation) Regulations 2004;
  - (ii) Clearing for vehicular access or fire breaks specifically identified on the subdivision guide or structure plan;
  - (iii) Clearing as may reasonably be required to accommodate an approved building and curtilage, or vehicular access to an approved building or other land use approved by the Local Government; and/or
  - (iv) Trees that are diseased or dangerous; and
- (b) Re-vegetation of identified degraded areas may be required on consideration of subdivision or development application.
- 5.19.4 Foreshores

At time of subdivision, the Local Government may request that the Western Australian Planning Commission impose condition/s requiring suitable arrangements to be made for the ceding of foreshore reserves or management and/or rehabilitation of foreshores retained in private ownership.

- 5.19.5 Fire Management
  - (a) At time of subdivision, the Local Government may request that the Western Australian Planning Commission impose condition/s requiring the preparation of a fire management plan; and
  - (b) At time of subdivision, the Local Government may request that the Western Australian Planning Commission impose condition/s requiring a contribution toward fire fighting facilities in the district.
- 5.19.6 Vehicular Access
  - (a) At time of subdivision, the Local Government may request that the Western Australian Planning Commission impose condition/s requiring the construction of any roads, battle-axe access legs, or shared access legs required to provide adequate vehicular access to the proposed lots;
  - (b) At time of subdivision, the Local Government may request that the Western Australian Planning Commission impose condition/s requiring a contribution to the upgrading of the local road system.
  - (c) At time of development approval the Local Government may require a crossover to be constructed to the specifications of the Shire and/or Main Roads WA.

### 5.19.7 Fencing

- (a) At time of subdivision, the Local Government may request that the Western Australian Planning Commission impose condition/s requiring the installation of fencing around areas of remnant vegetation and/or re-vegetation. All such fences are to be maintained in good condition thereafter to the satisfaction of the Local Government; and
- (b) Prior to the stocking of any particular lot, all areas of remnant vegetation within or adjoining the lot shall be protected by stock proof fencing to the specification and satisfaction of the Local Government. All such fences are to be maintained in good condition thereafter to the satisfaction of the Local Government.

#### 5.19.8 Advice to Prospective Purchasers At time of subdivision, the Local Government may request that the Western Australian Planning Commission impose condition/s requiring the subdivider to advise prospective purchasers of the special provisions contained herein and any other provisions of the Scheme considered relevant by the Local Government."

Schedule 11 of the Scheme provides the additional requirements and modifications relevant to the 'Rural Residential 1' zone as follows:

- *"1 Subdivision and land use shall be generally in accordance with a Structure Plan adopted by the Local Government and endorsed by the Western Australian Planning Commission.*
- 2 All dwellings shall be sited in accordance with the setback requirements specified in the Scheme for the Rural Residential Zone, except where for specific lots, building envelopes are shown on the Structure Plan. Where building envelopes are shown then all dwellings, associated structures and effluent disposal systems must be located within that envelope.
- 3 For those lots which do not depict a building envelope, all structures including sheds, outbuildings, garages, storage areas and effluent disposal systems shall be sited not more than 22 metres from the closest wall of the dwelling, and must also comply with the setback and/or siting standards in Clause (2) above.
- 4 All buildings constructed on the land shall be sympathetic to existing landscape elements, namely landform, vegetation and amenity, in terms of their design, height, location, materials and cladding colours.
- 5 All stormwater and runoff from buildings and other impervious surfaces shall be disposed of within each lot so as to avoid scouring and erosion.

6 With the objective of maintaining sustainable land use practices, and preventing land degradation through wind and water erosion, the keeping of animals is permitted in accordance with the following or such density as approved by the local government following consultation with the Department of Agriculture and Food, with conditions if appropriate: 5 sheep / 1ha of agistment area 1 horse / 2ha of agistment area 1.6 pony / 2ha of agistment area 1.6 heifer / 2ha of agistment area 5 goats / 1ha of agistment area

- 7 Notwithstanding the above, the Local Government may reduce or vary the limit on stocking or place any other conditions in light of prevailing seasonal conditions to prevent overstocking, erosion, or other practices detrimental to the environment or amenity of the neighbouring properties from those rates described in Clause (6) above.
- 8 No remnant vegetation or tree shall be destroyed or removed except where the landowner obtains the prior consent in writing of the Local Government, or where such vegetation is dead or diseased, or where the clearing is required for the purpose of firebreak, development within a building envelope and access to the envelope, for an outbuilding or fence or for development of a water source.
- 9 The following fencing requirements shall apply:
  - (a) The minimum standard of fencing shall be seven line ringlock with single strand wire on top, with pine posts at six metre separation;
  - (b) The subdivider shall construct perimeter boundary fencing to the minimum standard at each stage of subdivision.
  - (c) The developer shall fence all bridle trails to the minimum standard as the bridle trails are developed at each progressive stage of subdivision.
  - (d) Prior to final approval of subdivision of the land, the watercourse and all remnant vegetation (excluding areas for fire control, driveway access and servicing) shall be protected from livestock by means of

fencing to an appropriate standard as prescribed by the local government.

- (e) All other fencing shall be constructed by individual landowners to the minimum standard, prior to the issue of a Building Licence.
- 10 Prior to the commencement of any development on any new lot, the Local Government will require each lot owner to prepare a tree planting and maintenance program with the intention of screening building structures and rehabilitating and revegetating the land without restricting approved activities/operations.
- 11 Construction of a dam or soak or land use activity that may impede in any way the natural flow along any water course shall be subject to formal planning consent being granted by the local government, following consultation with the Department of Water.
- 12 No dwelling shall be constructed or approved for construction unless an approved method of on-site effluent disposal suitable for long-term usage has been incorporated into the approved plans, and is in a location, to the satisfaction of the local government in consultation with the Health Department of WA.
- 13 At the time of subdivision the preparation of a fire protection plan may need to be established in consultation with and to the satisfaction of the Local Government and FESA.
- 14 The Local Government shall recommend to the Western Australian Planning Commission that as part of any approval to subdivide the land that an Urban Water Management Plan and Watercourse Management Plan shall be prepared and implemented to the satisfaction of the Local Government and the Department of Water by the subdivider at the subdivider's cost.
- 15 Bridle trails depicted on the Structure Plan will be constructed by the subdivider at the time of subdivision to the specification and satisfaction of the Local Government.
- 16 Stables are to be sited no closer than 50 metres from any watercourse or land prone to inundation or waterlogging, and are to be at least 1.2 metres above the highest known groundwater level.
- 17 All lots created shall be connected to a reticulated water supply.
- 18 The creation of lots adjoining the future North West Coastal Highway alignment will not be permitted without a trafficable alternative access being provided to the subject land, and direct access onto the highway alignment will not be permitted."

### POLICY IMPLICATIONS

Lot 172 Dolbys Drive, Waggrakine is located within Precinct No.7 – South West of the Shire of Chapman Valley Local Planning Strategy (2008). Figures 4 and 11 of the Local Planning Strategy identify Lot 172 as being 'Existing Rural Residential'.

The subdivision application can be considered to accord with the following objectives of the Local Planning Strategy:

- "7.1.2 Encourage the rezoning and subdivision of land into Rural Smallholdings and Rural Residential lots in accordance with Figure 4 as a rounding off the greater northern Geraldton area."
- "7.2.3 Ensure that Urban and Rural Residential development are adequately serviced by existing services and infrastructure that includes connection to a potable scheme water supply."

"7.3.3 Ensure that land use and development adjacent to and in proximity to coastal and river areas incorporate appropriate environmental protection based on natural resource management measures."

The consideration of this subdivision should be undertaken with careful regard for the following objectives of the Local Planning Strategy:

- "7.4.1 Enhance the standards of servicing and infrastructure commensurate with urban development standards (i.e. bitumen sealed roads, reticulated water, underground power etc.).
- 7.4.2 Ensure adequate levels of servicing and infrastructure, as determined by Council, exist or will be provided when supporting proposals for a change in land use/development or subdivision, to avoid burden (financial or otherwise) on the Council's resources."

Dolbys Drive is currently an unsealed road and the Shire has previously required landowners proposing to create lots fronting this road to make contribution to its future sealing. It would be consistent and appropriate with this previous practice, and with Section 7.4.1, to require contribution from the applicant towards the sealing of Dolbys Drive.

The existing gravel driveway and concrete culvert over Dolby Creek that is utilised jointly by the landowners of Lots 171 & 172 to access the northern portion of their lots is under their shared ownership and its maintenance is the responsibility of these landowners. In the event that the ROW is created then the Shire would assume ownership of the western half of the alignment and responsibility for its ongoing maintenance (and precedent would be established at such time as the neighbouring landowner subdivided Lot 171 for the Shire to accept ownership of the eastern half also).

Due to the previous structure planning and subdivision undertaken in this area the northern portion of Lot 172 does not have the ability to access the wider road network via an alternative means to Dolbys Drive. The ROW (rather than road reserve) option is suggested as it would enable the Shire to clarify that this alignment would not be maintained to the higher standard normally associated with a road reserve. It is recommended that notifications be placed upon the title of the proposed northern lot advising landowners of this lesser standard. The Shire would also have the ability to require future subdividers of the area of land north of Dolby Creek (on both Lots 171 & 172) to make contribution towards, or upgrade themselves, the access leg and crossing as condition of any future subdivision approval.

An alternative to the ROW would be for Council to instead require that a battleaxe access leg be created servicing the northern lot, this would maintain the current arrangement whereby the private landowners are responsible for the maintenance of the access leg and crossing. The battleaxe access leg could still be created in the dimensions of the proposed ROW upon the subdivision application plan so that, when the land area north of Dolby Creek upon Lots 171 & 172 is further subdivided, consideration can be given at that time to the requirement for subdivider contribution to the upgrade of the access and crossing as part of the creation of this access as either a ROW or road reserve. It is noted that in the event the landowners of Lots 171, 172, 173 & 174 were to work collectively there is the opportunity to maximise their lot yields and achieve an improved access outcome with a crossing point further downstream removing the need to create current crossing more formally.



Figure 8 – Dolby Creek crossing point looking east

Figure 9 – Dolby Creek crossing point looking south



The Local Planning Strategy addresses subdivision within Precinct No.7 - South West as follows:

"Council may support the subdivision/amalgamation of land within this Precinct, having due regard to the objectives of the Precinct, in the following circumstances:

e) For urban and rural residential purposes in accordance with the Greater Geraldton Structure Plan 1999 development subject to structure planning, a potable reticulated scheme water supply, detailed land capability/suitability assessment and appropriate rezoning."



Figure 10 – Proposed ROW alignment looking south towards Dolbys Drive

### FINANCIAL IMPLICATIONS

The Shire will receive additional rate revenue as a result of the subdivision creating an additional lot, however, it will also receive a demand for additional services.

Dolbys Drive is currently formed to a gravel standard and it is appropriate that the subdivider be responsible for contributing towards the upgrading of the road to a sealed standard given that the release of an additional lot fronting the road will lead to additional traffic generated upon it. The Shire has previously required subdividers along Dolbys Drive to make a contribution of \$2,500 per additional lot towards the sealing of the road, and these contributions are held in trust as follows:

Trust No.4	Lot 170	\$10,000 (\$5,000 received 1/8/11 & \$5,000 received 13/10/11)
Trust No.254	Lot 167	\$12,500 (received 3/10/13)

Dolbys Drive was included upon the 14 March 2014 Councillor Road Inspection and the potential sealing of Dolbys Drive is an item that will be listed for Councillor consideration in the preliminary draft 2014/2015 budget.

### Long Term Financial Plan:

Section 3.2 of the Shire of Chapman Valley Long Term Financial Plan (2013) notes that the Shire's population is projected to increase by 680 over the next 15 years following annual growth of 5.7% per annum between 2006 and 2011. This growing population, particularly in the Shire's coastal and rural-residential areas will place increasing demands on Council for services.

The Long Term Financial Plan further notes that a key issue for the Shire is its ability to grow the revenue base so that sufficient operational revenue is collected to fund all operating expenses, but that Council must ensure it manages community aspirations within a confined fiscal envelope.

The Long Term Financial Plan identifies that the Shire's biggest asset is its road network, and it is recommended that any approval of this subdivision application be carefully considered and conditioned against transferring liability and cost for an access leg and river crossing with limited wider use to the community from private to public ownership.

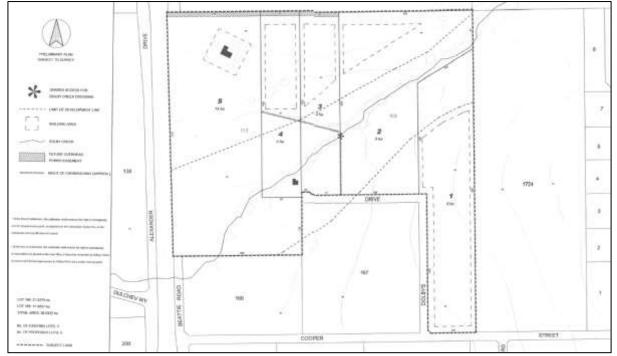
### STRATEGIC IMPLICATIONS

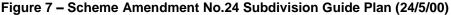
The Geraldton Region Plan (1999) seeks to provide a framework for the future management, protection and coordination of regional planning in the region. The Region Plan incorporates a structure plan for the Greater Geraldton area which identifies the subject land as 'Potential Rural Residential'. The 2011 update to the Greater Geraldton Structure Plan identifies Lot 172 and the surrounding area as 'Rural Living'. Section 9.5 of the Region Plan notes that:

"Rural-residential areas, immediately to the east of the residential development areas in a band two to three kilometres wide, include...the Cooper Street Precinct and White Peak in the Shire of Chapman Valley. The larger lot sizes provide the opportunity for rural and recreational uses, such as horse riding and hobby farming, not accommodated in conventional residential subdivisions. The ruralresidential areas relate to natural features, including the rivers and the Moresby Range.

The areas of Woorree, Moresby, Eastlyn, and the Cooper Street Precinct are well serviced by infrastructure and in reasonable proximity to community facilities. The development of these areas for small rural lot subdivision is unlikely to use land that would otherwise be suitable for standard residential purposes, given the availability and location of residential land elsewhere."

Amendment No.24 to Scheme No.1 was given Ministerial approval on 24 May 2000 and rezoned the lots on the northern side of Dolbys Drive from 'General Farming' to 'Special Rural' leading to the current subdivision pattern for Lots 171-174 (with Lot 170 having been further subdivided since). The Scheme Amendment No.24 documentation contained a Subdivision Guide Plan that illustrated Lot 172 in its current size. In the event that Council is supportive of this subdivision application it will need to advise the WAPC of its support of this modification to the Subdivision Guide Plan.





### • Strategic Community Plan:

The Shire of Chapman Valley Strategic Community Plan 2013-2023 adopted by Council at its 19 June 2013 meeting lists 'making the right land available to increase housing' as a Community Strategy to achieve the outcome of 'more people and families move into the Shire' and 'explore opportunities to utilise key areas in the Shire by showcasing their natural and environmental characteristics' as an Environmental Strategy.

### VOTING REQUIREMENTS

Simple majority

In the event that Council is not satisfied with the proposed creation of a ROW to address the access leg and river crossing point, and would prefer this be created within a privately owned battleaxe access leg, then the following alternative wording might be considered suitable:

"That Council advise the Western Australian Planning Commission that it adopts Plan No.14112-LSP as the Structure Plan for Lot 172 Dolbys Drive, Waggrakine and supports the proposed subdivision as shown upon Plan No.14112-01 (WAPC date stamped 17/4/14) subject to the following modifications, conditions and advice notes:

### Modifications:

(i) The proposed right of way being shown as a privately owned battleaxe access leg for Lot B on the deposited plan of survey at a minimum width of 8 metres.

### Conditions:

- 1 Arrangements being made for the upgrading of Dolbys Drive at the subdivider's cost to the requirements of the Local Government.
- 2 The proposed foreshore reserve shown on the approved plan of subdivision being shown on the deposited plan of survey as a Reserve for Recreation and vested in the Crown under Section 152 of the Planning and Development Act 2005, such land to be ceded free of cost and without any payment of compensation by the Crown, and the reserve being free of any building (including fencing) projections associated with existing site development to the requirements of the Local Government.
- 3 Easement in accordance with Sections 195 and 196 of the Land Administration Act 1997 for the benefit of the Local Government, the Department of Fire and Emergency Services and the public at large are to be placed on the Certificate of Title of proposed Lot B, specifying access rights over the battleaxe access leg. Notice of this easement is to be included on the Deposited Plan. The easement is to state as follows:

"The easement is to provide access between Dolbys Drive and the foreshore reserve."

- 4 A walking trail/strategic fire break to be constructed on both banks of the Dolby Creek within the foreshore reserve at the subdivider's cost to the requirements of the Local Government.
- 5 Notification, pursuant to section 70A of the Transfer of Land Act 1893 shall be placed on the Certificate of Title of proposed Lot B advising of the existence of a hazard or other factor. Notice of this notification is to be included on the diagram or plan of survey (deposited plan). The notification is to state as follows:

"This lot has connection to Dolbys Drive via a battleaxe access leg and this access is subject to occasional inundation denying access."

6 Notification, pursuant to section 70A of the Transfer of Land Act 1893 shall be placed on the Certificate of Title of proposed Lot A advising of the existence of a hazard or other factor. Notice of this notification is to be included on the diagram or plan of survey (deposited plan). The notification is to state as follows:

"The floor levels of all proposed buildings upon the lot are to be constructed not less than the floor level recommended by the Department of Water and sand pad batters are to be protected from erosion."

7 Notification, pursuant to section 70A of the Transfer of Land Act 1893 shall be placed on the Certificate of Title of proposed Lots A & B advising of the existence of a hazard or other factor. Notice of this notification is to be included on the diagram or plan of survey (deposited plan). The notification is to state as follows:

"Reticulated sewerage connection is not available to the lots, and a suitable on-site effluent disposal system complying with the specifications of the Health Department designed for long term use will be required to service any new development on each lot."

"The lots are subject to the provisions of the Local Planning Scheme (Rural Residential 1 zone) which relate to the use and management of the land."

- 8 Uniform fencing to be constructed along the boundaries of all proposed lots abutting the foreshore reserve and right of way at the subdivider's cost to the requirements of the Local Government.
- 9 Suitable arrangements being made with the Water Corporation so that provision of a reticulated scheme water supply service will be available to all lots shown on the approved plan of subdivision.
- 10 Suitable arrangements being made with Western Power for the provision of an electricity supply service to all lots shown on the approved plan of subdivision.

Advice Notes:

- a) In regards to condition 1 the Local Government advises that it will accept a financial contribution by the subdivider towards the upgrading of Dolbys Drive by the Local Government in lieu of physical upgrading works being undertaken by the subdivider.
- b) In regards to condition 4 the Local Government advises that the walking trail/strategic fire break shall be installed to a 3m wide gravel standard and the alignment on both banks shall be immediately adjacent to the foreshore reserve fencing. The Local Government further advises that it will accept a financial contribution by the subdivider towards the construction of a gravel walk trail/strategic fire break by the Local Government in lieu of physical upgrading works being undertaken by the subdivider.
- c) In regards to condition 8 the Local Government advises that fencing shall be installed to a minimum standard of pine post and 7 line ring lock fencing to the requirements of the Local Government."

### **COUNCIL RESOLUTION / STAFF RECOMMENDATION**

### MOVED: CR WARR SECONDED: CR HUMPHREY

That Council advise the Western Australian Planning Commission that it adopts Plan No.14112-LSP as the Structure Plan for Lot 172 Dolbys Drive, Waggrakine and supports the proposed subdivision as shown upon Plan No.14112-01 (WAPC date stamped 17/4/14) subject to the following conditions and advice notes:

Conditions:

- 1 Arrangements being made for the upgrading of Dolbys Drive at the subdivider's cost to the requirements of the Local Government.
- 2 The proposed foreshore reserve shown on the approved plan of subdivision being shown on the deposited plan of survey as a Reserve for Recreation and vested in the Crown under Section 152 of the *Planning and Development Act 2005*, such land to be ceded free of cost and without any payment of compensation by the Crown, and the reserve being free of any building (including fencing) projections associated with existing site development to the requirements of the Local Government.
- 3 The right of way shown on the approved plan of subdivision being shown on the deposited plan of survey at a minimum width of 8 metres, free of any building (including fencing) projections associated with existing site development to the requirements of Local Government.
- 4 The right of way being constructed and drained at the subdivider's cost to the requirements of the Local Government.
- 5 A walking trail/strategic fire break to be constructed on both banks of the Dolby Creek within the foreshore reserve at the subdivider's cost to the requirements of the Local Government.

6 Notification, pursuant to section 70A of the *Transfer of Land Act 1893* shall be placed on the Certificate of Title of proposed Lot B advising of the existence of a hazard or other factor. Notice of this notification is to be included on the diagram or plan of survey (deposited plan). The notification is to state as follows:

"This lot has connection to Dolbys Drive via a right of way and this access is subject to occasional inundation denying access. The right of way access will be maintained to a lesser standard than the wider road network by the Local Government and upgrades to the right of way access to provide an improved standard may require financial contribution from affected landowners."

7 Notification, pursuant to section 70A of the *Transfer of Land Act 1893* shall be placed on the Certificate of Title of proposed Lot A advising of the existence of a hazard or other factor. Notice of this notification is to be included on the diagram or plan of survey (deposited plan). The notification is to state as follows:

"The floor levels of all proposed buildings upon the lot are to be constructed not less than the floor level recommended by the Department of Water and sand pad batters are to be protected from erosion."

8 Notification, pursuant to section 70A of the *Transfer of Land Act 1893* shall be placed on the Certificate of Title of proposed Lots A & B advising of the existence of a hazard or other factor. Notice of this notification is to be included on the diagram or plan of survey (deposited plan). The notification is to state as follows:

"Reticulated sewerage connection is not available to the lots, and a suitable on-site effluent disposal system complying with the specifications of the Health Department designed for long term use will be required to service any new development on each lot."

"The lots are subject to the provisions of the Local Planning Scheme (Rural Residential 1 zone) which relate to the use and management of the land."

- 9 Uniform fencing to be constructed along the boundaries of all proposed lots abutting the foreshore reserve and right of way at the subdivider's cost to the requirements of the Local Government.
- 10 Suitable arrangements being made with the Water Corporation so that provision of a reticulated scheme water supply service will be available to all lots shown on the approved plan of subdivision.
- 11 Suitable arrangements being made with Western Power for the provision of an electricity supply service to all lots shown on the approved plan of subdivision.

Advice Notes:

- a) In regards to condition 1 the Local Government advises that it will accept a financial contribution by the subdivider towards the upgrading of Dolbys Drive by the Local Government in lieu of physical upgrading works being undertaken by the subdivider.
- b) In regards to condition 5 the Local Government advises that the walking trail/strategic fire break shall be installed to a 3m wide gravel standard and the alignment on both banks shall be immediately adjacent to the foreshore reserve fencing. The Local Government further advises that it will accept a financial contribution by the subdivider towards the construction of a gravel walk trail/strategic fire break by the Local Government in lieu of physical upgrading works being undertaken by the subdivider.
- c) In regards to condition 9 the Local Government advises that fencing shall be installed to a minimum standard of pine post and 7 line ring lock fencing to the requirements of the Local Government.

### MOTION WITHDRAWN

### ALTERNATE MOTION / STAFF RECOMMENDATION

### MOVED: CR WARR SECONDED: CR HUMPHREY

That Council advise the Western Australian Planning Commission that it adopts Plan No.14112-LSP as the Structure Plan for Lot 172 Dolbys Drive, Waggrakine and supports the proposed subdivision as shown upon Plan No.14112-01 (WAPC date stamped 17/4/14) subject to the following modifications, conditions and advice notes:

Modifications:

(i) The proposed right of way being shown as a privately owned battleaxe access leg for Lot B on the deposited plan of survey at a minimum width of 8 metres.

### Conditions:

- 1 Arrangements being made for the upgrading of Dolbys Drive at the subdivider's cost to the requirements of the Local Government.
- 2 The proposed foreshore reserve shown on the approved plan of subdivision being shown on the deposited plan of survey as a Reserve for Recreation and vested in the Crown under Section 152 of the Planning and Development Act 2005, such land to be ceded free of cost and without any payment of compensation by the Crown, and the reserve being free of any building (including fencing) projections associated with existing site development to the requirements of the Local Government.
- 3 Easement in accordance with Sections 195 and 196 of the Land Administration Act 1997 for the benefit of the Local Government, the Department of Fire and Emergency Services and the public at large are to be placed on the Certificate of Title of proposed Lot B, specifying access rights over the battleaxe access leg. Notice of this easement is to be included on the Deposited Plan. The easement is to state as follows:

"The easement is to provide access between Dolbys Drive and the foreshore reserve."

- 4 A walking trail/strategic fire break to be constructed on both banks of the Dolby Creek within the foreshore reserve at the subdivider's cost to the requirements of the Local Government.
- 5 Notification, pursuant to section 70A of the Transfer of Land Act 1893 shall be placed on the Certificate of Title of proposed Lot B advising of the existence of a hazard or other factor. Notice of this notification is to be included on the diagram or plan of survey (deposited plan). The notification is to state as follows:

"This lot has connection to Dolbys Drive via a battleaxe access leg and this access is subject to occasional inundation denying access."

6 Notification, pursuant to section 70A of the Transfer of Land Act 1893 shall be placed on the Certificate of Title of proposed Lot A advising of the existence of a hazard or other factor. Notice of this notification is to be included on the diagram or plan of survey (deposited plan). The notification is to state as follows:

"The floor levels of all proposed buildings upon the lot are to be constructed not less than the floor level recommended by the Department of Water and sand pad batters are to be protected from erosion."

7 Notification, pursuant to section 70A of the Transfer of Land Act 1893 shall be placed on the Certificate of Title of proposed Lots A & B advising of the existence of a hazard or other factor. Notice of this notification is to be included on the diagram or plan of survey (deposited plan). The notification is to state as follows:

"Reticulated sewerage connection is not available to the lots, and a suitable on-site effluent disposal system complying with the specifications of the Health Department designed for long term use will be required to service any new development on each lot."

"The lots are subject to the provisions of the Local Planning Scheme (Rural Residential 1 zone) which relate to the use and management of the land."

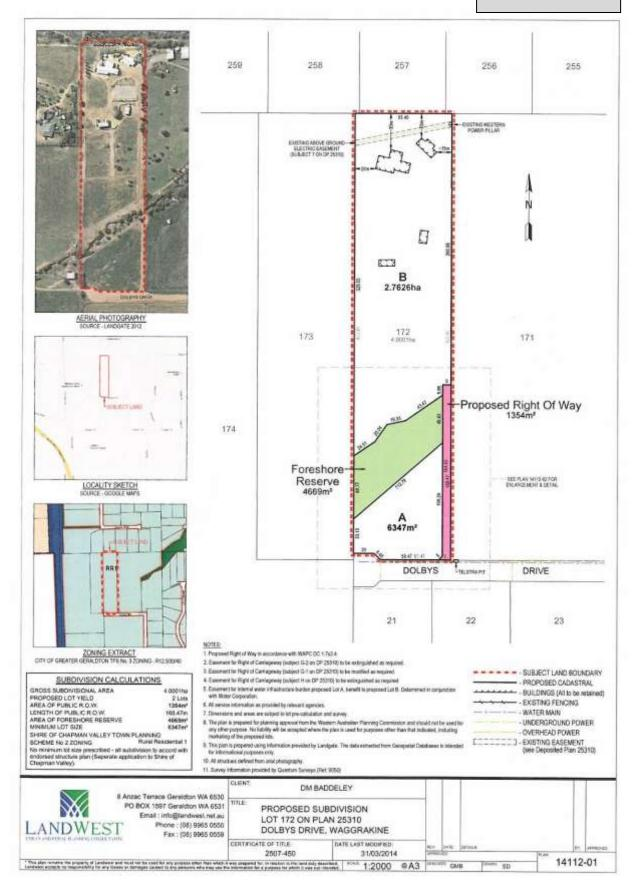
- 8 Uniform fencing to be constructed along the boundaries of all proposed lots abutting the foreshore reserve and right of way at the subdivider's cost to the requirements of the Local Government.
- 9 Suitable arrangements being made with the Water Corporation so that provision of a reticulated scheme water supply service will be available to all lots shown on the approved plan of subdivision.
- 10 Suitable arrangements being made with Western Power for the provision of an electricity supply service to all lots shown on the approved plan of subdivision.

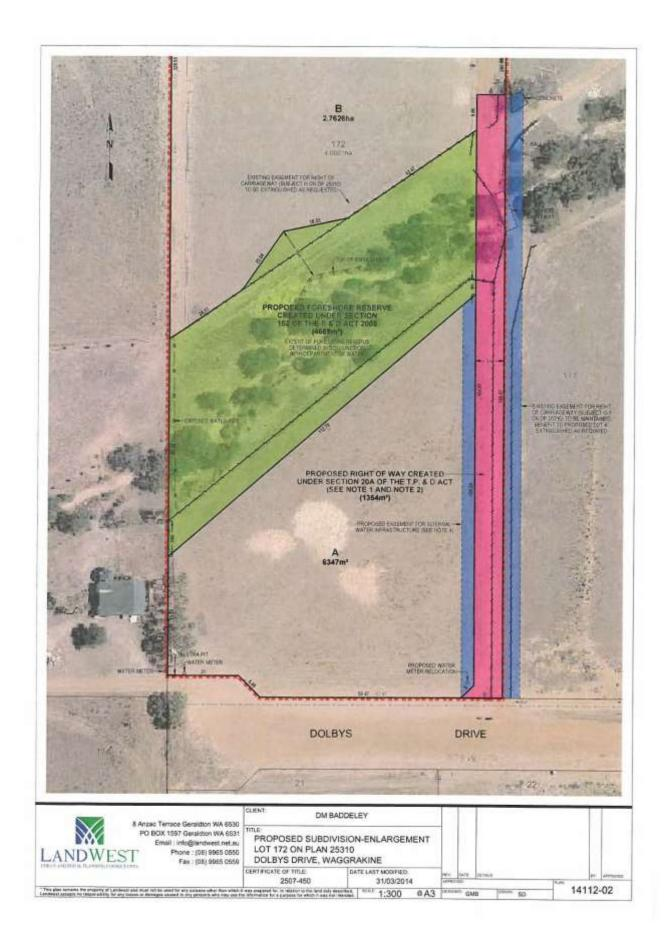
Advice Notes:

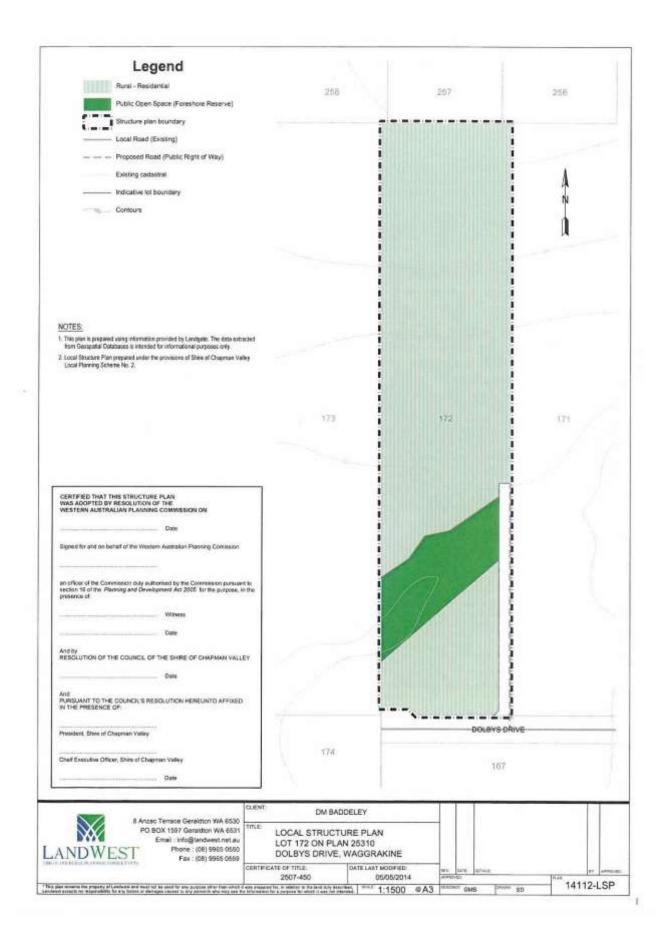
- a) In regards to condition 1 the Local Government advises that it will accept a financial contribution by the subdivider towards the upgrading of Dolbys Drive by the Local Government in lieu of physical upgrading works being undertaken by the subdivider.
- b) In regards to condition 4 the Local Government advises that the walking trail/strategic fire break shall be installed to a 3m wide gravel standard and the alignment on both banks shall be immediately adjacent to the foreshore reserve fencing. The Local Government further advises that it will accept a financial contribution by the subdivider towards the construction of a gravel walk trail/strategic fire break by the Local Government in lieu of physical upgrading works being undertaken by the subdivider.
- c) In regards to condition 8 the Local Government advises that fencing shall be installed to a minimum standard of pine post and 7 line ring lock fencing to the requirements of the Local Government.

Voting 7/0 CARRIED Minute Reference 05/14-2

### Attachment 1







AGENDA ITEM:	9.1.2
	DRAFT STATE PLANNING POLICY 3.7 – PLANNING FOR
	BUSHFIRE RISK MANAGEMENT; & DRAFT PLANNING FOR
SUBJECT:	BUSHFIRE RISK MANAGEMENT GUIDELINES
PROPONENT:	WESTERN AUSTRALIAN PLANNING COMMISSION
SITE:	N/A
FILE REFERENCE:	204.02.05 & 601.00
PREVIOUS REFERENCE:	N/A
DATE:	13 MAY 2014
AUTHOR:	MR SIMON LANCASTER

### DISCLOSURE OF INTEREST

Nil

### BACKGROUND

The Western Australian Planning Commission ('WAPC') have released the following draft documents for public comment:

- State Planning Policy 3.7 Planning for Bushfire Risk Management; &
- Planning for Bushfire Risk Management Guidelines.

A copy of the draft documents have been provide separately to Councillors.

### COMMENT

The WAPC have prepared draft State Planning Policy 3.7 - Planning for Bushfire Risk Management ('SPP 3.7') with public comment invited until 4 July 2014. The review has been driven by the Keelty report 'A Shared Responsibility: The Report of the Perth Hills Bushfire February 2011 Review' and SPP 3.7 seeks to reduce the risk of bushfire to people, property and infrastructure by encouraging a conservative approach to planning decisions in bushfire-prone areas. SPP 3.7 has 4 objectives:

- Facilitate the avoidance of placing people, property and infrastructure in areas of extreme bushfire risk;
- Reduce vulnerability to bushfire through the identification and assessment of bushfire hazards and risk in decisions at all stages of the planning process, including strategic planning, regional and local planning schemes, and structure planning through to subdivision and development;
- Ensure that subdivision, development and land use proposals take into account bushfire protection requirements and include specified fire protection measures, especially over land that has or will have a moderate or extreme bushfire hazard level, and/or land where construction standards of Bushfire Attack Level-12.5 and above apply; &
- Achieve a responsible and balanced approach between bushfire risk management and management measures, and landscape amenity and biodiversity conservation objectives.

The WAPC's 2010 Planning for Bushfire Risk Management Guidelines ('Bushfire Guidelines') have also been reviewed and the draft edition is open for public comment until 1 August 2014. The Bushfire Guidelines seek to supplement the objectives and policy measures established in SPP 3.7, to assist in their interpretation, and provide advice on how bushfire risk should be addressed when designing or assessing a proposal within a bushfire-prone area.

The WAPC are conducting public information sessions on the bushfire policy framework. The sessions will consist of a 45 minute overview of the documents, and information on wider government bushfire reforms followed by an opportunity for questions and discussion. Should Councillors wish to attend any of the sessions they are listed below:

(Local Government) Date: Friday 23 May 2014 (Local Government WALGA members) Time: 10:00am – 12:30pm Location: WALGA, ONE70, Level 1, 170 Railway Parade, West Leederville RSVP: jtaylor@walga.asn.au

(Local Government) Date: Monday 16 June Time: 9:30am to 11:00am Location: Department of Planning, 140 William Street, Perth RSVP: <u>itaylor@walga.asn.au</u>

(General Public) Date: Monday 9 June 2014 Time: 1:00pm to 2:30pm Location: Department of Planning, 140 William Street, Perth RSVP: <u>bushfire@planning.wa.gov.au</u>

(General Public) Date: Monday 16 June 2014 Time: 1:00pm to 2:30pm Location: Department of Planning, 140 William Street, Perth RSVP: bushfire@planning.wa.gov.au

RSVPs are required indicating your name, company name or interest, and preferred session date and time. Additional sessions may be added subject to demand.

### Draft State Planning Policy 3.7 – Planning For Bushfire Risk Management

The location of bushfire-prone areas may be identified in one of the following ways:

- When identified on a local government bushfire map, prepared in accordance with the Bushfire Hazard assessment methodology set out in the Planning for Bushfire Risk Management Guidelines, approved by a resolution of Council, and designated by the Fire and Emergency Services Commissioner; or
- When identified on the State Bushfire-Prone Area Map prepared and designated by the Fire and Emergency Services Commissioner; or
- In the absence of either local or state government maps, any land within 100m of an area of bushfire-prone vegetation equal to or greater than 1ha.

Identification of an area as being bushfire-prone is not in itself an indication of bushfire risk, rather, it will initiate the need for a landowner to assess the level of risk through either a Bushfire Hazard assessment and/or Bushfire Attack Level assessment.

Bushfire protection measures are best addressed in high-level planning documents to provide a holistic, long-term response to the risk of bushfire. Sub-regional Structure Plans and Local Planning Strategies are overarching planning documents which set the vision and direction for a particular area and provide the greatest opportunity to ensure the appropriate siting of future development with consideration of bushfire risk. Local Planning Schemes and amendments provide the statutory basis for implementing the direction contained in planning strategies through establishing zoning and development provisions, as well as providing for Structure Plans and Special Control Areas.

If land within a bushfire-prone area is rezoned to accommodate development or land-use intensification, this has the effect of determining that development in this location is acceptable. It is therefore critical that bushfire risk is formally assessed as part of any amendment to rezone land, including the impact of any proposed bushfire management mechanisms. The WAPC will take a risk-minimisation approach in relation to any Local Planning Scheme or amendment which proposes to facilitate intensified settlement or development within an identified bushfire-prone area.

SPP 3.7 introduces a presumption against approving further development or intensification of land uses where there is a lack of sufficient certainty that potentially significant adverse impacts can be reduced or managed. Responsibility will lie with the proponent to demonstrate that bushfire risks have been sufficiently identified and, if necessary, reduced and/or managed. In

the absence of such identification and management to the satisfaction of the responsible authority, decision-makers should refuse the planning application.

The advice of the relevant authority responsible for emergency services is to be sought and considered in the preparation of all sub-regional structure plans and Local Planning Strategies and regional and Local Planning Schemes and amendments incorporating bushfire-prone areas,

The decision-maker may impose conditions on subdivision or development applications to address bushfire protection issues in accordance with this policy, including notifications on title alerting to the potential bushfire risk, and developer contributions for on-going bushfire protection in accordance with SPP 3.6 Development Contributions for Infrastructure (2009).

### Bushfire Hazard

Bushfire Hazard is defined by SPP 3.7 as the potential or existing flammability of vegetation that, in association with topography and slope, when ignited may cause harm to people or damage property or infrastructure. Development shall be avoided in extreme bushfire hazard areas, unless considered unavoidable in accordance with the applicable policy measures.

### **Bushfire Hazard assessment**

A Bushfire Hazard assessment provides a measure of the likely intensity of a bushfire, whether from within or from outside the subject area, and the likely level of bushfire attack on a subdivision and related development by categorising and mapping land as having a low, moderate or extreme bushfire hazard level.

Bushfire Hazard Level	Characteristics	Bushfire Protection Criteria Required
Low	Areas devoid of standing native vegetation (less than 0.25ha cumulative area); Areas which, due to climatic or vegetation (e.g. rainforest) conditions, do not experience bushfires; Inner urban or suburban areas with maintained gardens and very limited native standing vegetation (less than 0.25ha cumulative area); Pasture or cropping areas with very limited native standing vegetation that is a shrubland, woodland or forest; Generally areas with slopes of less than 10°	Development does not require the application of bushfire planning measures as stipulated in SPP 3.7 and these guidelines; however, it is recommended that the policy measures should remain a consideration of any planning assessment, and that ember protection features be incorporated into building design.
Moderate	Areas containing pasture or cropping areas with slopes in excess of 10°; Open woodlands; Open shrublands; Low shrubs with slopes of less than 10° or flat land; Suburban areas with some native tree cover	All bushfire protection criteria apply, including: Element 1: Location Element 2: Siting and design of development Element 3: Vehicular access Element 4: Water
Extreme	Forests; Woodlands; Tall shrubs; Any area not otherwise categorised as low or moderate	Development will not be supported in these areas unless the hazard level can be permanently reduced to moderate or low and the requirements of the bushfire protection criteria are satisfactorily addressed.

It would be fair to state that in most instances of 'Rural Residential' zoned land within the Shire (this being portions of the White Peak and Waggrakine localities) that, despite the high winds experienced in this region, the significantly lesser fuel load to that of the South-West of the State and the Perth Hills, and the availability of reticulated scheme water hydrants, would not meet

the criteria for extreme bushfire hazard risk, and would more likely be classified as low or moderate.

The Office of Bushfire Risk Management is responsible for preparing and administering the State Bushfire-Prone Area Map. The map is being prepared in stages, with the first stage expected to be available in late 2014, and once complete, will identify all land across the State as being either within, or outside of, a bushfire-prone area.

SPP 32.7 proposes that Bushfire Hazard level assessments should be included as part of the preparation of:

- regional planning schemes and amendments;
- sub-regional structure plans;
- Local Planning Strategies;
- Local Planning Schemes and amendments;
- Structure Plans (district, local and activity centre scales);
- subdivisions; &
- development applications.

Bushfire hazard level assessments must be undertaken by a fire consultant on behalf of a proponent (if the proponent is not the local government) and may form part of a Bushfire Management Plan.

### Bushfire Attack Level assessment

Bushfire Attack Level assessment is defined by SPP 3.7 as a method of determining a site's Bushfire Attack Level, as set out in *Australian Standard 3959: Construction of buildings in bushfire-prone areas,* as referenced in the Building Code of Australia, which follows after a Bushfire Hazard level assessment.

A property's bushfire-prone classification may be reconsidered through the provision of a Bushfire Attack Level assessment by the proponent. If this assessments results in a property having either a Bushfire Hazard level assessment of low, or achieve a BAL-Low classification across the entire portion of land, then development does not require application of the bushfire planning measures as stipulated in SPP 3.7 and the Bushfire Guidelines.

A Bushfire Attack Level assessment classifies land into six categories based on a combination of vegetation type (fuel type, load and structure), effective slope of the land, and the proposed building's distance from predominant vegetation. The Bushfire Attack Level descriptions and assessment methodology are located in AS3959 as follows:

Bushfire Attack Level	Description	
BAL-LOW	There is insufficient risk to warrant any specific construction requirements but there is still some risk.	
BAL-12.5	There is a risk of ember attack.	
BAL-19	There is a risk of ember attack and burning debris ignited by wind- borne embers and a likelihood of exposure to radiant heat.	
BAL-29	There is an increased risk of ember attack and burning debris ignited by wind-borne embers and a likelihood of exposure to an increased level of radiant heat.	
BAL-40	There is much increased risk of ember attack and burning debris ignited by wind-borne embers, a likelihood of exposure to a high level of radiant heat and some likelihood of direct exposure to flames from the fire front. Not supported by planning.	
BAL-Flame Zone	There is an extremely high risk of ember attack and burning debris ignited by wind-borne embers, and a likelihood of exposure to an extreme level of radiant heat and direct exposure to flames from the fire front. Not supported by planning.	

### Bushfire Management Plan

A Bushfire Management Plan is defined by SPP 3.7 as being a document that sets out medium to long-term mitigation strategies for managing bushfire hazards and risk which is ongoing for the life of the development. Bushfire Management Plans are generally prepared by fire consultants on behalf of proponents with the assistance of the Department for Fire & Emergency Services where required. They may be used to support rezoning requests, structure plans, and subdivision and development applications and should be prepared in accordance with the model Bushfire Management Plan provided in the Planning for Bushfire Risk Management Guidelines.

Any planning proposal or development application to which SPP 3.7 applies are required to be accompanied by a Bushfire Management Plan prepared by a fire consultant that:

- includes the results of the bushfire hazard assessment determining the applicable hazard level(s) of low, moderate or extreme across the subject site;
- for development proposals, includes a Bushfire Attack Level assessment, to determine the indicative applicable level;
- identifies any bushfire hazard issues arising from the applicable assessment(s); and
- demonstrates that all bushfire protection criteria requirements can be achieved to the satisfaction of the decision-maker.

Proposals for vulnerable or high-risk land uses in moderate bushfire hazard level areas shall not be supported unless they are accompanied by a Bushfire Management Plan, prepared by a fire consultant, that demonstrates compliance with the bushfire protection criteria, and which includes an emergency evacuation plan for proposed occupants and/or risk management for any flammable on-site hazards, to the satisfaction of the decision-maker.

Bushfire Management Plans set out medium to long-term management strategies for fire hazards and risks within a bushfire-prone area, and typically include the results of a bushfire hazard level assessment and/or BAL assessment (where applicable) to identify the extent of bushfire risk for a particular area. Bushfire Management Plans may impose bushfire safety requirements not covered by the *Bush Fires Act 1954*, such as hazard separation zones, strategic access firebreaks on public and private property, firefighting water supply (including standpipes and tanks), firefighting access reservations and easements, and ongoing maintenance responsibilities.

Bushfire Management Plans are not statutory documents but their preparation may be a statutory requirement if prescribed through a statutory planning instrument. They provide technical information to inform planning assessment and are required in the following circumstances:

- as part of a rezoning, where bushfire provisions require it;
- as a requirement of a bushfire Special Control Area;
- during the preparation of a Structure Plan in a bushfire-prone area;
- as a requirement of a Structure Plan;
- as a condition of approval to subdivide land in a bushfire-prone area; and
- as part of, or as a condition of, an application for planning approval in areas identified as being bushfire-prone, or in areas with a moderate or extreme bushfire hazard level, including vulnerable and high-risk land uses.

Local governments are responsible for ensuring ongoing compliance with Bushfire Management Plan through the issuing of fire protection notices under Section 33 of the *Bush Fires Act 1954*. If a landowner fails to implement the requirements of the Bushfire Management Plan applicable to their property they may be subject to fines imposed under that Act. Local governments are already required to keep a register or record of sites which have endorsed Bushfire Management Plans to identify servicing and infrastructure gaps and help inform district-level Bushfire Risk Management Plans.

### Draft Planning For Bushfire Risk Management Guidelines (2014)

Section 5.2 of the draft Bushfire Guidelines states that:

*"Local governments have the following responsibilities in relation to the implementation of SPP 3.7:* 

- ensuring local planning instruments, including strategies, schemes and scheme amendments and structure plans, incorporate the State bushfireprone area maps and establish requirements that address bushfire risk;
- administering development controls in accordance with the local planning scheme, with due regard to SPP 3.7 and other policies and publications outlined in these Guidelines;
- seeking WAPC and DFES endorsement of bushfire local planning policies;
- ensuring related documents such as biodiversity strategies address and respond to the bushfire provisions of the local planning documents;
- reviewing BMPs lodged to support planning proposals and development applications for consistency with the objectives and measures of SPP 3.7 and these guidelines;
- preparing bushfire hazard assessments and/ or BAL assessments where land subject of a planning proposal is vested in the control of local government;
- referring proposals that do not comply with the acceptable solutions to DFES;
- referring proposals that have significant environmental implications to DER and proposals abutting DPaW-managed land to DPaW; and
- ensuring ongoing compliance with BMPs on private lands and leaseholds, through the annual issuing of fire protection notices under section 33 of the Bush Fires Act 1954."

### STATUTORY ENVIRONMENT

New legislative amendments to the *Fire and Emergency Services Act 1998* and new bushfire regulations prepared under the *Planning and Development Act 2005* will have the effect of identifying and designating bushfire-prone areas across Western Australia, and establishing planning requirements that will apply for such areas. These reforms are expected to be in place in 2015. As part of wider government reforms, a new State Bushfire-Prone Area Map will be given statutory effect through an amendment to the *Fire and Emergency Services Act 1998*.

The State Bushfire-Prone Area Map is to be prepared by the Office of Bushfire Risk Management and designated by the Fire and Emergency Services Commissioner as part of the revised bushfire planning policy framework. The maps will identify whether a site is considered a bushfire-prone area based on existing vegetation data which has been verified through a combination of local stakeholder advice, aerial photography and site visits. In the interim period where mapping of bushfire-prone areas is not available and a proponent is not clear whether their property is outside a bushfire-prone area, the planning application should include an aerial map of the property covering 100m from the property boundary, to allow the decision-maker to make an informed judgement.

New bushfire regulations are proposed to be made under Section 256 of the *Planning and Development Act 2005* to create deemed provisions (section 257B) that would establish uniform planning requirements to:

- establish a designation power in Local Planning Schemes for the purpose of implementing *Australian Standard 3959: Construction of buildings in bushfire-prone areas* which forms part of the Building Code of Australia;
- provide a reference to the State Bushfire-Prone Area Map for the purpose of identifying areas that require further assessment of the bushfire risk in the planning process and enabling the enforcement of bushfire construction standard AS3959 at the building permit stage;
- define "bushfire-prone area" to include land within 100m of an area of bushfire-prone vegetation equal to or greater than one hectare. This would enable the identification of bushfire-prone areas if either a state map or local government-prepared map is not yet available for the area;
- modify existing planning exemptions in bushfire-prone areas. The majority of Local Planning Schemes across the State exempt single houses and ancillary uses from requiring planning approval. The proposed bushfire regulations would require that proposals for habitable development on land in a bushfire-prone area are required to lodge a planning application where a Bushfire Attack Level of 40 or Flame Zone applies (i.e. the site is considered at extreme risk should a bushfire occur). This requirement will exist irrespective of existing exemptions in the Local Planning Scheme. This would

enable a planning assessment against the objectives and policy measures of SPP 3.7 and the revised guidelines to establish management measures (such as water, access, siting and design), and remove reliance on building construction standards alone to manage risk in extreme risk areas. If the proposed development has a lower Bushfire Attack Level assessment, the exemption from planning approval would continue to apply as the Local Planning Scheme may allow, but the appropriate standards under the Building Code of Australia will be applied at building approval stage.

The State Bushfire-Prone Area Map is intended to:

- trigger additional planning requirements for identified bushfire-prone areas;
- designating areas bushfire-prone for the purpose of triggering use of building construction standards under the Building Code of Australia; and
- increase community awareness of bushfire-prone areas.

The State Bushfire-Prone Area Map is intended to be used as an administrative overlay to a local government's existing Local Planning Scheme Map and may be referred to in Local Planning Policies relating to bushfire. The State Bushfire-Prone Area Map should not be adopted as a Local Planning Scheme Map as the State Map may be updated from time to time as new information becomes available.

Where a local government has prepared, or intends to prepare, a bushfire map covering its municipal area their map may be eligible for consideration to form part of the State Bushfire-Prone Area Map, subject to certification from the Fire & Emergency Services Commissioner. Typically, only local government mapping prepared in accordance with the bushfire hazard assessment methodology will be considered. Local governments that have prepared, or intend to prepare, their own bushfire-prone area map will need to do so in consultation with the Office of Bushfire Risk Management.

Where no state or local government map is available, all land within 100m of an area of bushfire-prone vegetation that is equal to or greater than 1ha will be classified as being bushfire-prone for the purposes of applying SPP 3.7. It would be the proponent's responsibility to identify whether their land is in a default bushfire-prone area as part of their planning application.

There is no formal review process for a proponent to seek a review of their property's designation as being within a bushfire-prone area. Instead, the proponent will need to provide further information on the extent of the bushfire risk as part of their planning application.

For scheme amendments proposing the rezoning of an area, consideration should be given to whether the rezoning will increase the bushfire risk in an area by introducing higher fuel loads or changing the land use intensity or vulnerability, particularly through increased residential development and settlement.

State Planning Policies are prepared and adopted by the WAPC under statutory procedures set out in Part 3 of the *Planning and Development Act 2005*. The process of preparing a State Planning Policy includes public consultation and consideration by the Minister of Planning and the Governor. The WAPC and local governments must have 'due regard' to the provisions of State Planning Policies when preparing or amending Local Planning Schemes and when making decisions on planning matters. The State Administrative Tribunal is also required to take account of State Planning Policies when determining appeals.

### POLICY IMPLICATIONS

Local Planning Policies are prepared by local governments to help inform and guide the preparation, assessment and discretionary decision-making of planning applications. Local Planning Policies do not form part of a Local Planning Scheme and have no statutory weight. As such, they cannot be used to establish mandatory development requirements or override scheme provisions but are given 'due regard' in planning decision-making.

A copy of the Shire Local Planning Policy 16.160 – Bushfire Policy – Rural & Special Rural Subdivision & Residential Development has been included as **Attachment 1**. This policy was not revoked or reviewed during the overall Local Planning Policy review at the 19 February 2014 Council meeting to allow regard to be given for the release of SPP 3.7 and the Planning for Bushfire Risk Management Guidelines. It is suggested that following the finalisation of these

documents by the WAPC and the State Bushfire-Prone Area Map as it relates to the Shire Chapman Valley that Local Planning Policy 16.160 be reviewed.

All Local Planning Policies related to bushfire first require the endorsement of both the WAPC and the Department of Fire & Emergency Services prior to being adopted and implemented by local governments. Following public consultation and Council endorsement of the draft Local Planning Policy, the local government must submit a copy of the draft Local Planning Policy to the WAPC with a written request for endorsement of the policy. On receipt of the draft Local Planning Policy, the WAPC will liaise with the Department of Fire & Emergency Services to obtain comments and advice before determining whether to grant endorsement, request amendments to the draft Local Planning Policy, or refuse to endorse the document. Notice of this decision will be provided to the local government from the WAPC.

Once a letter of endorsement has been provided, the Local Planning Policy will become the prevailing position on bushfire for the area for the changes specified. Without endorsement of the Local Planning Policy, SPP 3.7 and these guidelines will prevail to the extent of any inconsistency. In the event that a local government proceeds with the application of a non-compliant Local Planning Policy provision without endorsement, the policy will be open to legal challenge in addition to any right of review as provided for under Part 14 of the *Planning and Development Act 2005*.

### FINANCIAL IMPLICATIONS

In the event SPP 3.7 is adopted, Structure Plans prepared under a Local Planning Scheme would be required to include a Bushfire Management Plan prepared by a fire consultant that includes a bushfire hazard level assessment, to ensure that hazard separation and bushfire protection zones can be established at a subsequent planning stage.

Where staged development is proposed, structure plans should make provision for all bushfire protection criteria to be met during the first stage. Any applicable staging plan should ensure that development is logically progressed and the overall bushfire risk is manageable. Specifically, it should avoid identifying pockets of development within un-managed bushland; it should include the location of all access roads in and out of the development; and it should ensure sufficient vegetation clearing to make all lots within the approved stage(s) protected from bushfire risk.

The Shire has undertaken the Buller Development Zone Structure Plan that is currently before the WAPC seeking comment, prior to advertising. Given the absence of a State Bushfire-Prone Area Map at this time and the topography and the presence of native vegetation in the Buller area the WAPC may assume a conservative position and require that a Bushfire Management Plan be prepared as shown in Appendix 2 – Template Bushfire Management Plan of the Bushfire Guidelines.

The Buller Development Zone Structure Plan document notes in Section 2.4 – Bushfire Hazard that:

"There may be a moderate to extreme risk of bushfire in the area due to pockets of coastal heath vegetation, some extreme slopes and prevailing winds. It will be required that an assessment be undertaken at subdivision stage as a basis for a bushfire management plan and detailed road layout. In addition, the varying conditions throughout the area may result in varying levels of bushfire management (see Figure 8 - Slope Analysis); vegetated areas of higher slope will require detailed consideration of their risk through detailed area plans at the time of subdivision."

It is considered likely that the preparation of the State Bushfire-Prone Area Map by the Office of Bushfire Risk Management will concentrate on bushfire hazard areas such as the South-West and Perth Hills prior to attending to areas such as the Mid West, and a timeframe on when the mapping would be complete for this region would be subject to state government resourcing. On this basis it is not recommended that preparation of a Fire Management Plan, if required by the WAPC, be delayed pending the completion of the State Bushfire-Prone Area Map as it relates to the Shire.

# • Long Term Financial Plan:

Nil

# STRATEGIC IMPLICATIONS

It is considered that SPP3.7 is most relevant to rural living and potential rural living areas as identified within the Shire of Chapman Valley Local Planning Strategy which are also shown upon the WAPC's Greater Geraldton Structure Plan (2011).

# • Strategic Community Plan:

The Shire of Chapman Valley Strategic Community Plan 2013-2023 lists 'ensure we adequately protect and manage the land across the Shire, including weed eradication, mining developments and fire management services' as an Environmental Strategy.

# VOTING REQUIREMENTS

Simple majority

Mrs Williams and Mrs Raymond entered Chambers at 9.53am

# **COUNCIL RESOLUTION / STAFF RECOMMENDATION**

# MOVED: CR FORRESTER

# SECONDED: CR WARR

That Council:

- 1 Note the draft State Planning Policy 3.7 Planning for Bushfire Risk Management and draft Planning for Bushfire Risk Management Guidelines.
- 2 Instruct Shire staff to present the draft State Bushfire-Prone Area Map (as it relates to the Shire of Chapman Valley) to Council for comment upon its receipt from the Office of Bushfire Risk Management.
- 3 Instruct Shire staff to present a revised Bushfire Local Planning Policy to Council for comment upon finalisation by the WAPC of State Planning Policy 3.7 Planning for Bushfire Risk Management and the Planning for Bushfire Risk Management Guidelines.

Voting 7/0 CARRIED Minute Reference 05/14-3

Rural & Speci	Rural & Special Rural Subdivision & Residential	out the Shire together subdivision of rural la Authority to maintain measures, a genuine fire management provision conditions on subdivision To this end the provision will be included as p to the Western Austriand Special Rural su	e increasing risk of bush fire through r with a continued demand for the nd and the need for the Local adequate fire control and protection requirement exists for appropriate visions to be developed and used as sion and development approvals. sions of this Policy, where applicable, art of the Council's recommendation alian Planning Commission on Rural bdivision applications or imposed as spective development approval or d by Council.
Scheme provisions: Nil		Other references: Planning for Bush Fire Protection December 2001; WAPC SPP No.11; WAPC Rural Subdivision Policy 2.6.	Special procedural considerations: Consultation with FESA Geraldton Office for subdivision of Rural and Special Rural land where more than two additional lots is to be created.

#### Policy statement:

Subdivision

- The Council will only support the subdivision or amalgamation of Special Rural or General Farming zoned land where there is constructed 2wd road access to all proposed lots ensuring sufficient access/egress in the event of a bushfire.
- For the subdivision of Special Rural zoned land where a reticulated water supply is available the Council will require the subdivider to install fire hydrants in accordance with the Water Corporation and FESA requirements.
- 3. For the subdivision of Special Rural or General Farming zoned land where more than three additional lots per application are to be created and no reticulated water supply exists the Council will require the installation of an emergency water supply facility for fire fighting purposes. Such a facility shall include:
  - A guaranteed water supply (from a bore or dam) delivering a minimum flow rate of 450 litres per minute from a tank with all plumbing to be located a minimum of 300mm below ground;
  - · A storage tank with a minimum capacity 10,000 litres;
  - A tank stand designed and constructed to accord with the Building Code of Australia,
  - A 50mm metal overhead standpipe and fittings;
  - A turn-a-round area of a suitable size and surface for a 3.4 fire fighting appliance to be created as a separate allotment ceded to the Council free of charge or amalgamated into an adjoining road reserve;
  - · Fencing of the turn-a-round area to the Council's specifications;
  - · Signage as directed by Council.

Where a facility is already exists in close proximity to the proposed subdivision a cash in-lieu payment based on the following amounts is to be paid per additional lot created, with such funds to be used in maintaining, replacing or providing additional fire fighting equipment and resources as required:

- For lots less than 40 hectares in area = \$1,250
- For lots 40 hectares or more in area = \$1,500
- 4. Where more than two additional lots are to be created in areas considered by Council to be of medium to high bushfire risk the subdivider will be required to prepare and implement a Fire Management Plan consistent with the fire prevention measures detailed in Part 3 of the

	'Planning for Bush Fire Protection' December 2001, including:
	<ul> <li>Detailed analysis of the fire risk associated with subdivision area;</li> </ul>
	<ul> <li>The location and available supply of adequate water for fire fighting purposes;</li> </ul>
	<ul> <li>Access for fire fighting units and alternative egress routes for residents;</li> </ul>
	<ul> <li>Strategic and alternative firebreak systems;</li> </ul>
	<ul> <li>Management for specific hazards;</li> </ul>
	<ul> <li>Environmental considerations;</li> </ul>
	<ul> <li>Public education of local residents;</li> </ul>
	<ul> <li>The provision fire protection measures and services including the signage, gates in fences, hazard reduction areas etc.</li> </ul>
	<ul> <li>Dwelling construction standards in accordance with Australian Standard No. AS3959 for bushfire prone areas;</li> </ul>
	<ul> <li>Management of public open space and protection of undeveloped land.</li> </ul>
E	Residential Development
5.	In constructing a single dwelling, grouped dwelling or tourist accommodation on Special Rural or General Farming zoned land the Council will require:
	or a 10,000 litre storage tank fed from an on-site dam or under ground bore for domestic and fire fighting purposes. This is to include the installation of a 50mm outlet with gate valve and male coupling located at the base of each tank to be clearly marked "Fire Brigade Connection Point".
	NOTE: The taking of water from a domestic supply for fire fighting purposes is only supported by Council where the need arises to protect residential development on the same property or in the event the respective landowner/s has granted consent for the water to be used elsewhere.
	<ul> <li>The provision of a minimum 30 metre building protection zone around the dwelling measured from the outer wall of the building which is to be kept free of combustible undergrowth and ground litter at all times;</li> </ul>
	<ul> <li>The construction of an internal driveway to 2wd standard with a minimum width of 4.0 metres, horizontal clearance of 6.0 metres and a gradient no greater than 1 in 5.</li> </ul>
	<ul> <li>The laying of all water pipes under ground to a minimum depth of 300mm to withstand the effects of a bush fire.</li> </ul>
6.	The Council will encourage landowners to acquire and maintain their own fire fighting appliance in areas considered to be of a medium to high bushfire risk.
7.	This Policy supersedes previous Town Planning Scheme Policy 16.160 adopted 15th July 2003.

Amended by Council: 18th April 2007

# 9.2 Finance May 2014

# **Contents**

# 9.2 AGENDA ITEMS

- 9.2.1 Financial Reports for April 2014
- 9.2.2 Differential Rates 2014/2015
- 9.2.3 Local Government Master Lending Agreement
- 9.2.4 Shire of Chapman Valley 2014/15 Schedule of Fees and Charges

AGENDA ITEM:	9.2.1
SUBJECT:	FINANCIAL REPORTS FOR APRIL 2014
PROPONENT:	SHIRE OF CHAPMAN VALLEY
SITE:	SHIRE OF CHAPMAN VALLEY
FILE REFERENCE:	307.04
PREVIOUS REFERENCE:	N/A
DATE:	14 MAY 2014
AUTHOR:	DIANNE RAYMOND & KRISTY WILLIAMS

# DISCLOSURE OF INTEREST

Nil

# BACKGROUND

Financial Regulations require a monthly statement of financial activity report to be presented to Council.

# COMMENT

Attached to this report are the monthly financial statements for April 2014 for Council's review.

#### STATUTORY ENVIRONMENT

Local Government Act 1995 Section 6.4 Local Government (Financial Management) Regulations 1996 Section 34

#### POLICY IMPLICATIONS

Policy 5.70 Significant Accounting Policies

Extract:

"2. Monthly Reporting

In accordance with Section 6.4 of the Local Government Act 1995 and Regulation 34 of the Financial Management Regulations 1996, monthly reporting will be provided as follows:

- 1. Statement of Financial Activity
- 2. Balance Sheet and statement of changes in equity
- 3. Schedule of Investments
- 4. Operating Schedules 3 16
- 5. Acquisition of Assets
- 6. Trust Account
- 7. Reserve Account
- 8. Loan Repayments Schedule
- 9. Restricted Assets
- 10. Disposal of Assets

A value of 5 percent is set for reporting of all material variances."

# FINANCIAL IMPLICATIONS

As presented in April financial statements.

# STRATEGIC IMPLICATIONS

Nil

# **VOTING REQUIREMENTS**

Simple Majority

# **COUNCIL RESOLUTION / STAFF RECOMMENDATION**

# MOVED: CR HUMPHREY

# SECONDED: CR FORRESTER

That Council receive the financial report for the month of April 2014 comprising the following:

- Summary of Payments
- Summary of Financial Activity,
- Net Current Assets
- Detailed Statement of Financial Activity,
- Details of Cash and Investments,
- Statement of Significant Variations,
- Summary of Outstanding Debts
- Reserve Funds
- Information on Borrowings
- Disposal of Assets
- Acquisition of Assets
- Rating Information
- Trust Fund Reconciliations
- Bank Reconciliation
- Credit Card Statements

Voting 7/0 CARRIED Minute Reference 05/14-4

# SHIRE OF CHAPMAN VALLEY

# BANK RECONCILIATION As at 30 April 2014

Balance as pe	er Cash at Bank Acco	ount GL 160000		13,810.
Balance as pe		2275557.		
Plus Outstand	ding Journals to Muni			0.
Less Outstan	ding Journals from M	uni		0.
Less Expendi	ture on smt not in sys	stem		1759
			Sten 1	\$2,289,368.6
BANK				
<b>Business Acc</b>	ount (Account No 000	0040)	\$	12,859.4
Investment Ad	ccounts (Account No	305784)	s	2,275,557.8
				2,288,417.3
Less Outstan	ding Payments			
Plus Outstand				951.3
Less Receipts	Not Posted to GL			
Plus Transfer	from Trust to Muni			•
			s	2,289,368.6
			2	2,209,300.0
		Difference Check		0.0
Date Completed:		1-May-14		
Completed by	N			
Completed by:	Moreen Stewart Finance Officer	. Baucent		
Reviewed by:	Dianne Raymond Office Manager	Days	A	
	17	$\bigcirc$	and the second second	

# List of Accounts Paid - April 2014

Chq/EFT	Date	Name	Amount
MUNICIPAL			
4908	04/04/2014		-204.50
EFT16644	- 1920 M (1920) (1920)	AMP National Mutual	-186.44
EFT16645		Rest Superannuation	-432.44
EFT16646		Aussie Natural Spring Water Geraldton	-127.00
EFT16647		BT Business Super	-181.44
EFT16648	04/04/2014	COLONIAL FIRST STATE FIRST	-1314.56
EFT16649		David Beveridge Kelly	-280.00
EFT16650	04/04/2014	Guardian Print & Graphics	-584.00
EFT16651	04/04/2014	Highway Auto Barn	-200.00
EFT16652	04/04/2014	Hopkinson Painting	-9500.00
EFT16653	04/04/2014	LGSP	-6749.03
EFT16654	04/04/2014	McKay, Karen	-303.75
EFT16655	04/04/2014	SHIRE OF CV TRUST ACCOUNT	-100.00
EFT16656	04/04/2014	Shire of Chapman Valley - Muni Account	-100.38
EFT16657	04/04/2014	Western Australian Local Govt Association	-495.00
EFT16658	04/04/2014	Western Australian Treasury Corporation	-1912.70
EFT16659	04/04/2014	Westscheme	-181.44
EFT16660	04/04/2014	Quiktrak Security Pty Ltd	-228.00
EFT16661	09/04/2014		-115.45
EFT16662	09/04/2014	Water Corporation	-717.51
EFT16663	11/04/2014	BATTILANA, MAURICE	-413.62
EFT16664		Courier Australia - Toll Ipec	-50.14
EFT16665	11/04/2014	Denison Panel & Paint	-1392.60
EFT16666		Echelon Australia Pty Ltd - LGIS Risk Management	-3432.00
EFT16667		Five Star Business Equipment and Communications	-1958.60
EFT16668		MAIN ROADS WA	-7374.33
FT16669		Mid West Group of Affiliated Agricultural Soc	-200.00
EFT16670		Mid West Regional Council	-1718.75
FT16671	11/04/2014	· / 1. 등 [19] · 1. 등 11 · 1. 등 12 · 1. ; = 12	-1094.94
EFT16672		Westrac Pty Ltd	-2514.07
FT16673		AMP National Mutual	-186.44
FT16674		Rest Superannuation	-610.93
FT16675	16/04/2014		-816.00
FT16676	and the second	Water Corporation	
FT16677		APV Valuers and Asset Management	-2622.15
FT16678		Anthony Abbott	-1186.90
FT16679		BT Business Super	-54.95
FT16680		COLONIAL FIRST STATE FIRST	-250.26
FT16681		Central West Pest Control	-1363.00
	17/04/2014		-780.00
FT16682	요즘은 전문을 감독하는 것이야?		-6639.60
FT16683		Geraldton Fuel	-39103.65
FT16684		Guardian Print & Graphics	-389.00
FT16685		Highway Auto Barn	-200.00
FT16686	17/04/2014		-8534.99
FT16687	17/04/2014		-2585.00
FT16688		Parkfalls Mowing Service	-1180.00
FT16689	17/04/2014		-181.50
FT16690		SHIRE OF CV TRUST ACCOUNT	-100.00
FT16691		Shire of Chapman Valley - Muni Account	-100.38
FT16692		Westscheme	-281.01
FT16693		Australian Taxation Office	-15714.64
FT16694		AMP National Mutual	-144.73
FT16695	29/04/2014	Rest Superannuation	-426.70

G:\030 Finance Rates and General Purpose Income\310 Accounts Payable\List of Accounts for Meetings\10 - Apr14 List of Accounts Paid

Page 1 c

Chq/EFT	Date	Name	Amount
EFT16696	29/04/2014		-4689.30
EFT16697		Water Corporation	-1439.00
EFT16698		GERALDTON PLUMBING SERVICES	-457.00
EFT16699		AMPAC Debt Recovery (WA) Pty Ltd	-423.50
EFT16700		Apprentice and Traineeship Company - Midwest	-977.46
EFT16701	30/04/2014	Atom Supplies	-412.59
EFT16702	30/04/2014	Australia Post	-131.99
EFT16703	30/04/2014	BT Business Super	-200.73
EFT16704	30/04/2014	Bridgestone Tyre Centre	-1222.10
EFT16705	30/04/2014	Bunnings Group Limited	-1334.26
EFT16706	30/04/2014	CJD Equipment PTY LTD	-392.54
EFT16707	30/04/2014	COLONIAL FIRST STATE FIRST	-1522.13
EFT16708	30/04/2014	Courier Australia - Toll Ipec	-17.75
EFT16709	30/04/2014	Elders	-5749.80
EFT16710	30/04/2014	Geraldton Ag Services	-776.61
EFT16711	30/04/2014	Geraldton Decorator Centre T/A Paint Place Geraldton	-264.04
EFT16712	30/04/2014	Geraldton Toyota	-1143.27
EFT16713		Glenfield IGA	-112.64
EFT16714		Great Northern Rural Services	-308.90
EFT16715		Hoppys Parts R Us	-58.58
EFT16716		Infoxchange	-2976.60
EFT16717		K9 Electrical	-100.10
EFT16718		Komatsu - Geraldton	-328.75
EFT16719	30/04/2014		-121.70
EFT16720	30/04/2014		-6982.66
EFT16721		Leading Edge Computers	-539.00
EFT16722		M & B Quality Building Products	-625.35
EFT16723		McLeods Barristers and Solicitors	-4187.36
EFT16724		Midwest Chemical & Paper	-429,43
EFT16725		Miles Glass & Fly Screens Pty Ltd	-429.43
EFT16726	30/04/2014	- 1 You - 2 Y	
EFT16727		NEVILL & CO PTY LTD	-1096.70
EFT16728		Purcher International	+833.35
EFT16729		SHIRE OF CV TRUST ACCOUNT	-3599.77
EFT16730		STAPLES AUSTRALIA PTY LIMITED	-100.00
			-310.53
EFT16731 EFT16732		Shire of Chapman Valley - Muni Account	-100.38
		Shire of Northampton	-594.00
EFT16733		Stewart & Heaton Clothing Co Pty Ltd.	-77.43
EFT16734		Sun City Plumbing	-2512.09
EFT16735		The West Australian	-775.71
EFT16736		ThinkWater Geraldton	-2187.15
EFT16737		Transwest Tyres	-36.30
EFT16738		Tru Blu Hire Group Pty Ltd	-800.01
EFT16739	30/04/2014		-272.71
EFT16740		Tudor House	-121.00
EFT16741		Western Resource Recovery Pty Ltd	-368.15
EFT16742		Westrac Pty Ltd	-853.59
EFT16743	30/04/2014		-186.15
EFT16744	30/04/2014	Wonthella Supa IGA	-176.45
			-180,671.13
TRUST ACCO	UNT		
		No Payments	0.00
			and the second s

# Shire of Chapman Valley MONTHLY FINANCIAL REPORT

# For the Period Ended 30th April 2014

# TABLE OF CONTENTS

## Statement of Financial Activity

Note 1	Significant Accounting Policies
Note 2	Graphical Representation

- Net Current Funding Position Note 3
- Note 4 Cash and Investments
- Note 5 **Major Variances**
- Note 6 **Budget Amendments**
- Note 7 Receivables
- Note 7a Rates

- Note 8 Grants and Contributions
- Note 9 Cash Backed Reserves
- Note 10 Capital Disposals and Acquisitions
- Note 11 Loans
- Note 12 Trust

# LOCAL GOVERNMENT ACT 1995 LOCAL GOVERNMENT (FINANCIAL MANAGEMENT) REGULATIONS 1996

# Shire of Chapman Valley STATEMENT OF FINANCIAL ACTIVITY (Nature or Type) For the Period Ended 30th April 2014

	FM Reg 34(1)(a)		PM Reg 34(1)(b)	FM Reg 34(1)(r)			2
	Note	Revised Annual Budget	YTD Budget (a)	YTD Actual (b)	Var. 5 (b)-(a) 3	Var. % (b)-(a)/(b) 3	
Operating Revenues		\$	5	5	\$		
Grants, Subsidies and Contributions	8	932,997	677,583	685,079	7,496	1.1%	
Profit on Asset Disposal	10	135,112	0	198,163	198,163	100.0%	
Fees and Charges		386,221	344,290	330,140	(14,150)	(4,2%)	
Interest Earnings		66,140	55,070	72,933	17,863	24.5%	
Other Revenue		1,000	820	2,773	1,953	70.4%	
Total (Excluding Rates)		1,521,470	1,077,763	1,289,088	211,325		
Operating Expense							
Employee Costs		(1,239,837)	[1,032,790]	(942.004)	90,786	9.6%	
Materials and Contracts		(1,786,334)	(1,337,935)	(623,552)	714,383	114.6%	۷
Utilities Charges		(63.060)	(53,160)	(51,373)	1,787	3.5%	
Depreciation (Non-Current Assets)	- 0	(1.061.505)	(884.510)	(880,173)	4.337	0.5%	
Interest Expenses		(22.740)	(10/010)	(11,234)	7,676	68.3%	
Insurance Expenses		(1ed'uou)	(176,002)	(185,965)	(6.863)	(5,496)	
Loss on Asset Disposal	10	0	0	0	0	S y and a second	
Other Expenditure	- 35	(3,000)	(4,160)	(25,175)	(21.015)	(83.5%)	4
Total Funding Balance Adjustment		(4,369,372)	(3,507,467)	{2,719,476}	787,991		
Add Back Depreciation				Contraction of the	3222	1000	
Adjust (Profit)/Loss on Asset Disposal	10	1,061,505	796,129	880,173	84,044	9.5%	
Adjust Provisions and Accruals	10	(135,112)	2	(198,163)	(198,163)	100.0%	
Net Operating (Ex. Rates)		(1,921,509)	(1.633,575)	(748,378)	885,197		
Capital Revenues		(1,021,303)	[10333(3)	[/40/370]	885,197	8	
Grants, Subsidies and Contributions		2,090,058		0.000 March 1000	warman.	Transie of	v
Proceeds from Disposal of Assets	10	372,425	1,660,117 372,425	1,018,899 323,437	(641.228)		÷
Proceeds from New Debentures	10	160,000	160,000	151,500	(48,988) (8,500)		•
Transfer from Reserves	0	177,789	133,342	12,459	(120,887)	(970.2%)	
Total	1.5	2,800,272	2,325,884	1,506,295	(\$19,589)	Calmeral	1
Capital Expenses		along's te	21223004	2,000,820	fer4'9041		
and and Buildings		(187,294)	(129,711)	(48,186)	81,525	169.2%	
Plant and Equipment	10	(655,360)	(655,360)	(113,667)	541,693	476.6%	v
urniture and Equipment	10	0	0	(8,721)	(0.721)	(100.0%)	1
fools and Equipment	10	(9,000)	0	0	0		
nfrastructure Assets - Roads	10	(2,926,988)	(2,404,400)	(1,205,687)	1,198,719	99.4%	۷
Repayment of Debentures	10	(186,585)	(178,351)	(149,950)	28,401	18.9%	v
Transfer to Reserves	9	(43,805)	(32,854)	(28,787)	4,067	14,1%	
Total	· · · · · · · · · · · · · · · · · · ·	(4,009,032)	(3,400,682)	(1,554,998)	1,845,684		
Net Capital		(1,208,760)	(1.074,798)	(48,703)	1,026,095		
Fotal Net Operating + Capital		(3,130,269)	(2.708,373)	(797,081)	1,911,292		
Rate Revenue		2,074,890	2.074,890	2,073,348	(1.542)	(0,1%)	
Opening Funding Surplus(Deficit)		1,085,019	1,085,019	1,085,019	0	0.0%	
Closing Funding Surplus(Deficit)	3	29,640	451,536	2,361,286	1,909,750		

#### Shire of Chapman Valley STATEMENT OF FINANCIAL ACTIVITY (Statutory Reporting Program) For the Period Ended 30th April 2014

		FM Reg 34(1)(a)	FM Reg 34(1)(b)	FM Reg 34(1)(c)		eg 34(1)(d) Reg 34(5)	
	Note	Revised Annual Budget	YTD Budget (4)	VTD Actual (b)	Var. 5 (b)-(a)	Var.56 (b) (a)/(b)	Ver
Operating Revenues	1	\$	\$	\$	\$	56	
Governance		10,527	7,046	10,740	3,694	34.39%	
General Purpose Funding		470,561	359,498	378,610	19,112	5.05%	
Law, Order and Public Safety		451,960	29,230	151,302	122,072	80.68%	
Health		4,820	4,000	7,177	3,177	44.27%	
Education and Welfare		7,100	7,100	7,149	49	0.69%	
Housing		200,644	22,917	221,632	198,715	89.66%	
Community Amenities		520,636	366,316	345,438	(20,878)	(6.04%)	
Recreation and Culture		125,069	111,338	109,174	(2.364)	(1.58%)	
Transport		1,769,615	1,768,045	1,004,372	(763,673)	[TVA.0:3%]	v
Economic Services		21,650	4,920	26,776	21,856	81.63%	
Other Property and Services		68,961	57,470	45,617	[11,853]	{25.90%}	v
Total (Excluding Rates)		3,651,543	2,737,880	2,307,987	(429,893)		
Operating Expense			warmen and			COLORID	D Ale
Governance		(415,123)	(105,559)	(252,869)	52,690	20,84%	v
General Purpose Funding		(233,785)	(180,920)	(145,256)	35,664	24.55%	v
Law, Order and Public Safety		(141,296)	(120,165)	(141,210)	(21,045)	(14.90%)	
Health		(25,664)	{21,360}	(14,755)	6,605	44.76%	
Education and Welfare		(1,276)	(1,050)	(629)	421	66,93%	
Housing		(36,375)	(30,290)	{28,661}	1,629	5,68%	-
Community Amenities		(1,150,470)	(896,960)	(470,726)	426,234	90.55%	v
Recreation and Culture		(464,862)	(387,000)	(310,886)	76,114	24.48%	v
Transport		(1,709,722)	(1,392,170)	[1,143,942]	248,228	21.70%	¥
Economic Services		(186,783)	[155,610]	(142,572)	13,038	9.14%	
Other Property and Services		[44,037]	(16,383)	(67,971)	[51,588]	(75.90%)	
Total		(4,499,387)	(3.507,467)	(2,719,477)	787,990		
Funding Balance Adjustment							
Add back Depreciation	22.42	1,061,505	796,129	880,173	84,044	9,55%	
Adjust (Profit)/Loss on Asset Disposal	10	(135,112)	0	(198,163)	(198.163)	100.00%	
Adjust Provisions and Accruals		0	0	0	0		
Net Operating (Ex. Rates)		168,549	26,542	270,520	243,978		
Capital Revenues	1.22		1000	1000000	0.000	12000	-
Proceeds from Disposal of Assets Proceeds from New Debentures	10	372,425	372,425	323,437	(40,900)	(15.15%)	•
Transfer from Reserves	100	160,000	160,000	151,500	(0.500)	(5.81%)	-
	.9	177,789	133,342	12,459	(120,003)	(970.25%)	٠
Capital Expenses Total		710,214	665,767	487,396	(178,371)		
Land and Buildings		Contra and and	and the second second	1000000	10000	1000238000	-
Plant and Equipment	10	(187,294)	(129,711)	{48,186}	81,525	169.19%	•
Furniture and Equipment	10 10	(655,360)	(655,360)	[113,667]			
Tools and Equipment	10.00	10.000	0	(8,721)			
Infrastructure Assets - Roads	10	[9,000]	0	12 305 4000	0		-
Repayment of Debentures	10 10	(2,926,988) (186,585)	(2,404,406)	(1,205,687)	1,198,719	99.42%	÷
Transfer to Reserves	9	(43,805)	(178,351) (32,854)	(149,950)	28,401	18.94%	٠
Total		(4,809,032)	(3,400,682)	(28,787)	4,067	14.13%	
Net Capital		(3,298,818)	(2,734,915)	(1,554,998) (1,067,602)	1,312,712		
Total Net Operating + Capital		(3,130,269)	(2.708_373)	(797,082)	1,378,319		
Rate Revenue		2,074,890	2,074,890	2,073,348	(1.542)	(0.07%)	
Opening Funding Surplus(Deficit)		1,985,019	1,085,019	1,085,019	0	0.00%	
Closing Funding Surplus(Deficit)	3	29,640	451,536	2,361,285	1,376,777		

#### 1. SIGNIFICANT ACCOUNTING POLICIES

The significant accounting policies which have been adopted in the preparation of this statement of financial activity are:

#### (a) Basis of Accounting

This statement is a special purpose financial report, prepared in accordance with applicable Australian Australian Accounting Standards, other mandatory professional reporting requirements and the Local Government Act 1995 (as amended) and accompanying regulations (as amended).

#### (b) The Local Government Reporting Entity

All Funds through which the Council controls resources to carry on its functions have been included in this statement.

In the process of reporting on the local government as a single unit, all transactions and balances between those funds (for example, loans and transfers between Funds) have been eliminated.

All monies held in the Trust Fund are excluded from the statement, but a separate statement of those monies appears at Note 11.

#### (c) Rounding Off Figures

All figures shown in this statement are rounded to the nearest dollar.

#### (d) Rates, Grants, Donations and Other Contributions

Rates, grants, donations and other contributions are recognised as revenues when the local government obtains control over the assets comprising the contributions. Control over assets acquired from rates is obtained at the commencement of the rating period or, where earlier, upon receipt of the rates.

#### (e) Goods and Services Tax

In accordance with recommended practice, revenues, expenses and assets capitalised are stated net of any GST recoverable. Receivables and payables are stated inclusive of applicable GST.

#### (f) Cash and Cash Equivalents

Cash and cash equivalents comprise cash at bank and in hand and short-term deposits that are readily convertible to known amounts of cash and which are subject to an insignificant risk of changes in value.

For the purposes of the Cash Flow Statement, cash and cash equivalents consist of cash and cash equivalents as defined above, net of outstanding bank overdrafts. Bank overdrafts are included as short-term borrowings in current liabilities.

#### (g) Trade and Other Receivables

Trade receivables, which generally have 30 - 90 day terms, are recognised initially at fair value and subsequently measured at amortised cost using the effective interest rate method, less any allowance for uncollectible amounts.

Collectability of trade receivables is reviewed on an ongoing basis. Debts that are known to be uncollectible are written off when identified. An allowance for doubtful debts is raised when there is objective evidence that they will not be collectible.

#### 1. SIGNIFICANT ACCOUNTING POLICIES (Continued)

#### (h) Inventories

#### General

Inventories are valued at the lower of cost and net realisable value. Net realisable value is the estimated selling price in the ordinary course of business less the estimated costs of completion and the estimated costs of necessary to make the sale.

Inventories held from trading are classified as current even if not expected to be reaised in the next 12 months.

#### Land Held for Resale

Land purchased for development and/or resale is valued at the lower of the cost and net realisable value. Cost includes the cost of acquisition, development and interest incurred on the financing of that land during its development. Interest and holding charges incurred after development is complete are recognised as expenses.

Revenue arising from the sale of property is recognised in the operating statmement as at the time of signing a binding contract of sale.

Land held for resale is classified as current except where it is held as non-current based on Council's intentions to release for sale.

#### (i) Fixed Assets

All assets are initially recognised at cost. Cost is determined as the fair value of the assets given as consideration plus costs incidental to the acquisition. For assets acquired at no cost or for nominal consideration, cost is determined as fair value at the date of acquisition. The cost of non-current assets constructed by the locla government includes the cost of all materials used in the construction, direct labour on the project and an appropriate proportion of variable and fixed overhead.

Certain asset classes may be revalued on a regular basis such that the carrying values are not materially different from fair value. Assets carried at fair value are to be revalued with sufficient regularity to ensure the carrying amount does not differ materially from that determined using fair value at reporting date.

#### (j) Depreciation of Non-Current Assets

All non-current assets having a limited useful life are systematically depreciated over their useful lives in a manner which reflects the consumption of the future economic benefits embodied in those assets.

Depreciation is recognised on a straight-line basis, using rates which are reviewed each reporting period. Major depreciation rates and periods are:

Buildings		2 - 3%
Furniture and Equipment		10-25%
Plant and Equipment		7 - 20%
Motor Vehicles		7 - 20%
Roads - Pavemen	t	50 years
Roads - Seal		20 - 25 yrs
Gravel Roads	Pavement	12 yrs
	Gravel Sheet	12 years

#### 1. SIGNIFICANT ACCOUNTING POLICIES (Continued)

#### (k) Trade and Other Payables

Trade and other payables are carried at amortised cost. They represent liabilities for goods and services provided to the local government prior to the end of the financial year that are unpaid and arise when the Shire becomes obliged to make future payments in respect of the purchase of these goods and services. The amounts are unsecured and are usually paid within 30 days of recognition.

#### (1) Employee Benefits

The provisions for employee benefits relates to amounts expected to be paid for long service leave, annual leave, wages and salaries and are calculated as follows:

- (i) Wages, Salaries, Annual Leave and Long Service Leave (Short-term Benefits) The provision for employees' benefits to wages, salaries, annual leave and long service leave expected to be settled within 12 months represents the amount the Shire has a present obligation to pay resulting from employees services provided to balance date. The provision has been calculated at nominal amounts based on remuneration rates the Shire expects to pay and includes related on-costs.
- (ii) Annual Leave and Long Service Leave (Long-term Benefits)

The liability for long service leave is recognised in the provision for employee benefits and measured as the present value of expected future payments to be made in respect of services provided by employees up to the reporting date using the project unit credit method. Consideration is given to expected future wage and salary levels, experience of employee departures and periods of service. Expected future payments are discounted using market yields at the reporting date on national government bonds with terms to maturity and currency that match as closely as possible, the estimated future cash outflows. Where the Shire does not have the unconditional right to defer settlement beyond 12 months, the liability is recognised as a current liability.

#### (m) Interest-bearing Loans and Borrowings

All loans and borrowings are initially recognised at the fair value of the consideration received less directly attributable transaction costs.

After initial recognition, interest-bearing loans and borrowings are subsequently measured at amortised cost using the effective interest method. Fees paid on the establishment of loan facilities that are yield related are included as part of the carrying amount of the loans and borrowings.

Borrowings are classified as current liabilities unless the Council has an unconditional right to defer settlement of the liability for at least 12 months after the balance sheet date.

#### **Borrowing Costs**

Borrowing costs are recognised as an expense when incurred except where they are directly attributable to the acquisition, construction or production of a qualifying asset. Where this is the case, they are capitalised as part of the cost of the particular asset.

#### (n) Provisions

Provisions are recognised when: The concil has a present legal or constructive obligation as a result of past events; it is more likely than not that an outflow of resources will be required to settle the obligation; and the amount has been reliably estimated. Provisions are not recognised for future operating losses.

Where there are a number of similar obligations, the likelihood that an outflow will be required in settlement is determined by considering the class of obligations as a whole. A provision is recognised even if the likelihood of an outflow with respect to any one of item included in the same class of obligatios may be small.

#### 1. SIGNIFICANT ACCOUNTING POLICIES (Continued)

#### (o) Current and Non-Current Classification

In the determination of whether an asset or liability is current or non-current, consideration is given to the time when each asset or liability is expected to be settled. The asset or liability is classified as current if it is expected to be settled within the next 12 months, being the Council's operational cycle. In the case of liabilities where Council does not have the unconditional right to defer settlement beyond 12 months, such as vested long service leave, the liability is classified as current even if not expected to be settled within the next 12 months. Inventories held for trading are classifed as current even if not expected to be realised in the next 12 months except for land held for resale where it is held as non current based on Council's intentions to release for sale.

#### (p) Nature or Type Classifications

#### Rates

All rates levied under the Local Government Act 1995. Includes general, differential, specific area rates, minimum rates, interim rates, back rates, ex-gratia rates, less discounts offered. Exclude administration fees, interest on instalments, interest on arrears, service charges and sewerage rates.

#### **Operating Grants, Subsidies and Contributions**

Refer to all amounts received as grants, subsidies and contributions that are not non-operating grants.

#### **Non-Operating Grants, Subsidies and Contributions**

Amounts received specifically for the acquisition, construction of new or the upgrading of non-current assets paid to a local government, irrespective of whether these amounts are received as capital grants, subsidies, contributions or donations.

#### **Profit on Asset Disposal**

Profit on the disposal of assets including gains on the disposal of long term investments. Losses are disclosed under the expenditure classifications.

#### **Fees and Charges**

Revenues (other than service charges) from the use of facilities and charges made for local government services, sewerage rates, rentals, hire charges, fee for service, photocopying charges, licences, sale of goods or information, fines, penalties and administration fees. Local governments may wish to disclose more detail such as rubbish collection fees, rental of property, fines and penalties, other fees and charges.

#### Service Charges

Service charges imposed under Division 6 of Part 6 of the Local Government Act 1995. Regulation 54 of the Local Government (Financial Management) Regulations 1996 identifies these as television and radio broadcasting, underground electricity, neighbourhood surveillance services and water. Exclude rubbish removal charges. Interest and other items of a similar nature received from bank and investment accounts, interest on rate instalments, interest on rate arrears and interest on debtors.

#### Interest Earnings

Interest and other items of a similar nature received from bank and investment accounts, interest on rate instalments, interest on rate arrears and interest on debtors.

#### Other Revenue / Income

Other revenue, which can not be classified under the above headings, includes dividends, discounts, rebates etc.

#### **Employee Costs**

All costs associated with the employment of persons such as salaries, wages, allowances, benefits such as vehicle and housing, superannuation, employment expenses, removal expenses, relocation expenses, worker's compensation insurance, training costs, conferences, safety expenses, medical examinations, fringe benefit tax, etc.

# 1. SIGNIFICANT ACCOUNTING POLICIES (Continued)

# **Materials and Contracts**

All expenditures on materials, supplies and contracts not classified under other headings. These include supply of goods and materials, legal expenses, consultancy, maintenance agreements, communication expenses, advertising expenses, membership, periodicals, publications, hire expenses, rental, leases, postage and freight etc. Local governments may wish to disclose more detail such as contract services, consultancy, information technology, rental or lease expenditures.

#### Utilities (Gas, Electricity, Water, etc.)

Expenditures made to the respective agencies for the provision of power, gas or water. Exclude expenditures incurred for the reinstatement of roadwork on behalf of these agencies.

#### (q) Nature or Type Classifications (Continued)

#### Insurance

All insurance other than worker's compensation and health benefit insurance included as a cost of employment.

#### Loss on asset disposal

Loss on the disposal of fixed assets.

#### Depreciation on non-current assets

Depreciation expense raised on all classes of assets.

#### Interest expenses

Interest and other costs of finance paid, including costs of finance for loan debentures, overdraft accommodation and refinancing expenses.

#### Other expenditure

Statutory fees, taxes, provision for bad debts, member's fees or levies including WA Fire Brigade Levy and State taxes. Donations and subsidies made to community groups.

#### (r) Statement of Objectives

In order to discharge its responsibilities to the community, the Council has developed a set of operational and financial objectives. These objectives have been established both on an overall basis and for each of its broad activities/programs.

Council operations as disclosed in this statement encompass the following service orientated activities/programs:

#### GOVERNANCE

Details of expenses related to Councils eight councillors, who normally meet the third Wednesday of each month, make policy decisions, review Councils operations, plan for current and future service provision requirements and undertake necessary appropriate training and attend conferences.

#### **GENERAL PURPOSE FUNDING**

Rates - the amount raised is determined by Councils budget "shortfall" that is known income and desired expenditure.

General purpose grants - are the grant amounts paid to the shire from Federal Government funding as determined by and via the Western Australian Local Government Grants Commission.

Interest - interest earned on monies invested or deposited by Council.

#### LAW, ORDER, PUBLIC SAFETY

Supervision of by-laws, fire prevention and animal control. Requirements that Council carries out by statute.

#### 1. SIGNIFICANT ACCOUNTING POLICIES (Continued)

#### (r) STATEMENT OF OBJECTIVE (Continued)

#### HEALTH

Food quality control, immunisation, contributions to medical, health and operation of the child health clinic.

Council is a member of a group health scheme North Eastern Wheatbelt Health Scheme. Monitors food quality and caters for health requirements for the broader community.

#### EDUCATION AND WELFARE

Assists in the provision of the Home and Community Care services, Seniors and Pensioner requirements.

#### HOUSING

Provides and maintains housing rented to staff and non-staff. Council is a major landlord, providing accommodation for aged, pensioner, single, married and Government Employees.

#### COMMUNITY AMENITIES

Operation and control of cemeteries, public conveniences and sanitation service. Provides public amenities. Owns and operates the town site deep sewerage service. Controls and maintains one rubbish disposal site.

#### RECREATION AND CULTURE

Maintenance of hall, the aquatic centre, library and various reserves.

#### TRANSPORT

Construction and maintenance of roads, footpaths, drainage works and cleaning of streets. Provision of infrastructure necessary to ensure adequate transport, communication, freight, social access routes and environmental enhancement within the shire.

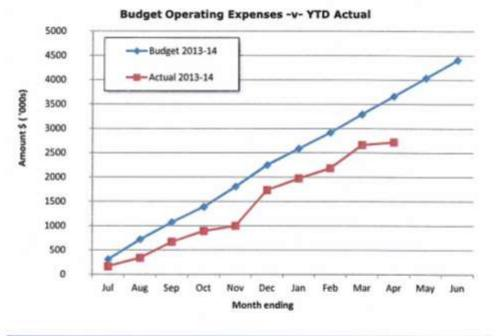
#### ECONOMIC SERVICES

Tourism, pest control, building controls and natural resource management. Tourism facilities, information and directional signs. Weed and pest control services. Necessary building control services.

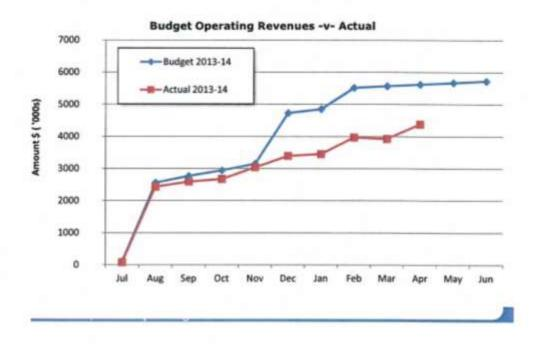
#### **OTHER PROPERTY & SERVICES**

Private works carried out by council and indirect cost allocation pools. Public Works Overheads, plant operation and administrative costs are allocated to the various functions, works and services provided by Council.





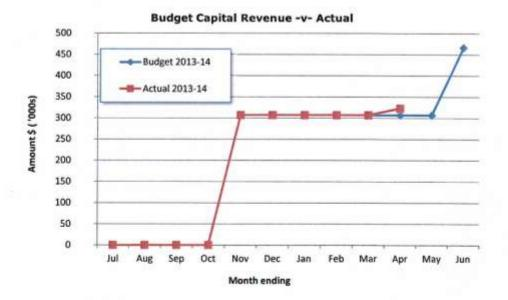
Comments/Notes - Operating Expenses





Note 2 - Graphical Representation - Source Statement of Financial Activity

d

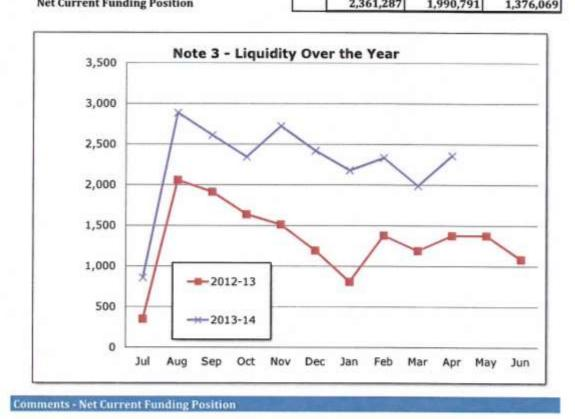


Comments/Notes - Capital Revenues

FM Reg

34 (2)(a) Note 3: NET CURRENT FUNDING POSTION

		Positive=Si	rplus (Negativ 2013-14	e=Deficit)
	Note	This Period	Same Period Last Year	
		s	Last Period	S
Current Assets			2	
Cash Unrestricted		2,290,069	1,879,428	1,298,979
Cash Restricted		1,163,376	1,156,598	1,620,760
Receivables - Rates and Rubbish		117,776	144,359	106,668
Receivables -Other		44,378	4,520	109,294
Inventories		10,600	10,600	4,434
		3,626,199	3,195,505	3,140,135
Less: Current Liabilities				
Payables	1 1	(25,899)	(22,063)	(71,925)
GST Payable	1 1	(75,637)	(26,053)	(71,381)
Provisions		(256,491)	(256,491)	(168,966)
	1 1	(358,027)	(304,607)	(312,272)
Less: Cash Restricted		(1,163,376)	(1.156,598)	(1,620,760)
Less: Loan Liability not required to be funded		256,491	256,491	168,966
Net Current Funding Position		2,361,287	1,990,791	1,376,069



# FM Reg

# 34 (2)(c) Note 4: CASH AND INVESTMENTS

	Interest Rate	Unrestricted 5	Restricted S	Trust S	Total Amount S	Institution	Maturity Date
(a) Cash Deposits							and a second
At Call (000040)		69,811			69,811	WBC	Call
At Call (305784)		2,219,558			2,219,558	WBC	Call
At Call (000067)				187,875			
(b) Term Deposits							
TD 39-6911 - Leave			41,130		41,130	WBC	
TD 39-6938 - Water			13,481		13,481	WBC	
TD 39-6903 - Office			17,619		17,619	WBC	
TD 39-2531 - Vehicle	L 1		103,960	- 1	103,960	WBC	
TD 39-2582 - Legal			27,697		27,697	WBC	
TD 39-6946 - Grants			608		608	WBC	
TD 39-2574 - Land			117,174		117,174	WBC	
TD 39-2590 - Roadworks			109,754		109,754	WBC	
TD 39-2582 - Landcare	· · · ·		82,753		82,753	WBC	
TD 39-2558 - Building			649,200	- 1	649,200	WBC	
TD 462763 - POS Bill Hen	nsley Park			272,727		WBC	11.06.2014
TD 454181 - POS Wokare	na			122,895		WBC	30.07.2014
TD 454202 · Wokarena Ir	itersection	Upgrade		109,587		WBC	30.07.2014
Total	A 0004085555	2,289,369	1,163,376	693,084	3,452,745		

#### Note 5: MAJOR VARIANCES

	and the second se	iance	\$'000	5'000
Comments/Reason for Variance	Timing	Permanent	Timing	Permaner
5.1 OPERATING REVENUE (EXCLUDING RATES)				
5.1.1 GRANTS, SUBSIDIES AND CONTRIBUTIONS				
GL 1883 Waste Mgt Facility			-12	
GL 2203 Landcare grant not yet received			-21	
GL 3633 Mens Shed grant not yet received			-25	
GL 4513 Diesel Fuel Rebate exceeds budget estimate				1
5.1.2 PROFIT ON ASSET DISPOSAL				
5.1.3 FEES AND CHARGES			1	2
5.1.4 INTEREST EARNINGS	<u> </u>			-
GL 0453 Interest received on municipal fund exceeds budget				2
5.1.5 OTHER REVENUE				
5.2 OPERATING EXPENSES				-
5.2.1 EMPLOYEE COSTS				
5.2.2 MATERIAL AND CONTRACTS				
FBT has not been paid in instalments this year			15	
GL 0632 Staff training is currently budget under budget			15	
GL 0682 Consultancy is currently under budget, \$25000 will be expended in May			31	
for revaluation of land and buildings and the remainder needs to be transferred to salaries for the accounting work				
GL 1762 Domestic rubbish collection below budget. The supplier invoices have				
been delayed and it is expected to pay these funds by year end.			48	
GL 1892 Waste Mgt Facility			16	
GL 1902 Landcare grant expenditure below budget			92	
GL 2022 Landcare expenditure below budget	-		33	
GL 2042 Declared species expenditure below budget			60	
GL 3132 Mens Shed project not commenced	1		and the second se	
GL 7052 Surveying expenses for Town Planning			70	
이번 잘 잘 못 안 안 있다. 지수는 것 같아요. 그는 것 같아요. 이번 것 같아요. 이번 것 같이 많이 있는 것 같아요. 그는	-		13	
GL 3372 Road Maintenance materials are below budget as construction work		-		5
took more time than budgeted				
GL 3502 Depot maintenance below budget	-			-
GL 4242 Gravel pit rehabilitation not commenced			15	
GL 4492 Parts and repairs are below hudget				5
GL 4542 Fuel purchases are below budget				2
GL 7072 Planning project - Buller Development Zone Structural Plan not complete				
5.2.3 UTILITY CHARGES				
5.2.4 DEPRECIATION (NON CURRENT ASSETS)				_
5.2.5 INTEREST EXPENSES				
5.2.6 INSURANCE EXPENSES				
5.2.7 LOSS ON ASSET DISPOSAL		-	_	
5.2.8 OTHER EXPENDITURE				

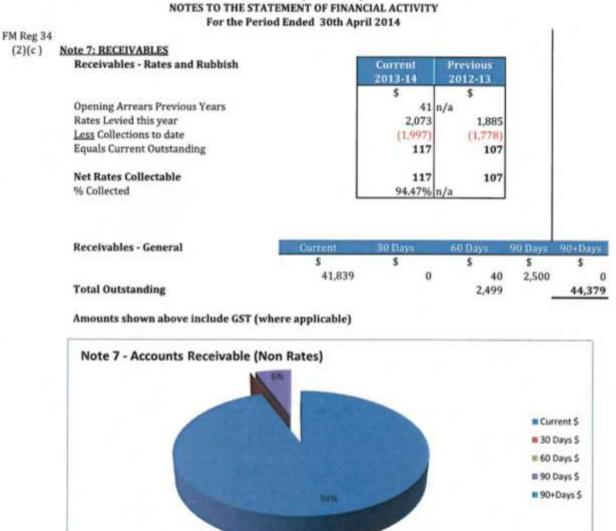
#### Note 5: MAIOR VARIANCES

	Variance		\$'000	\$'000	
Comments/Reason for Variance	Timing	Permanent	Timing	Permanen	
5.3 CAPITAL REVENUE					
5.3.1 GRANTS, SUBSIDIES AND CONTRIBUTIONS			_		
		-			
GL 0915 FESA grant for Nabawa vehicle not received			-303		
GL 3173 Midwest Regional Road Group funds not yet received			-245		
GL 3154 Blackspot funding			-20		
GL 3183 Royalties for Regions - delayed to 14/15 with corresponding material				-50	
costs also delayed - East Bowes Road					
5.3.2 PROCEEDS FROM DISPOSAL OF ASSETS			_		
GL 3575 Sale of water tanker, side tipper and utility has not yet occured			-65		
5.3.3 PROCEEDS FROM NEW DEBENTURES		_	_		
5.3.4 PROCEEDS FROM SALE OF INVESTMENT			_	_	
F 3 5 BRACTING FRAM (BULLION)					
5.3.5 PROCEEDS FROM ADVANCES	-	-			
5.3.6 SELF-SUPPORTING LOAN PRINCIPAL					
5.3.7 TRANSFER FROM RESERVES (RESTRICTED ASSETS)					
GL 2055 Transfer from Landcare Reserve is not yet required, it is for the			-50		
expenditure for the declared species group					
5.4 CAPITAL EXPENSES			-		
5.4.1 LAND HELD FOR RESALE					
5.4.2 LAND AND BUILDINGS					
5.4.3 PLANT AND EQUIPMENT	-				
GL 3554 Plant and Equipment to be purchased - loan funds are already received			238		
GL 0915 FESA fire vehicle not yet received			303	2	
5.4.4 FURNITURE AND EQUIPMENT					
5.4.5 INFRASTRUCTURE ASSETS - ROADS					
				-	
GL 3125 East Bowes Road work delayed until 14/15 due to funding delay				500	
GL 3126 Regional Road Group work not yet complete			445		
GL 3184 Eliza Shaw Road corner widening			15		
GL 3234 Blackspot Expenditure not yet complete			15		
5.4.6 INFRASTRUCTURE ASSETS - OTHER					
5.4.7 PURCHASES OF INVESTMENT					
5.4.8 REPAYMENT OF DEBENTURES					
5.4.9 ADVANCES TO COMMUNITY GROUPS					
5.4.10 TRANSFER TO RESERVES (RESTRICTED ASSETS)					
5.4.11 TRANSFER FROM RESERVES (RESTRICTED ASSETS)					
-5 OTHER ITEMS					
5.5.1 RATE REVENUE					
5.5.2 OPENING FUNDING SURPLUS (DEFICIT)				175	

In accordance with AAS 5, Council adopted 10% with \$10,000 minimum as the value to be used in the detailed statement of financial activity for reporting material variances.

FM Rog 34 (2)(c ) <u>Note 6: BUDGET AMENDMENTS</u> Amendments to original budget since budget adoption. Surplus/(Deficit)

This note is not yet available and will be provided at a later date



#### Note 7a: RATES

RATE TYPE	Rate in \$	Number of Properties	Rateable Value \$	2013/14 Budgeted Rate Revenue S	2013/14 Budgeted Interim Rates S	2013/14 Budgeted Back Rates \$	2013/14 Budgeted Total Revenue \$	2012/13 Actual \$
General Rate								
GRV	10.4802	287	2,750,243	288,231	9,241	5	297,477	252,720
UV Rural	0.8729	396	173,986,482	1,518,728	343		1,519,071	1,422,727
UV Oakajee Industrial Estate	1.8399	3	8,974,000	165,113	·		165,113	154,359
Sub-Totals		688	185,710,725	1,972,072	9,584	5	1,981,661	1.829,806
	Minimum				2000			
Minimum Rates	\$							
GRV	650	141	609,335	91,650			91,650	103,950
UV Rural	320	19	95,625	6,080			6,080	6,600
UV Oakajee Industrial Estate	320	0	0	0		(	0	0
Sub-Totals		160	704,960	97,730	0	0	97,730	110,550
							2.079.391	1,940,356
Less Concessions							0	0
Less Write-off allowance							0	(\$2,900)
Specified Area Rates							0	
Movement in Excess Rates							(\$6,044)	(\$53,782)
Discounts							0	0
Totals						1	2,073,347	1.883.674

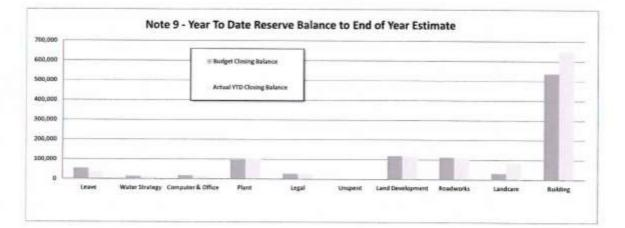
#### Note 8: GRANTS AND CONTRIBUTIONS

.

Program/Details GL	Provider	Approval	2013-14 Budget	Variations Additions (Deletions)	Capital	Operating	Revised Grant	Recoup Received	Status Not Receiver
		(Yes/No)	5	5	5	\$	5	\$	5
GENERAL PURPOSE GRANTS									
Grants Commission Roads	Grants Comm.	Yes	231,091	0	D	231,081	231,081	172,386	58,69
Grants Commission Equalisation	Grants Comm.	Yes	159,825	.0	0	159,825	159,825	116,775	43,05
ADMINISTRATION									
Local Government Energy Efficiency	CONTRACTOR OF	No	3,299	0	0	3,299	3,299	0	3,29
Generator funding	Unknown	No	18,000	[38,000]	0	18,000	0	0	10070
LAW, ORDER, PUBLIC SAFETY									
Fire Brigade Operating	FESA	Yes	24, 252			100.000	1000000	22220	
Purchase of Nabawa BFB 4.4	FESA	Yes	26,400 303,300	0	303,300	26,400	26,400 303,300	28,994	
Purchase of Yuna BFB Light Tanker	FESA	Yes	113,560	a	113,560		113,560	113,667	303,30
Cat Act Implementation	1000	No	5,335	(5,335)		5,335	0	0	
		2.2.4	(36 P) P)			88035			
EDUCATION AND WELFARE									
Nahawa Playgroup improvements	RDA	Na	16,000	(10,000)	16,000	0	0	0	
HOUSING									
Local Government Energy Efficiency			13,197	(3,300)	0	13,197	9,897	0	9,893
			1.332	100-025					
COMMUNITY AMENITIES			in the second						
Saluting Their Service	Dept Vet Affairs		3,400	0	3,400	0	3,400	0	3,400
Mens Shed Mens Shed	Australia Post		25,000	0	25,000	D	25,000	0	25,000
Mens Shed Mens Shed	Chapman Valley Mens Shed		22,500	0	22,500	0	22,500	0	22,50
Nahawa Centery Improvements	Corporte Sponsorship RDA	No	17,000	(17.000). (22,464).	17,000	0	0	0	
Waste Management Improvement Plan	alm.	140	22,909	40,890	22,464	0	0 40,890	8,178	
Regional Collaboration	NACC	_	5,000	0	0	5,000	5,000	5,000	32,71
Rivers and Wetlands	NACC		5,000	0	0	5,000	5,000	5,000	
Dune Rehabilitation	WA Planning Commission		0	0	0	0	a	2,700	
Bosthorn Spraying			69,000	(69,000)	0	69,000	0	e	
Education Package	NACC		156,000	0	0	156,000	156,000	75,000	81,000
Greenough River Fencing and Reveg Moresby Stage 4	Biodiversity Fund		435,500	0	0	435,500	435,500	0	435,500
Upper Chapman Stage 4			50,000	(50,000)	0	50,000	0	0	
South Coronation Viewing Platform	GPA		22,400	(22,400)		50,000 22,400	0	0	
Declared Species Grant	202		10,000	13,000	0	10,000	23,000	21,845	1,155
0.001278090000000000					1		201000	21,013	3,100
RECREATION AND CULTURE									
Capturing, Connecting and Celebrating	en roaen normaan ne	12010	no solo de la		0.52667		10000000	10,000,000	
the last 100 years	Dept Sustainability	Yes	11,049	0	11,049		11,049	11,049	
Celebrating 100 years of Old Roads Board Building	Dept Sustainability	Var	4150		1.150				
Conservation of Old Roads Board	pepe sustainaninty	Ves	4,150	0	4,150		4.150	4,150	6
Building	Lotterywest	Yes	32,540	(4.950)	32,540		27,590	24,890	2,700
Nanson Museum Arbour Improvements				LANDER			21,570	14,010	6.700
	RDA	No	10,000	(10,000)	10,000		0	0	0
TRANSPORT			1-121-121	MC SOUT	0.02201				0
REGIONAL ROAD GROUP	0.2010	12	20033461						0
Dartmoor Road gravel sheeting Yuna Tenindewa Road	MRWA MRWA	Yes	196,643	0	196,643		196,643	78,657	117,986
COMMODITY ROUTE FUNDING	MRWA	Yes	218,023	0	218,023		218,023	174,418	43,605
East Nabawa Road	MRWA	Yes	140,000	0	140,000		140,000	56,000	84,000
BLACKSPOT FUNDING		167	140,000		140,000		140,000	56,000	84,000
Nabawa Yetna Road	MRWA	Yes	23,533	0	23,533		23,533	14,523	9,010
Chapman Valley Road	MRWA	Yes	25,333	(14,667)	25,333		10,666	0.0000000	10,666
BOADS TO RECOVERY									0
East Bowes Road	Fed Goyt	Yes	174,179	0	174,179		174,179	174,179	Ð
ROYALTIES FOR REGIONS East Bowes Road	Dana Ray Danala unioni	19922	000.000		000000		2022005	212.213	0
DIRECT ROAD GRANT	Dept Reg Development	No	867,365	Ð	867,365		867,365	367,365	500,000
	MRWA	Yes	91,440	0	91,440	91,440	91,440	91,440	
CONOMIC SERVICES	and a set of	12420				-1,770	74.449	71,110	
OTHER PROPERTY & SERVICES									
TOTALS		H	3,577,516	(249,226)	2,317,479	1,351,477	3,328,290	1,546,216	1,787,475

FM Reg 34 (2)(c) Note 9: Cash Backed Reserve

2013-14 Name	Opening Balance	Rudget Intreest Earned	Actual Interest Earned	Studget Transfers In (+)	Actual Transfers	Hindges Tranufers Out (- )	Actual Transfers Out (-)	Referento	Bulget Gooing Balance	Actual VID Gesting Balance
	\$	5	\$	5	\$	5	5		5	\$
Leave	52,646	1,800	943	0	0	0	[12,451]		54,446	41,130
Water Strategy	13,204	400	277	0	0	0	0		13,604	13,481
Computer & Office	12,646	500	308	4,665	4,665	0	0		17,811	17,619
Plant	101,820	5,000	2,139	0	0	110,0001	0	Budget	96,820	103,959
Legal	27,126	840	570	0	0	6	0		27,966	27,696
Unspent	608	0	0	0	0	0	0		608	608
Land Development	134,706	4,500	2,467	-0	0	0	0		119,206	117,173
Roadworks	107,496	5,000	2,259	0	0	0	0		112,496	109,755
Landcare	80,958	1,100	1,795	0	0	150,0643	0	Budget	31,998	82,753
Building	635,838	20,000	13,362	0	0	(117,729)		lladget	538,109	649,200
	1,147,048	39,140	24,120	4,665	4,665	(177,789)	(12,459)		1,013,064	1,163,374



# (2)(c) Note 10: CAPITAL DISPOSALS AND ACQUISITIONS

	Current Budget — This Year —									
Land and Buildings	Full Year Budget	YTD Budget	Actual	Variance (Under)Over						
	\$	\$	\$	\$						
Staff Housing	29,173	14,586	9,500	(5,086)	V					
Admin Office	7,031	0	0	0	1					
Nabawa Cemetery	7,000	0	2,672	2,672						
Yuna Hall ramp	5,000			0	-					
Yuna Community Centre Proposal Conservation works at Old Roads	109,500	85,875	5,723	(80,152)	•					
Board Building	27,590	27,590	30,290	2,700						
Interpretive signage project	2,000	1,660	0	(1.660)	V					
Capital Totals	187,294	129,711	48,185	(81,526)						

Distant and Parameters	Current Budget This Year									
Plant and Equpment	Full Year Budget	YTD Budget	Actual	Variance (Under)Over						
	\$	\$	\$	\$						
4.4 Broadacre Style Cab - Nabawa	303,300	303,300	0	(303,300)	v					
Light Tanker - Yuna	113,560	113,560	113,667	107						
Water Tanker Trailer	110,000	110,000	0	(110,000)	v					
Side Tipper Trailer	90,000	90,000	0	(90,000)	v					
Dual Cab - Works Supervisor	38,500	38,500	0	(38,500)	v					
Capital Totals	655,360	655,360	113,667	(541,693)						

Furniture and Equipment	Current Budget This Year								
Furniture and Equipment	Full Year Budget	YTD Budget	Actual	Variance (Under)Over					
	\$	\$	\$	\$					
ipads for Councillors	0	0	8,721	8,721					
Capital Totals	0	0	8,721	8,721					

Tools and Equipment	Current Budget This Year							
	Full Year Budget	YTD Budget	Actual	Variance (Under)Over				
	\$	\$	\$	s				
Replacement of traffic classifiers	9,000	0	0	0				
Capital Totals	9,000	0	0	0				

Infrastructure Assets Roads	Current Budget								
THIN AS I DECUTE ASSets ROADS	Full Year Budget	CHECK CONTRACTOR CONTRACT		Variance (Under)Over					
	\$	\$	\$	\$					
East Bowes Road	1,979,174	1,768,371	943,392	(824,979)	V				
Dartmoor Road	294,964	0	0	0					
Yuna Tenindewa Road	327,035	327,035	139,543	(187,492)	v				
East Nabawa Road	210,000	210,000	53,377	(156,623)	V				
Eliza Shaw Drive	15,000	15,000	0	(15,000)					
Chapman Valley Road	16,000	0	0	0					
Nabawa Yetna Road	84,815	84,000	69,375	(14,625)	v				
Capital Totals	2,926,988	2,404,406	1,205,687	(1,198,719)					

FM Reg 34

Note 11: LOANS

	Rates	Principal 1 July	New	Inte			cipal ments		ctpål anding	Neir
Particulars	Interest	2013	13/14 Bodget	13/14 Budget	YID Actual	13/14 Budget	YTD Actual	13/14 Budget	YTD Actual	of Expiry
VIOLOGIA MARTIN	96		\$	\$	\$	\$	5	5	5	and story a
Recreation and Culture									-	
Loan 89 - U/grade Community Centre & Stadium	5.99	62,536		4,512	2,640	8,243	6,545	54,293	55,991	2020/21
Transport	-									
Loan 92 - Plant	5.45	65,788		3,790	0	65,788	43,267	0	22,522	2013/14
Transport			_							-
Loan 93 - Plant	5,36	146,870		7,121	3,896	71,493	71,493	75,377	75,377	2014/15
Transport										-
Loan 95 - Plant	5,46	63,234		3,012	2,132	19,941	18,237	43,293	44,997	2015/16
Transport										
Loan 96 - Plant			151,500	0	0	0	0	160,000	151,500	2018/19
Community Amenities										
Loan 94 - Buller Study	5.87	43,499	-	2,305	0	21,120	10,408	22,379	33,091	2014/15
		381,927	151,500	20,740	8,669	186,585	149,950	355,342	383,477	

# FM Reg 34

# (2)(c) Note 12: TRUST FUND

Funds held at balance date over which the Shire has no control and which are not included in this statement are as follows:

Description	Opening Balance 1-jul-13	Amount Received	Amount Paid	Closing Balance 30-jun-14
	S	\$	\$	\$
Bonds - Hall Hire		(2,000)	1,500	(500)
Nomination Deposits		(480)	480	0
Building Commission		(8,178)	6,412	(1,766)
CTF Levy		(15,223)	11,587	(3,636)
Yuna Swimming Pool Subsidy		0	0	0
Sale of Land		0	0	0
Social Club	(901.00)	(2,130)	159	(2,873)
Refundable Deposit		(100)	100	0
Contribution from Sub-divider	(168,218.00)	(565,815)	66,902	(667,131)
Post Office Deposit Income	(760.00)	(180)	0	(940)
Engineering Bond		0	0	0
Engineering Bond	(10,000.00)	0	0	(10,000)
Unclaimed Monies	(930.00)	930	0	(0)
Standpipe Card Bond Income	(100.00)	0	0	(100)
Wokarena Height Development	(6,138.00)	0	0	(6,138)
Bonds - Council Houses	(1,920.00)	0	1,920	0
	(188,967)	(593,176)	89,060	(693,084)



Amount Raised from Rates

#### SHIRE OF CHAPMAN VALLEY STATEMENT OF FINANCIAL ACTIVITY For the Period 1st July 2013 to 30th April 2014

Т

T

Т

ſ

OPERATING Operating Expenses (Applications)	licites	13/14 ACTUAL (YTD) 30-Apr-14 \$	13/14 BUDGET (YTD) 30-Apr-14 \$	13/14 BUDGET (Full Year) 30-Jun-14 S	12/13 ACTUAL (Full Year) 30-Jun-14 \$	Variance Actual YTD as % of Budget YTD %
General Purpose Funding	*	145.254	180,920	233.785	221.557	19.71%
Governance		252.869	305,559	415.126	CONTRACTOR OF THE OWNER	
Law, Order, Public Safety		141,210	120,165	141,290	446,618	17.24%
Education		629	1,050	the second se	165,206	-17.51%
Health		14,755	21,360	1,276	2.127	40.09%
Housing		28.661	30,290	25,664	21,904	30.92%
Community Amenities		852,010	896,960	36,375	13,152	5.38%
Recreation and Culture		310,885		1,150,470	1,192,447	5.01%
Transport			387,000	464,862	401,623	19.67%
Economic Services		1,143,942	1,392,170	1,669,707	3,117,121	17.83%
		142,572	155,610	186,783	191,286	8.38%
Other Property and Services	2	68,631 3,101,421	16,383 3,507,467	44,037	75,648	-318.92%
Operating Revenues (Sources)	3	0.000.0000	1-10-10-10-1		storotopo	
General Purpose Funding	3	(378,610)	(359,498)	(470,561)	(837,066)	-5.32%
Governance		(10,740)	(7,046)	(10,527)	(55,991)	-52.42%
Law, Order, Public Safety	_	(151,302)	(29,230)	(451,960)	(138.093)	-417.63%
Education		(7,140)	(7,100)	(7,100)	(6,948)	Contractory
Health		(7,177)	(4,000)	(4,820)	(5,862)	-79.43%
Housing		(221,632)	(22.917)	(25,517)	(24,565)	-867.11%
Community Amenities		(726,722)	(366,316)	(520,636)	(706,399)	-98.39%
Recreation and Culture		(109,174)	(111,338)	(125,069)	(2,045,514)	1.94%
Fransport	3	(1,004,372)	(1,768,045)	(1,769,615)	(2.208,158)	43,19%
Scanomic Services		(26,776)	(4,920)	(21,650)	(110,558)	-444.23%
Other Property and Services		(46,277)	(57,470)	(68,961)	(196,139)	
		(2,689,931)	(2,737,880)	(3,476,416)	(6,335,294)	A DESCRIPTION OF THE PARTY OF T
ADJUSTMENT FOR NON CASH ITEMS						
Depreciation on Assets		880,173	796,129	1,061,505	1,157,518	
Loss from revaluation					830,541	1
Movement in Deferred Pensioners (Non Current)		+		+	(2,025)	
Movement in Employee Benefits (Non Current)		+3	)¥.		96,315	
Movement in Excess Rates	-					
Recognition of Assets due to change in regulation				4	(1,951,850)	
Profit)/Loss on Asset Disposals	- 1	(198,163)			41,578	
CAPITAL EXPENDITURE & REVENUE		682,011	796,129	1,061,509	172,077	
Purchase Land held for Resale	- 1					
Purchase Land and Buildings		48,186	129.711	187,294	20.7720	
Purchase Infrastructure Assets - Roads		1,205.687	2,404,406	2,926,988	63,773	
Purchase Intrastructure Assets - Footpaths		1,600,007	12,404,400	2,020,000	The Rest Property lies and t	
Purchase Plant and Equipment		113.667	655,360	655.360	47,990	
Purchase Furniture and Equipment		8,721	035,300	600,360	and the second se	
Purchase Tools & Equipment	-	0,721			4,245	
furchase Parks & Infrastructure	-			9,000	3,747	
	-	1000 4020	-	-	-	
Proceeds from Disposal of Assets		(323,437)	(372,424)	(372,425)	(56,013)	
Repayment of Debentures	-	149,950	178,351	186,585	168,367	
Proceeds from New Debentures		(151,500)	(160,000)	(160,000)	+	
Transfers to Reserves (Restricted Assets)		28,787	32,854	43,805	90,284	
Transfers from Reserves (Restricted Assets)		(12,459)	(133,342)	(177,789)	(191,120)	
DD Not Demont Assess have D.C	an 1	1,067,600	2,734,916	3,298,819	1,841,657	
DD Net Current Assets July 1 B/Fwd	1	(1,085,018)	(1,085,019)	(1,085,019)	(375,166)	
ESS Net Current Assets Year to Date	1	(2,361,287)	(29,641)	(29,641)	(1,085,018)	07

Page 1

2.073,348

1,652,997

2.074,890

1,892,828



# NOTE 1 NET CURRENT ASSETS

		30 April 2014	Not	Actu 30 April		Actu 30 June	
CURR	ENT ASSETS		-	5		\$	
CURR	Cash at bank	and on hand					
	6011	Petty Cash		700		700	
	7000	Investments		2,219,558		700	
	6000					1,071,770	
	9000	Cash at Bank		69,811	0.000 0.00	127,589	7200.02
	Reserves				2,290,069		1,200,05
	Reserves 6131	Leave Reserve Account		15 120		000000000000000000000000000000000000000	
				41,130		52,646	
	6141	Plant Reserve Account		353553			
	6151	Water Reserve Account		13,481		13,204	
	6181	Office & Equipment Reserve Account		17,619		12,646	
	6191	Light Vehicle Reserve Account		103,960		101,821	
	6201	Unspent Grants Reserve Account		608		608	
	6211	Logal Reserve Account		27,697		27,127	
	6511	Land Development Reserve Account		117,174		114,706	
	6571	Landcare Reserve Account		82,753		80,958	
	6521	Roadworks Reserve Account		109,754		107,495	
	6551	Building Reserve Account		649,200	1,163,376	635.838	1.147.04
		and a second second		040,000	1,100,070	035,636	1,147,04
	Tax Accounts						
	6611	Gst Asset Account - (Ca)		10,756			
	6711				10 710	Sec. Sec.	20112-0
		Net Tax Account (Ca)		(16)	10,740	64,345	64,34
	Sundry Debto					Auto Auto Inc.	
	6101	Sundry Debtors		44,378		99,564	
	6150	Esi Control Account (CI)		3,396		2,414	
	0193	Excess Rales (Ca)		(35,305)		0	
	6061	Sundry Debtors Rates Legal Fees		5,993		6,293	
	6041	Dell Pen Rates Intrest Debtors					
	7501	Sundry Debtors - Rubbish Collection		8,196		5,908	
	6081	Sundry Debtors - Rates		125,220		78,172	
	0122	Allowable Pensioner Rebates (Ca)				10,172	
	Vice	Anowable Pensioner Rebailes (Ca)		10,276			100.00
	Stock on Hand				162,154		192,35
				0.000	1000000		
	6111	Stock On Hand		10.600	10,600	10.600	10,600
	Prepayments	22 U.121					
	6021	Prepaid Expenses					
		Total Current Assets			3,636,939		2,614,40
	CURRENT LIAE						
	Creditors and	Accruals					
	6130	Sundry Creditors	3	(21,544)		(310,704)	
	7640	Payroll Creditors		4.885/6510/576		27.0200.23M	
	6031	Esi Pension Rebate(Cl)		469			
	6510	Esi Levied (CI)		(4,824)		564	
	6110	Interfund Transfers (CI)		(alone)		004	
	6220	Accrued Salaries & Wages (CI)				and the second sec	
	6140					(66,744)	
		Interest Accrued (CI)			10000	(6,773)	
	6200	Acc Expenditure.			(25,899)		(383,65)
	Tax Accounts			1043424			
	6600	Gst Liability Account - (CI)		(58,735)		1,320	
	6900	Payg Liability Account		(27,643)			
	6800	Fbt Liability Account					
	6700	Withholding Tax Control Account (CI)			(86,377)		1,320
	<b>Current Provis</b>	ion for Annual Leave/LSL	7		- Annotationale	-	
	1608	(CI) Prov For Annual Leave		(126,377)		(126,377)	
	1609	(CI) Prov'N For Ls Leave		(130,114)	(256,491)		1955 40
		st Bearing Liabilities (Loans)		(100,114)	1200,421)	(130,114)	(256,49)
	1610	(CI) Loan Liability		(36,635)	(36,635)	(186,585)	(186,585
		Total Current Liabilities			(405,403)		(825,414
		NET CURRENT ASSETS			3,231,536		1,788,990

Page 2

		est Bearing Liabilities (Loans)	2				
322	1610	(CI) Lean Liability	2	36,635	36,635	186,585	186,585
Con		f Employee Liability not required to be Funded		a service and a			
	1608	(CI) Prov For Annual Leave		126,377		126,377	
	1609	(CI) Prov/N For Ls Leave	1	130,114	256,491	130,114	256,491
		Total to be added			293,126		443,076
LESS: Cas	h at Bank	Restricted (Reserves)					
	6131	Leave Reserve Account		(41,130)		(52,646)	
	6141	Plant Reserve Account					
	6151	Water Reserve Account		(13,481)		(13,204)	
	6181	Office & Equipment Reserve Account		(17,619)		(12,646)	
	6191	Light Vehicle Reserve Account		(103,960)		(101.821)	
	6571	Landcare Reserve Account		(82,753)		(80,958)	
	6201	Unspent Grants Reserve Account		(608)		(608)	
	6211	Legal Reserve Account		(27,697)		(27,127)	
	6511	Land Development Reserve Account		(117,174)		(114,706)	
	6521	Roadworks Reserve Account		(109,754)		(107,495)	
	6551	Building Reserve Account		(649,200)	(1,163,376)	(635,638)	(1,147,048
ESS: Adju	ustment fo	r Trust Transactions within Muni					
	1400	Trust Cash At Bank					
	117	Trust Accounts					
ESS Con	mitted Ca	ish (Unspent Capital Grants)					
	6170	Committed Expenditure					
	6210	Unspent Grant Funds					
		Total to be deducted	1	0.0			
		NET CURRENT ASSET POSITION		-	2,361,287	3 <u>-</u>	1,085,018
				=	210011207		1,005,010

Page 3



# SHIRE OF CHAPMAN VALLEY DETAIL OF FINANCIAL ACTIVITY

For the Period 1st July 2013 to 30th April 2014

r

	Notes	(YTD) 30-Apr-14 \$	(YTD) 30-Apr-14 \$	(Full Year) 30-Jun-14 §	12/13 ACTUAL (Full Year) 30-Jun-14 \$	* Denote Variano < \$10,00
	AL PURPOSE FUNDING					
	Revenue					
120200	ating Expenses (Applications)					
	Rates - Legal Expenses	1,553	5,000	6,000	5,973	
	Rates Stationary/Postage	0	1,880	2,259	1,734	
	Valuation Expenses	3,840	5,290	23,000	7,748	_
	Sundry Expenses	180	2,330	2,800	2,991	
2033	Rates - Other Costs.	280	1,420	1,710	0	
4732	Prior Period Write Offs.	0	0	0	.0	
0352	Rates - Administration Allocatic 1	139,400	163,340	196,016	203,112	*
		145,254	179,260	231,785	221,557	
10.7.85.0	ating Revenues (Sources)					
	Rates Written Off	0	0	0	0	_
	Legal Fees Gst Free	0	0	0	(3,981)	
	Ex Gratia Rates	(7,573)	(6,310)	(7,575)	(7,078)	
0113	Interest - Overdue Rates	(10,107)	(7,500)	(9,000)	(10,523)	
0123	Interest - Instalment Payments	(5,328)	(4,080)	(4,900)	(4,927)	
0133	Interest - Deferred Rates	0	0	0	(102)	
	Administration Charges	(3,472)	(2,330)	(2,800)	(2,828)	
0183	Account Enquiry Charges	(3,970)	(2,530)	(3,040)	(3,040)	
		(31,951)	(22,830)	(27,415)	(32,478)	
Other	General Purpose Income					
Opera	ating Expenses (Applications)					
9992	Interest & O/Draft Fees	0	1,660	2,000	0	
		0	1,660	2,000	0	
Opera	ating Revenues (Sources)		· · · · · · · · · · · · · · · · · · ·			
0201	Legal Reserve Income	(570)	(700)	(840)	(838)	
0204	Land Development Reserve Incom	(2,467)	(3,750)	(4,500)	(4,682)	
0205	Building Reserve Income	(13,362)	(16,660)	(20,000)	(20,149)	
0206	Roadworks Reserve Income	(2,259)	(4,160)	(5,000)	(5,024)	
0233	Grants Commission - Road Fundir	(172,386)	(173,310)	(231,081)	(469,287)	
0253	Grants Commission - Equalisation	(116,775)	(119,868)	(159,825)	(270,716)	
0263	Royalties For Regions	0	0	0	0	
0000	Leave Reserve Income	(943)	(1,500)	(1,800)	(1,840)	
0203	Unspent Grants Reserve Income	0	(410)	(500)	(4,155)	
	A. S. P. AND. Mon. Sci. Mon. Sci. E. 195 Mon. Hold Sci. B. Science Structure of the Active science of the sc	1000	(330)	(400)	(408)	
0215	Water Strategy Reserve Income	(277)			14 4000	
0215	Water Strategy Reserve Income Landcare Reserve Income	(277) (1,795)	(910)	(1,100)	(1,129)	
0215 0223 0506		and the second se	(910) (410)	(1,100) (500)	(1,129) (521)	
0215 0223 0506	Landcare Reserve Income Office & Equipment Reserve Incon	(1,795)			and the second se	
0215 0223 0506 0243	Landcare Reserve Income Office & Equipment Reserve Incom Light Vehicle Reserve Income	(1,795) (308)	(410)	(500)	(521)	
0215 0223 0506 0243 0273	Landcare Reserve Income Office & Equipment Reserve Incom Light Vehicle Reserve Income Interest Received - Reserve Accou	(1,795) (308) (2,139)	(410) (4,160)	(500) (5.000)	(521) (5,205)	*
0215 0223 0506 0243 0273 0283 0453	Landcare Reserve Income Office & Equipment Reserve Incom Light Vehicle Reserve Income Interest Received - Reserve Accou	(1,795) (308) (2,139) 0	(410) (4,160) 0	(500) (5,000) 0	(521) (5,205) (5,036)	*

# Notes:

1

2

Administration costs are below budget, it will follow that allocations across the programs are below budget.

More than expected municipal interest received for the year than budgeted.

#### Page 4



For the Period 1st July 2013 to 30th April 2014

	Notes	13/14 ACTUAL (YTD) 30-Apr-14	13/14 BUDGET (YTD) 30-Apr-14 S	13/14 BUDGET (Full Year) 30-Jun-14 S	12/13 ACTUAL (Full Year) 30-Jun-14	* Denotes Variance < \$10,000
OVER	NANCE					
ember	S					
Opera	ating Expenses					
0112	Election & Poll Expenses.	9,660	10,400	12,500	0	
0182	Subscriptions & Memberships Exp	15,895	16,430	16,430	21,452	
0192	Members Conference & Training E	16,898	14,997	19,996	8,109	
0202	Members Insurance Expense	12,161	12,165	12,165	11,777	
0212	Donations & Gifts	8,860	9,830	11,800	1,792	
0232	Consultancy & Legal Expenses	414	4,170	5,000	3,905	
0242	Members Sitting Fees.	3,376	0	33,052	16,590	
0252	Members Renumeration Expenses	1,795	0	20,000	14,068	
0262	President & Deputy Allowances.	2,472	0	15,625	12,592	
0272	Council Chambers Repairs & Mair	75	2,110	2,189	301	
0332	Furniture & Equipment	0	830	1,000	0	
0412	Chambers Extension - Loan 87 - Ir	(9)	0	0	397	
0442	Members Administration Alloc: 1	149,454	175,110	210,137	217,761	
0462	Meeting & Refreshments Expense	11,074	20,830	25,000	24,489	
1822	Accounting & Audit Expenses	18,815	27,600	27,600	46,270	
3112	Rangers Expenses Allocation	1,674	1,790	2,153	2,833	
7202	Members Depreciation	20	390	479	1,016	
	A STATE AND AND A STATE AND A STATE	252,636	296,652	415,126	383,353	
Opera	ting Revenues					
1213	Governance Income	0	(410)	(500)	(518)	
	ing the state of the state of the state of the	0	(410)	(500)	(518)	
Captia	al Expenditure			0.04000		
3594	Principal Repayment - Loan 87	0	0	0	14,572	
		0	0	0	14,572	
Capita	al Revenues					
7145	Loan Funds Received	0	0	0	0	
	in an annual an an ann an ann an an ann an an ann an a	0	0	0	0	
	13 <b>-</b> 14 <u>-</u>	252,636	296,242	414,626	397,406	
Notes	an 15					

1

Total administration costs are currently below budget which flows through to the allocation in various programs



For the Period 1st July 2013 to 30th April 2014

	Notes	13/14 ACTUAL (YTD) 30-Apr-14 \$	13/14 BUDGET (YTD) 30-Apr-14 \$	13/14 BUDGET (Full Year) 30-Jun-14 \$	12/13 ACTUAL (Full Year) 30-Jun-14 \$	* Denoter Variance < \$10,000
dminis	stration General					
Open	ating Expenses					
0222	Fringe Benefits Tax 1	0	15,000	20,000	18,244	*
0282	Administration Sgc 9%	38,143	38,210	45,850	46,536	
0292	Admin Salaries Expense 2	390,892	431,850	518,222	529,195	*
0312	Admin - Max 3% Council Addition	6,121	6,280	7,542	9,721	
0294	Admin Staff Housing Allowance	14,202	12,500	15,000	14,997	
0362	Acc Annual Leave - Admin.	0	0	0	3,391	
0372	Admin Workers Compensation Ex	12,688	13,000	13,000	24,538	
0402	Insurance Expense	3,004	2,750	3,304	9,246	
0422	Office Gardens Expenses	15,277	24,030	28,869	20,016	n
0432	Admin Building Operations	21,882	21,180	25,446	34,839	
0472	Office Expenses - General	7,520	11,960	14,360	10,786	
0473	Admin Building Repairs & Mainten	2,015	9,060	10,900	2,285	
0482	Office Telephone & Internet Exper	14,378	16,550	19,870	17,539	
0492	Advertising Expenses	7,910	7,500	9,000	8,654	
0502	Computer Hardware Service & Re	19,149	22,630	27,176	20,620	
0512	Furniture & Equipment - (Expense	528	6,660	8,000	460	
0522	Freight & Postage Expense	1,974	3,750	4,500	4,064	
0542	Printing & Stationary Expense	24,032	29,460	35,360	31,430	
0552	Motor Vehicle Expenses	26,208	29,410	35,300	32,740	
0562	Administation LsI Expense	0	0	0	31,385	4
1412	Strategic Plan.	0	4,160	5,000	130,000	
0592	Admin Allocated To Programs 2	(797,940)	(935,010)	(1,122,009)	(1,162,633)	*
0622	Uniform Expense	2,182	3,330	4,000	2,122	
0632	Staff Training And Recruitmen 1	17,144	32,080	38,500	19,992	*
0662	Public Liability Insurance	19,062	19,062	19,062	11,366	
0682	Consultancy Fees 1	51,285	82,500	99,000	40,797	*
0692	Forward Capital Works Plan	0	0	0	0	6
0702	Bank Fees & Charges	3,518	4,160	5,000	9,688	5
0712	Occupational Health & Safety	6,240	5,830	7,000	3,051	
0722	Accounting Software Operating Ex	32,062	32,395	32,395	24,564	£
1042	Staff Housing Allocation	0	0	0	9,056	-
7002	Admin Depreciation	58,181	56,480	67,778	98,622	
8002	Loss On Sale Of Assets.	0	0	0	3,095	
		233	8,907	0	63,266	



For the Period 1st July 2013 to 30th April 2014

		13/14 ACTUAL (YTD)	13/14 BUDGET (YTD)	13/14 BUDGET (Full Year)	12/13 ACTUAL (Full Year)	* Denote: Variance
	Notes	30-Apr-14	30-Apr-14	30-Jun-14	30-Jun-14	< \$10,000
		\$	\$	s	\$	5
Opera	ating Revenues					
0383	Minor Income Received - Other Ge	(644)	(410)	(500)	(38,550)	8
1233	Insurance Recoup	0	-	0	(7,365)	1
1243	Lsl Reimbursement	0		0	(6,143)	
0384	Property Leasing Income	0		0	0	š
0553	Grant Income - Admin	0	2	(3,299)	0	
0563	Reimb Telephone Expenses	(97)		0	0	
0573	Reimbursements & Contributions	(9,999)	(6,226)	(6,228)	(3,415)	
0623	Reimb Corporate Uniform.	0	0	0	0	
		(10,740)	(6.636)	(10,027)	(55,473)	
	al Expenses				<b>FF AA1</b>	
0394	Purchases - Admin Vehicles (P&E	0	÷	0	55,934	
0560	Ricip Round 3 Grant - Water Stora	0	0	0	0	
0564	Building Improvements (L&B)	0	÷	7,031	2,699	
0364	Office Furniture & Equipment (F&E	0	0	0	0	
0574	Furniture & Equipment (F&E)	8,721		0	4,245	
4730	Unspent Grants Account - Transfe	0	0	0	0	
4750	Leave Reserve - Transfer To	943	1,500	1,800	1,840	
4770	Office & Equipment Reserve - Tra	308	410	500	521	
4780	Transfer To Light Vehicle Reserve	2,139	4,160	5,000	(61,738)	
		12,112	6,070	14,331	3,502	
	al Revenues	A.C. 1904-044			2.00 Million 22	
0371	T/F From Office Eq Reserv	4,665	4,665	4,665	0	
0405	Proceeds From Disposal Of Asset	0	0	0	0	
0505	Proceeds From Sale Of Plant & Ed	0	0	0	0	
0361	T/F From Lt Vehicle Reser	0	0	0	0	
		0	0	0	0	
0381	Tfr From Restricted Cash	0				
	Tfr From Restricted Cash Tfr From Leave Reserve	0	0	0	(6,927)	
				0 4,665	(6,927) (6,927)	
		0	0			_

#### Notes

1 Timing

2

Expenses are below budget provision



187 2410	comprised venicy Forme	Period 1st July 2	U13 to Suth April	2014		
•	Low for Read Life	13/14 ACTUAL (YTD) 30-Apr-14 \$	13/14 BUDGET (YTD) 30-Apr-14 \$	13/14 BUDGET (Full Year) 30-Jun-14 \$	12/13 ACTUAL (Full Year) 30-Jun-14 \$	* Denotes Variance < \$10,000
AW, OR	DER & PUBLIC SAFETY					
ire Pre	vention					
Oper	ating Expenses					
0602	Fire Control - Administration Expen	19,470	22,810	27,378	28,368	
0612	Burnt Fire Truck Income Reserved	0	0	0	0	
0672	Fire Break Inspection Fees	1,341	2,080	2,500	3,502	1
0742	Communication Repairs & Mainter	0	0	0	0	
0752	Fesa - Shire Operating Expenses	(1)	0	0	8,166	
0762	Ranger'S Allocation Expenses	7,411	7,940	9,529	12,539	
	Fire Prevention Enforcement Expe	5,167	5,625	7,500	0	
0832	Esl - Shire Properties.	840	750	900	741	
1722	Brigades Operating Expenses 1	50,138	38,620	42,636	29,123	*
7012	Fire Control Depreciation 2	32,314	9,120	10,947	11,826	. *
1232	Fire Patrol Wages Expenses	0	0	0	0	
0723	Fire Control - Other Charges	0	0	0	0	
8012	Loss On Sale Of Assets.	0	0	0	31,723	
	1/	116,680	86,945	101,390	125,989	
Opera	ating Revenues					
0703	Fines & Penalties	(1,000)	(2,080)	(2,500)	0	
0713	Esl Administration Fees	(4,000)	(3,330)	(4,000)	(4,000)	
	Fesa Grant Income	(28,994)	(22,000)	(26,400)	(23,375)	
0743	Contributions & Reimbursements	0	0	0	(798)	
0883	Fire Prevention Enforcement Incor	0	0	0	0	
		(33,994)	(27,410)	(32,900)	(28,173)	
	Sub-total	82,686	59,535	68,490	97,816	
nimal	Control					
	ating Expenses					
	Animal Control - Admin Expenses	8,937	10,470	12,566	13,022	
	Other Minor Expenditure	0,007	0	0	490	
	Animal Control Expenses	748	5,390	6,475	965	
	Rangers Allocation	3,870	4,140	4,976	6,548	
0001	, and a substantion	13,555	20,000	24.017	21,025	
Opera	ating Revenues	10,000	20,000	24,017	E1,020	
1.000	Impoundment Fees	(165)	(160)	(200)	(220)	
	Dog/Cat Registrations Income	(3,476)	(1,660)	(200)	(2,322)	
	Cat Act Implementation Grant Inco		(1,000)	(2,000)	(2,322)	
	Fines & Penalties	0	0	0	0	_
0000	r maa ar r ondiroo	Ų	0	0	0	



10	Chapman valley Fort	he F	Period 1st July 20	013 to 30th April 3	2014		1
•	" [par the Rotal [fe	Notes	13/14 ACTUAL (YTD) 30-Apr-14 \$	13/14 BUDGET (YTD) 30-Apr-14 \$	13/14 BUDGET (Full Year) 30-Jun-14 \$	12/13 ACTUAL (Full Year) 30-Jun-14 \$	* Denote Variance < \$10,00
Capit	al Expenses		7				
0884	Purchase Plant & Equipment	3	113,667	416,860	416,860	109,158	
	33/2	10	113,667	416,860	416,860	109,158	
Capit	al Revenues						
0915	Capital Grant - Fesa	3[	(113,667)	(416,860)	(416,860)	(107,357)	•
		107	(113,667)	(416,860)	(416,860)	(107,357)	
	Sub-total	2	9,914	18,180	21,817	20,284	
ther La	aw.Order,Public Safety	25					
Opera	ating Expenses	1.12					
0862	Crime Prevention Plan.	[	0	0	0	60	
0902	Rangers Allocation	[	10,705	11,470	13,764	18,112	
0962	Miscell. Expenses - Oth Law Or	de	270	410	500	20	
			10,976	11,880	14,264	18,192	
Opera	ating Revenues				- 00294340	o data da	
0953	Contributions & Reimbursement	ts	0	0	0	0	
0983	Fines & Penalties Levied.		0	0	0	(21)	
			0	0	0	(21)	
Capit	al Expenses	12				1. 1740 C	
0970	Tf To Unspent Grants/Loans Re	S.	0	0	0	0	
		0	0	0	0	0	
	al Revenues						
0971	Tf From Unspent Grants/Loans	Re	0	0	0	0	
	0	-	0	0	0	0	
	Sub-total		10,976	11,880	14,264	18,171	
angers	Expenses						
Opera	ating Expenses			· · · · · · · · · · · · · · · · · · ·			
0872	Rangers Superannuation - Cour	nci	1,482	0	0	1,708	
0892	Rangers Wages Expense		47,594	51,580	61,901	57,784	
0912	Rangers Workers Compensation	n٤	0	0	0	1,534	
0922	Rangers Superannuation Sgc 99	%	4,569	4,480	5,375	5,123	
0932	Conference & Training		0	1,250	1,500	0	
0952	Rangers Expenses Allocated		(54,240)	(58,110)	(69,737)	(91,769)	
0982			594	1,310	1,580	895	
	Tools & Equipment - Low Value	Ļ	0	830	1,000	0	
	Acc Ann Leave - Rangers		0	0	0	2,475	
7232	Depn - Ranger'S Expenses	L	0	0	0	0	
		-	0	1,340	1,619	(0)	
	Sub-total		0	1,340	1,619	(0)	
Tota	al Law, Order & Public Safety	1	103.575	90,935	106,190	136,271	

Notes

1 2

Includes plant recovery costs higher than budgeted Depreciation is higher than expected, non-cash item

4.4 Broadacre Style Cab not yet purchased 3



	Notes	13/14 ACTUAL (YTD) 30-Apr-14 5	13/14 BUDGET (YTD) 30-Apr-14 \$	13/14 BUDGET (Full Year) 30-Jun-14 S	12/13 ACTUAL (Full Year) 30-Jun-14 Ş	* Denotes Variance < \$10,000
EDUCA Pre-Sch						
	ating Expenses					
112351312	Pre-School Repairs & Maintenance	629	970	1,176	2,127	
	Lot 19 - Family Day Care	0.0	0	0	0	
	Pre-School Depreciation	0	0	0	0	
		629	970	1,176	2,127	
Opera	ating Revenues				2,121	
	Rental Income Lot 19 Family Day	0	0	0	0	
	Grant Income - Pre School	0	0	0	0	
0963	Contr. & Reim.(Pre-Schl)	0	0	0	0	
0993	Lease/Rental Income - Pre-School	(7,149)	(7,100)	(7,100)	(6,948)	
		(7,149)	(7,100)	(7,100)	(6,948)	
Capit	al Expenditure	(M. 10-16)		1.10000	1.	
0994	Capital Exp Land & Bldgs.	0	0	0	0	
		0	0	0	0	
	Sub-total	(6,520)	(6,130)	(5,924)	(4,820)	
Other E	ducation					
Opera	ating Expenses					
0972	Other Schools Expenditure.	0	80	100	0	
		0	80	100	0	
	Sub-total	0	80	100	0	
	Total Education	(6,520)	(6,050)	(5,824)	(4.820)	

Notes



r

For the Period 1st July 2013 to 30th April 2014

	Notes	13/14 ACTUAL (YTD) 30-Apr-14 \$	13/14 BUDGET (YTD) 30-Apr-14 S	13/14 BUDGET (Full Year) 30-Jun-14 \$	12/13 ACTUAL (Full Year) 30-Jun-14 \$	* Denote: Variance < \$10,000
HEALTH						
Materna	I And Infant Health		_			
Opera	ating Expenses					
1032	Infant Health Clinic Contribution.	0	0	0	0	
		0	0	0	0	li -
	Sub-total	0	0	0	0	
Health I	nsp And Administration					
Opera	nting Expenses					
1292	Health Expenses General	3,204	3,790	4,553	4,816	
1282	Pool Inspections Expense	1,098	1,170	1,412	1,858	
1402	Health Expenses - Admin Allocatio	10,453	12,240	14,699	15,230	Ĩ
1552	Group Scheme Inspections	0	0	0	0	
		14,755	17,200	20,664	21,904	
Opera	ting Revenues					
1383	Swimming Pool Inspection Fees	(1,122)	(830)	(1,000)	(1,011)	
1573	Health Septic Fees	(2,763)	(1,250)	(1,500)	(2,157)	
1583	Health Administration Fees	(2,938)	(1,660)	(2,000)	(2,373)	
1393	Licences Income Received - Cara	(354)	(260)	(320)	(320)	1
	1	(7,177)	(4,000)	(4,820)	(5,862)	
	Sub-total	7,578	13,200	15,844	16,042	
Other He	ealth					
Opera	ting Expenses			C		
1812	Donations.	0	4,160	5,000	0	
		0	4,160	5,000	0	
	Sub-total	0	4,160	5,000	0	
Preventa	ative Services - Pest Control					
Opera	ting Expenses					
1502	Mosquito Eradication.	0	0	0	0	2
		0	0	0	0	
	Sub-total	0	0	0	0	
	Total Health	7,578	17.360	20,844	16,042	



**Total Housing** 

Notes

#### SHIRE OF CHAPMAN VALLEY DETAIL OF FINANCIAL ACTIVITY For the Period 1st July 2013 to 30th April 2014

	Notes	13/14 ACTUAL (YTD) 30-Apr-14 \$	13/14 BUDGET (YTD) 30-Apr-14 §	13/14 BUDGET (Full Year) 30-Jun-14 \$	12/13 ACTUAL (Full Year) 30-Jun-14 \$	* Denotes Variance < \$10,000
IOUSIN	Construction of the second sec				v	
ouncil	Staff					
Open	ating Expenses					
2302	Staff Housing - Admin Allocation	8,219	9,630	11,559	11,887	_
2402	Staff Housing Allocation	0	0	0	(42,684)	
2422	Rangers Allocation Expenses	3,678	3,940	4,729	6,223	
2522	Staff Housing Repairs & Maintena	10,555	8,330	10,000	27,113	
2532	Staff Housing Insurance.	2,227	1,890	2,268	0	
7172	Staff Housing Depreciation	2,492	2,280	2,746	2,992	
		27,171	26,070	31,302	5,530	
Opera	ating Revenues				2.24040.585	
2543	Rental Income - Staff Housing	(4,900)	(5,220)	(6,260)	(5,200)	
2533	Ins Claims Staff Housing	0	0	0	0	
2563	Staff Housing Income	(11,909)	(9,897)	(9,897)	125	
8023	Profit On Sale Of Asset.	0	0	0	0	
	•••••••••••••••••••••••••••••••••••••••	(16,809)	(15,117)	(16,157)	(5,075)	
Capit	al Expenses					
2544	Capital Expenditure - Housing (L&	9,500	14,586	29,173	10,939	
2550	Building Reserve - Transfer To	13,362	16,660	20,000	3,899	
	•	22,862	31,246	49,173	14,838	
Capit	al Income					
2555	Building Reserve - Transfer From	0	0	(17,729)	(4,245)	
0805	Proceeds From Disposal Of Asset	(307,425)	(307,424)	(307,425)	0	
		(307,425)	(307,424)	(325,154)	(4,245)	
	Sub-total	(274,200)	(265,225)	(260,836)	11,047	
ther H	ousing				- Strickers	
Contraction of the	ating Expenses					
1000000	Repairs & Maintenance - Non Emp	0	2,130	2.560	4,866	
	Housing Other Depreciation	1,491	2,090	2.513		
0.000	1919 STAND IN #105 STATE TO BE TO BE STATE STATE	1,491	4,220	5.073		
Opera	ating Revenue	32.55		5,570	, joint	
- 33 TO 97	Rental Income - Non Employee He	(9,555)	(7,800)	(9.360)	(17,256)	
4713	그는 것은 것에서 이렇게 아버지 않는 것이 아버지 않는 것이 없다.	(449)	(1,000)	(0,000)	(2,234)	
100.00	Profit On Sale Of Asset.	(194,820)	0	0	(2,204)	
		(204,824)	(7,800)	(9,360)	(19,490)	
	Sub-total -	(manipes)	(1,000)	[0,000]	[10,400]	

Page 12

(821)



	In the Road life	13/14 ACTUAL (YTD) 30-Apr-14 \$	13/14 BUDGET (YTD) 30-Apr-14 \$	13/14 BUDGET (Full Year) 30-Jun-14 \$	12/13 ACTUAL (Full Year) 30-Jun-14 \$	* Denoter Variance < \$10,000
	INITY AMENITIES Resource Management			1		
TO CLOWNER.	ating Expenses					
	State Nrm Grant Expenditure	0	0	0	99,248	
	Nrmo Expenses	0			103,858	
		0	0	-	203,106	
Oper	ating Revenues	· · · · · ·			200,000	
- 12 3, 5 3	Nrmo Salary Income.	0	0	0	(64,250)	
	State Nrm Community Grant	0	0		- Canada and	2
	Profit/Loss On Sale	(3,343)	0		0	
2019.00	01-0601 mener recordences	(3,343)	0		(179,165)	
Capit	al Expenses	1.1.1. T.			1000000000	
1616013	Reserve Account - Transfer To	0	0	0	0	
2044	Capital Expenditure - Plant & Equi		0	0	0	
	Principal Repaid - Nrm	0	0		0	
		0	0	0	0	
Capit	al Revenues				15	
	Proceeds From Disposal Of Asset	(16,013)	0	.0	0	
	10 - 13 11	(16,013)	0	0	0	
		(19,355)	0	0	23,941	
anitati	on-Household Refuse					
Opera	ating Expenses					
- 200230	Domestic Rubbish Collection E 3	53,395	101,331	135,000	126,513	
1772	Sanitation Household Refuse Dep	3,338	3,060	3,679	4,008	
1792	Refuse Site Repairs & Mainter 1	8,307	34,450	41,351	8,735	
2502	Domestic Rubbish - Admin Expense	20,507	24.030	28.837	29,968	
		85,548	162,871	208,867	169,225	
Opera	ating Revenues					
1903	Domestic Rubbish Collection Fees	(75,900)	(72,900)	(72,900)	(53,500)	
1904	Additional Domestic Rubbish Colle	(10,125)	(10.330)	(10.350)	(10,157)	
2003	Contributions & Reimbursements	0	0	0	0	
		(86,025)	(83,230)	(83.250)	(63,657)	
Capit	al Expenditure					
	Rubbish Depot - Capital Expenses	0	0	0	0	
Capit	al Income					
10.0011	Rubbish Depot Capital Income Re	0	0	0	0	
	Sub-total	(177)	79,641	125,617	105 500	8
	Od0-total	(477)	79,041	125,017	105,568	



	Notes	13/14 ACTUAL (YTD) 30-Apr-14 \$	13/14 BUDGET (YTD) 30-Apr-14 \$	13/14 BUDGET (Full Year) 30-Jun-14 \$	12/13 ACTUAL (Full Year) 30-Jun-14 \$	* Denote Varianci < \$10,00
	anitation					
	ating Expenses					
1872	Street Rubbish Collection Expense	247	260	318	418	
1882	Parks & Gardens Rubbish Collecti	9,088	14,370	17,287	10,625	
1892	Waste Management Facility In 2	4,200	20,446	40,890	0	•
1912	Refuse Collection Expenses	2,595	4,160	5,000	0	
1922	Depn - Other Sanitation	0	0	0	0	
		16,131	39,236	63,495	11.043	<i>u</i> /====
	ating Revenues	×				
1883	Waste Management Facility In 2	(8,178)	(20,446)	(40,890)	0	
		(8,178)	(20,446)	(40,890)	0	
	al Expenses					
1884	Plant & Equipment Expenditure	0	0	0	0	
	842700304 W	0	0	0	0	
	Sub-total	7,953	18,790	22,605	11,043	
otecti	on Of Environment					5.1
Opera	ating Expenses					
1902	Grant Expenditure - Other 2	12,724	105,124	210,249	70,548	*
1942	Nacc (Other) Grants Expenditure	13,150	8,330	10,000	0	
2002	Project Managment Fees	0	0	0	3,800	4
2022	Landcare Expenditure 2	8,911	41,660	50,000	28,480	
2040	Dolby Creek Expenditure	5,966	0	0	106,610	
2042	Declared Species Group Expe 4	14,669	75,060	75,060	42,625	
2072	Rangers Allocation	631	670	812	1,068	
2301	Nacc Baiting Expenses	0	0	0	74,839	
2312	Sundry Expenses (P Of E)	581	0	0	0	
2922	Admin Alloc - Prot Enviro	0	0	0	0	5
		56,632	230,844	346,121	327,970	
Opera	ating Revenues					
2134	Interest Received		0	0	(9)	
2103	Envirofund Grant Income	0	0	0	0	
2203	Grant Income - Other 2	(75,000)	(95,700)	(191,400)	(59,273)	*
2213	Declared Species Grant Income	(21,845)	(23,000)	(23,000)	(41,553)	
2033	Nacc (Other) Grants Income.	(12,700)	(10,000)	(10,000)	(171,458)	
2923	Dolby Creek Management Plan Inc	(6,001)	0	0	0	4
2933	Sundry Income (P Of E)	(4,229)	0	0	0	1
		(119,775)	(128,700)	(224,400)	(272,293)	
	al Expenses					
2034	Plant & Equipment Purchase	0	0	0	4,632	
2080	Transfer To Landcare Reserve	1,795	910	1,100	51,198	
22. 16		1,795	910	1,100	55,830	
10.23 Bits 1	al Revenues					
2055	Transfer From Landcare Resei 4	0	(50,060)	(50,060)	(4,500)	*
	0.5.1.1.1	0	(50,060)	(50,060)	(4,500)	
12220000	Sub-total	(61,349)	52,994	72,761	107,007	
Notes						

2 Timing 3

Costs are below budget provision due to supplier invoicing error

4 Reserve transfer is for the declared species group expenditure and it is not yet required.



For the Period 1st July 2013 to 30th April 2014

					1	1	
		Notes	13/14 ACTUAL (YTD) 30-Apr-14 \$	13/14 BUDGET (YTD) 30-Apr-14 \$	13/14 BUDGET (Full Year) 30-Jun-14 \$	12/13 ACTUAL (Full Year) 30-Jun-14 \$	* Denotes Variance < \$10,000
wn P	lanning & Reg Development						
Oper	ating Expenses						
0162	Provision For LsI		0	0	0	12,631	
0942	Town Planning Depreciation		9,305	13,260	15,920	17,368	
2102	Workers Compensation Insurance		3,296	2,810	3,374	3,067	
2112	Salary Expense	4	147,678	162,050	194,455	173,944	*
2122	Superannuation - Council Maximum Of 3%		2,649	2,570	3,084	3,028	
2132	Superannuation - Sgc 9%		13,832	11,090	13,303	15,512	
2142	Interest Expense - Loan 94 - Buller River		1,034	1,920	2,305	3,401	1.0
2152	Fringe Benefit Tax		0	0	0	0	
2162	Acc Annual Leave - T/Plan		0	0	0	7,550	-
2182	Other Employee Expenses		5,039	5,650	6,800	4,298	-
2202	Town Planners Expenses		1,590	3,320	4,000	4,064	
2222	Motor Vehicle Expenses		6,203	6,660	8,000	6,977	
2232	Legal Expenses - Town Planners		8,299	8,330	10,000	11,545	
2242	Engineering Expenses		9,920	12,500	15,000	13,404	
2252	Advertising Expenses		9,005	8,330	10,000	1,491	C
2262	Local Answers Project		0	0	0	0	1500
3012	Admin Allocation Expenses		53,063	62,180	74,616	77,315	
3022	Staff Housing Allocation		0	0	0	3,137	-
7032	Strategic Planning Projects.		0	0	0	35,784	
7042	Local Planning Strat. Review		0	0	0	0	
7052	Surveying & Land Expenses	5	20,291	33,330	40,000	18,229	
7062	Reimbusements	2	272,727	0	0	0	•
7072	Planning Projects - Expenses	1	126,142	54,999	55,000	60,188	•
			690,074	388,999	455,857	472,933	
Opera	ating Revenues						
0163	Town Planning Projects - Income	2	(316,727)	(34,740)	(41,696)	(38,159)	*
0343	Contr & Reim Gst Free	1	(114,829)	0	0	0	*
2153	Profit On Sale Of Assets		0	0	0	(1,773)	
3603	Municipal Inventory Heritage Places	1	0	0	0	0	
2233	Town Planning Fees Income - Gst Free	ļ	(32,133)	(26,670)	(32,000)	(20,526)	
2243	Outsourced Planning Fees - Other Lgs	3	(42,137)	(45,000)	(45,000)	(44,668)	-
1123		- 64					

- 2253 Town Planning Statutory Fees Gst
- 2263 Town Planning Fees Income Gst Inc
- 9003 Planning Projects Income

(42,137) (45,000) (45,000)(44,668)0 0 0 (765) (1,500) (1, 191)(1, 250)(1,725) 0 0 0 (41,696) (507,017) (107,660) (120,196) (149,312)



For the Period 1st July 2013 to 30th April 2014

	Notes	13/14 ACTUAL (YTD) 30-Apr-14 \$	13/14 BUDGET (YTD) 30-Apr-14 \$	13/14 BUDGET (Full Year) 30-Jun-14 \$	12/13 ACTUAL (Full Year) 30-Jun-14 \$	* Denote Variance < \$10,000
Capit	al Expenses					
2294	Principal Repayments - Loan 94 - Buller River	10,408	17,600	21,120	19,933	
2274	Capital Expenditure - Plant & Equipment	0	0	0	44,058	
2284	Furniture & Equipment - Capital Expenses	0	0	0	0	
4742	T/F To Water Strat Reserve	0	0	0	0	
4801	Transfer To Land Development Reserve	2,467	3,750	4,500	4,682	
4820	Legal Reserve - Transfer To	570	700	840	838	
		13,445	22,050	26,460	69,512	
Capit	al Revenues					
0705	Disposal / Loan Funds	0	0	0	0	
4810	Land Development Reserve - Transfer From	0	0	0	(36,917)	
0905	Proceeds From Disposal Of Assets	0	0	0	0	
4745	T/F From Lt Vehicle Reser	0	0	0	0	
		0	0	0	(36,917)	1
Notes	Sub-total	196,501	303,389	362,121	356,215	
<b>Opera</b> 3102	ommunity Amenities ating Expenses Cemetery Expenses Community Development Expenses 3	1,968	4,330	5,204	4,511	*
3212	Other Community Amenities Depreciation	1,659	1,180	1,426	1,588	
		3,627	75,010	76,130	8,171	
Opera	1 #					
3103	Various Grants Received	0	0	0	(3,414)	
3633	Grant - Community Development 3	0	(25,450)	(50,900)	(36,807)	•
3113	Cemetery Income Received	(2,385)	(830)	(1,000)	(1,500)	
		(2,385)	(26,280)	(51,900)	(41,721)	1
Capita	al Expenses					3
2414	Land & Buildings - Community Development	0	0	0	28,220	
2415	Capital Expenditure Nabawa Cemetery (P&O)	2,672	0	7,000	10,405	3
		2,672	0	7,000	38,625	Ş
Capita	al Revenues	_				
3071	Unspent Grants Reserve Income	0	0	0	(252)	(
		0	0	0	(252)	
	Sub-total	3,914	48,730	31,230	4,822	
	Total Community Amenities	127,187	503,544	614,334	608,597	
Notes						
1 Notes	Accounts offset each other and are transferred to tr	181				
20	Accounts offset each other and are transferred to a					

2 Accounts offset each other and are transferred to trust

3 Mens Shed Project not commenced

4 Town planning salaries below budget as higher duty payments not required as Northampton contract complete

5 Timing



	Notes	13/14 ACTUAL (YTD) 30-Apr-14 \$	13/14 BUDGET (YTD) 30-Apr-14 \$	13/14 BUDGET (Full Year) 30-Jun-14 S	12/13 ACTUAL (Full Year) 30-Jun-14 \$	* Denote: Variance < \$10,000
and the second se	ATION & CULTURE Halls.Civic Centres					
1000 ANY 100						
83333430	ating Expenses Public Halls Depreciation	297	070	007		
	Public Halls & Showgrounds Expe	19.505	270	327	356	
2722	지 않는 것 같은 것 이 것 수 있는 것 같은 것 같이 있었다. 또한 것 같		25,870	31,103	22,923	*
10.00	전 집에 앉아 같이 있는 것 같은 것을 알려야 한 것 같아요. 말을 했다.	38,311	54,440	65,362	40,436	
1000000	Loan 89 Interest - Nabawa Stadiur	2,640	3,750	4,512	3,958	
3202	Public Halls Admin Allocation	15,879	18,600	22,330	23,136	
0	ation Barran	76,632	102,930	123,633	90,810	
12.000.000	ating Revenues		10.01	(400)		
	Yuna Hall Hire Income Received	0	(80)	(100)	(59)	
	Showground/Halls Income Receive	(1,451)	(820)	(990)	(1,064)	
	Tf To Uspent Grants/Loans Res.	0	0	0	0	_
2683	Contr. & Reim. Public Hall	0	0	0	(1,436)	
12000		(1,451)	(900)	(1,090)	(2,559)	
30.30 B.C.	al Expenses					
	Capital Exp Land & Blgds 2	5,723	85,875	114,500	0	
4925	Principal Repayment - Loan 89	6,545	6,860	8,243	6,167	
100000		12,268	92,735	122,743	6,167	
	al Revenues					
1	Loan Funds Received.	0	0	0	0	
7371	T/F From Unspent Grants/Loans F	0	0	0	0	
	12/12/10/07 2010	0	0	0	0	
	Sub-total	87,449	194,765	245,286	94,418	
	ing Areas And Beaches					
	ating Expenses					
	Coronation Beach Expenses	22,912	28,590	34,369	40,331	
	Beaches Depreciation	7,038	6,460	7,756	8,451	_
3302	Swimming Pool Admin Allocations	15,959	18,700	22,440	23,252	
•	-	45,909	53,750	64,565	72,034	
	ating Revenues		Calls Talks and			_
	Coronation Beach Camping Fees	(57,065)	(58,330)	(70,000)	(68,155)	-
3444	Fig Tree Camping Fees	(5,451)	(5,580)	(6,700)	(6,683)	
		(62,516)	(63,910)	(76,700)	(74,838)	
- 3533533	al Expenses					
	Capital Exp Land & Build	0	0	0	0	
7074	Capital Exp Plant & Equipment	0	0	0	0	
		0	0	0	0	
	Sub-total	(16,607)	(10,160)	(12,135)	(2,804)	

1

Savings relates to overhead allocations only

2

No effect on budget if Yuna Hall proposal does not fully expend budget as it is funded from reserve transfer



For the Period 1st July 2013 to 30th April 2014

	Notes	13/14 ACTUAL (YTD) 30-Apr-14 \$	13/14 BUDGET (YTD) 30-Apr-14 \$	13/14 BUDGET (Full Year) 30-Jun-14 \$	12/13 ACTUAL (Full Year) 30-Jun-14 \$	* Denotes Variance < \$10,000
ther R	ecreation And Sport		(			
Oper	ating Expenses					
1462	Mower Repairs & Maintenance	4,169	5,580	6,706	7,206	
1472	Yuna Oval Expenses	556	1,200	1,450	861	
1482	Sporting Clubs Expenses	52,762	62,610	75,194	49,030	
2642	Parks, Gardens Expense	19,900	29,630	35,649	31,225	
2702	Indoor Complex Expense	4,888	5,780	6,961	8,184	
2712	Tennis Clubs Expenses	3,525	4,150	5,000	7,882	
2752	Nabawa - Sport Complex Expense	5,023	9,420	11,319	12,503	
2772	Minor Gardening Equipment.	0	0	0	46	
2782	Insurance Plant & Equipment	0	0	0	0	
3442	Rec & Sport Admin Allocations	31,758	37,210	44,655	46,273	
7022	Parks & Gardens Depreciation	13,202	14,570	17,487	21,176	
7092	Other Rec & Sports Depreciation	4,555	3,370	4,049	4,412	
0	alles Bauanas	140,337	173,520	208,471	188,798	
	ating Revenues	(1.005)	10 7 101			_
	Sports Club Hire Income	(4,095)	(3,740)	(4,490)	(4,095)	
	Facility & Equipment Hire Income Interest - Ssl Reimbursed	0	0	0	0	
2007		0	0	0	0	
20022	Grants & Other Income Received	0	0	0	(10,458)	
2813	Golf Course And Showgrounds As	0	0	0	(1,951,850)	
Capit	al Expenses	(4,095)	(3,740)	(4,490)	(1,966,403)	
1304		0	0	0	12,504	
2834		0	0	0	4,734	
3414		0	0	0		_
2854	Tools & Equipment - Capital Exper	0	0	0	0	
	Tfr To Resticted Cash Reserve	0	0	0	0	_
		0	0	0	17,238	
Capit	al Revenues					
7285	Tfr From Restricted Cash	0	0	0	0	
1305	Proceeds From Sale Of Plant & Ed	0	0	0	0	
		0	0	0	0	
	Sub-total	136,242	169,780	203,981	(1.760,367)	

Notes



r

For the Period 1st July 2013 to 30th April 2014

	Notes	13/14 ACTUAL (YTD) 30-Apr-14 \$	13/14 BUDGET (YTD) 30-Apr-14 \$	13/14 BUDGET (Full Year) 30-Jun-14 \$	12/13 ACTUAL (Full Year) 30-Jun-14 S	* Denotes Variance < \$10,000
Librarie						
2902	Library Expense	874	5,500	6,600	3,217	
2912	Honorarium Yuna Librarian	500	830	1,000	1,000	
3582	Libaries Admin Allocations	22,342	26,170	31,415	32,554	1
6922	Libraries Depreciation	47	160	196	214	
		23,763	32,660	39,211	36,985	
Oper	ating Revenues					
2983	Reimbursements & Contrib.	0	0	0	(1,714)	
	NUMBER OF THE OWNER OF THE OWNER OF THE OWNER	0	0	0	(1,714)	
Capit	al Expenses					
3684	Captial Exp Land & Buildings	0	0	0	0	
		0	0	0	0	
	Sub-total	23,763	32,660	39,211	35,272	
ther C	ulture					
Oper	ating Expenses					
3602	Historical Roads Board Building Ex	3,321	6,490	7,790	9,191	
3626	Museum & Clarrie Milne Collection	2,530	2,080	2,500	0	
3662	Community Heritage Programs	15,224	12,660	15,199	0	
3652	Other Culture Depreciation	3,170	2,910	3,493	3,806	
		24,245	24,140	28,982	12,997	-
Opera	ating Revenues					
3445	Grant Funding Received	(40,089)	(42,788)	(42,789)	0	
3623	Reimbursements & Contributions	(1,023)	0	0	0	
		(41,112)	(42,788)	(42,789)	0	
Capit	al Expenses					
3604	Capital Exp Land & Blgds	30,290	27,590	27,590	0	
3605	Historical Signage - Nanson (L&B)	0	1,660	2,000	0	
3606	Land & Buildings	0	0	0	0	
3607	Post & Rail Fencing - Nanson (R4	0	0	0	0	
3634	Equipment Purchases	0	0	0	0	
	980-980-93 - 972 - 984	30,290	29,250	29,590	0	
	Sub-total	13,423	10,602	15,783	12,997	
	Total Recreation & Culture	244,270	397,647	492,126	(1,620,485)	
	A DEPENDENT OF				and the second se	

Notes



For the Period 1st July 2013 to 30th April 2014

	Notes	13/14 ACTUAL (YTD) 30-Apr-14 \$	13/14 BUDGET (YTD) 30-Apr-14 \$	13/14 BUDGET (Full Year) 30-Jun-14 S	12/13 ACTUAL (Full Year) 30-Jun-14 \$	* Denotes Variance < \$10,000
ANSI	PORT					
	Sts,Rds,Bridges,Depots			6		
	ating Expenses					
3702	Road Construction - Admin Allocat	45,163	52,920	63,505	65,805	
		45,163	52,920	63,505	65,805	
Oper	ating Revenues					
3133	Income Received - Cons. Sts	0	0	0	(13,075)	
3173	Mw Regional Road Funding 2	(309,075)	(554,666)	(554,666)	(112,400)	*
3154	Main Roads - Black Spot Fund 2	(14,524)	(34,199)	(34,199)	(151,242)	
3183	R4R Grant Income 1	(367,365)	(867,365)	(867,365)	(1,099,901)	*
3193	R2R (Construction) Income	(174,179)	(174,179)	(174,179)	(300,000)	
3223	Midwest Regional Road Group	0	0	0	0	
		(865,143)	(1,630,409)	(1,630,409)	(1,676,617)	
Capit	al Expenses					
3124	Roads To Recovery (R2R) Expend	0	0	0	0	
3125	Royalties For Regions (R4R) E 1	943,392	1,649,280	1,979,174	925,874	•
3126	Regional Road Group (Rrg) E> 2	192,920	656,126	831,999	195,764	•
3184	Council Funded Roadworks E> 5	0	15,000	15,000	107	
3144	Parkfalls Streetscape Expense	0	0	0	19.039	
	Footpath Construction.	0	0	0	4,710	
3234	Blackspot Program Expenditur 2	69,376	84,000	100,815	245,337	
4840	Transfer To Roadworks Reserve	2,259	4,160	5,000	5,024	
3170	Tf To Unspent Grants/Loans Res.	0	0	0	332,428	
		1,207,946	2,408,566	2,931,988	1,728,284	1
Capit	al Revenue				and the second se	
0.022.52	T/F Fr Unspent Grants/Loans Res	0	0	0	(332,000)	
	Tfr From Roadworks Reserve	0	0	0	(55,338)	
000000		0	0	0	(387,338)	
	Sub-total	387,966	831,077	1,365,084	(269,866)	



For the Period 1st July 2013 to 30th April 2014

	13/14 ACTUAL (YTD)	13/14 BUDGET (YTD)	13/14 BUDGET (Full Year)	12/13 ACTUAL (Full Year)	* Denotes Variance
Notes	30-Apr-14	30-Apr-14	30-Jun-14	30-Apr-14	< \$10,000
2	\$	\$	\$	\$	

# TRANSPORT

# Mtce Sts.Rds,Bridges,Depots

Operating Expenses

	Sub-total	906,267	1,133,344	1,385,015	2,428,979	
	_	0	0	0	6,776	
264	Capital Exp Depot Construction.	0	0	0	6,776	
274	Improvements To Depot.	0	0	0	0	
apit	al Expenditure					
		(123,007)	(123,000)	(123,000)	(519,309)	
393	Hudson Resources - Dartmoor Ro	(38,367) (129,807)	(38,366) (129,806)	(129,806)	(84,625)	-
393	Grant Specific Funding - Main Roa Hudson Resources - Dartmoor Ro	(38,367)	(38,366)	(38,366)	(332,000)	
383	이 방법 및 영향 방송 방송 등 방송 방송의 가격을 받았어야 했다	0	0	0	0	_
803	Contributions - Flood Damage.	0	0	0	0	
163	Grant Funding Received	(0)	0	0	(18,182)	
153	Other General Income	(91,440)	(91,440)	(91,440)	(84,502)	_
123	R2R (Maintenance) Income Mrwa Direct Grant.	0	0	0	0	_
16.50	ating Revenues	a				_
		1,036,074	1,263,150	1,514,821	2,941,511	
912	Roads Depreciation 4	607,130	536,250	643,511	701,146	- 15
812	Loss On Revaluation	0	0	0	830,541	
802	Road Maintenance Admin Allocatio	49,233	57,690	69,230	71,734	
3562	-	0	0	0	0	_
3542		4,902	4,900	4,901	11	_
3532	Street Trees	2,800	5,830	7,000	0	
3522	Depot Building Depreciation	2,563	1,830	2,198	2,617	_
3512		7,374	7,980	9,585	9,190	_
3502	Depot Maintenance	20,379	18,370	22,048	35,257	
3392	Maintenance-Bridges	0	0	0	332,000	
3382		0	0	0	0	
3372		341,694	630,300	756,348	959,014	*

#### Notes

1

CLGF funding has reduced by \$500,000 so there will be a corresponding reduction in capital expenditure

2 Timing

Currently under budget and expected savings 3 4

Depreciation above budget - non-cash item

5 Project not yet commenced



		Notes	13/14 ACTUAL (YTD) 30-Apr-14 \$	13/14 BUDGET (YTD) 30-Apr-14 \$	13/14 BUDGET (Full Year) 30-Jun-14 S	12/13 ACTUAL (Full Year) 30-Jun-14 \$	* Denote Variance < \$10,000
ad Pl	ant Purchases						
Open	ating Expenses		di				
3580	Interest Expense - Loan 92	- 11	1,147	3,150	3,790	4,318	
3572	Interest Expense - Loan 93		3,896	5,930	7,121	9,504	
3576	Interest Expense - Loan 95		2,525	2,500	3,012	4,006	
1212	Acc. Interest- Transport		0	0	0	0	
3642	Loss On Sale Assets.		0	0	0	11,519	
			7,569	11,580	13,923	29,348	
Opera	ating Revenues					10000	15
3543	Profit On Sale Of Assets		0	0	0	(2,986)	
			0	0	0	(2,986)	
Capit	al Expenses						
3554	Plant & Equipment Purchases	2	0	238,500	238,500	21,301	*
3584	Tools & Other Equipment.		0	0	0	3,747	
4740	Light Vehicle - Income Funds From F	les	0	0	0	0	1
3581	Principal Repayments - Loan 92	1	43,267	65,788	65,788	41,001	
3574	Principal Repayment - Loan 93		71,493	71,493	71,493	67,810	1
3577	Principal Repayments - Loan 95		18,237	16,610	19,941	18,884	
7570	Tf To Unspent Grants/Loans Res.		0	0	0	0	
6225		- 1	0	0	0		6
			132,997	392,391	395,722	152,743	
Capit	al Revenues	65					
7135	Loan Funds Rec'D.	1	(151,500)	0	(160,000)	0	*
3561	T/F From PI Reserve-Plant	2	0	(10,000)	(10,000)	0	*
3575	Proceeds From Sale Of Plant & Equi	2	0	(65,000)	(65,000)	0	*
			(151,500)	(75,000)	(235,000)	0	*
					and the second s		

1 Timing

2

Timing - purchases not yet made and therefore reserve transfer not yet required



r

	Notes	13/14 ACTUAL (YTD) 30-Apr-14 \$	13/14 BUDGET (YTD) 30-Apr-14 \$	13/14 BUDGET (Full Year) 30-Jun-14 \$	12/13 ACTUAL (Full Year) 30-Jun-14 \$	* Denote: Variance < \$10,000
raffic (	Control					
Opera	ating Expenses					
4102	Traffic Admin Allocation	51,308	60,120	72,147	74,757	
4572	Traffic Control Expense	0	0	0	0	
6502	Vehicle Examination Expense	3,829	3,990	4,811	5,410	
6512	Licensing Online Expense	0	0	0	8	
7542	Licensing Transactions - Out	0	0	0	0	
7572	Traffic Counters Expense	0	410	500	281	
		55,136	64,520	77,458	80,457	
Opera	ating Revenues		]			
7513	Licensing Commission Income	(5,470)	(5,000)	(6,000)	(5,810)	
7523	Vehicle Examination Fees Receive	(3,952)	(2,830)	(3,400)	(3,437)	
7533	Licensing Transactions - In	0	0	0	0	
7543	Contr. & Reim. (Traffic)	0	0	0	0	
		(9,422)	(7,830)	(9,400)	(9,247)	
Capit	al Expenses					
S 2235222	Capital Exp Tools & Equip.	0	4,500	9,000	0	
		0	4,500	9,000	0	
Captia	al Income					
7685	Proceeds From Disposal Of Asset	0	0	0	0	
		0	0	0	0	
	Sub-total	45,714	61,190	77,058	71,210	
	Total Transport	1,329.013	2,350,082	2,992,802	2,409,427	



	Notes	13/14 ACTUAL (YTD) 30-Apr-14 \$	13/14 BUDGET (YTD) 30-Apr-14 \$	13/14 BUDGET (Full Year) 30-Jun-14 \$	12/13 ACTUAL (Full Year) 30-Jun-14 \$	* Denoter Variance < \$10,000
	MIC SERVICES					
Rural S	ervices					
Oper	ating Expenses					
4462	Rural Services Admin Allocation	3,591	4,210	5,053	5,232	
6722	Noxious Weeds & Pest Expense	3,054	2,080	2,500	3,455	
Carl		6,645	6,290	7,553	8,687	
1000	al Expenses					-
4404	Capital Exp Plant & Eq.	0	0	0	0	
	Sub-total	6.645	6,290	0	8,687	
ourise	And Area Promotion		0,200	7,000	0,007	
2.61	ating Expenses					
610000	Tourism Signage Expense	0	830	1.000	120	
	Tourism Expense	1,757	3,790	4,559	4,500	
	Promotional Expense	118	1,000	1,200	1,131	
		1,874	5,620	6,759	5,751	
Opera	ating Revenues				-	
	Area Promotion Income.	0	0	0	0	
3973	Contr. & Reim. (Tourism).	0	0	0	(80)	
		0	0	0	(80)	
	Sub-total	1,874	5,620	6,759	5,671	
Building	Control					
Opera	ating Expenses					
4132	Building Surveyor Expenses 1	85,204	74,430	89,340	103,923	
4142	Reimbursement Expenditure	0	0	0	0	
4622	Building Admin Allocation	35,828	41,980	50,381	52,202	
		121,032	116,410	139,721	156,125	
Opera	ating Revenues					
4153	Building Licenses Income	(21,334)	(12,500)	(15,000)	(15,066)	
4163	Builder'S Registration Board Fee	0	(250)	(300)	0	
	Building Commissions Received	(296)	(330)	(400)	(397)	
4173	Ctf Commissions Received	(216)	(120)	(150)	(155)	
Capit	al Expenses	(21,845)	(13,200)	(15,850)	(15,618)	
25	Sub-total	00 197	103 010	100 074	140 507	
	Sub-total	99,187	103,210	123,871	140,507	

# Bu

The amount over budget is the allocation of plant. No cash effect on budget.

### Page 24

## Ordinary Meeting of Council 21 May 2014 – Unconfirmed Minutes



	Notes	13/14 ACTUAL (YTD) 30-Apr-14 \$	13/14 BUDGET (YTD) 30-Apr-14 \$	13/14 BUDGET (Full Year) 30-Jun-14 \$	12/13 ACTUAL (Full Year) 30-Jun-14 \$	* Denotes Variance < \$10,000
ther E	conomic Services			-		
Open	ating Expenses					
4232	Water Supply Stand Pipes Expens	3,749	3,250	3,900	393	
4242	Rehab. Gravel Pits Expense 1	0	15,420	18,500	13,568	*
4252	Purchase Of Stamps.	66	290	350	0	
4272	Other Expenditure	9,205	B,330	10,000	6,763	0
		13,020	27,290	32,750	20,723	
Opera	ating Revenues			· · · · · · · · · · · · · · · · · · ·		
4223	Commission Received Australia P	(3,709)	(2,910)	(3,500)	(3,961)	
4243	Annual Post Office Box Fee	(36)	(910)	(1,100)	(1,118)	
4253	Postage Stamp Income	(112)	(290)	(350)	(387)	
4273	Standpipe Water Income	(169)	(160)	(200)	(179)	
4333	Photocopying Income	(454)	(160)	(200)	(202)	
4764	Grant Funding & Contributions Re	0	0	0	(88,864)	
4913	Shire Reserve Income	(450)	(370)	(450)	(150)	
4923	Contributions	0	0	0	0	
		(4,931)	(4,800)	(5,800)	(94,860)	
Capit	al Expenses					
4274	Plant & Equipment.	0	0	0	119,956	
4760	Water Strategy Reserve - Transfer	277	330	400	408	
	(772)	277	330	400	120,364	
	Sub-total	8,367	22,820	27,350	46,227	
	Total Economic Services	116,073	137,940	165,533	201,092	
Materia			10			

Notes

Timing



For the Period 1st July 2013 to 30th April 2014

	Notes	13/14 ACTUAL (YTD) 30-Apr-14 \$	13/14 BUDGET (YTD) 30-Apr-14 \$	13/14 BUDGET (Full Year) 30-Jun-14 \$	12/13 ACTUAL (Full Year) 30-Jun-14 \$	* Denote: Variance < \$10,000
blic \	Works Overheads					
Oper	ating Expenses		3			
0342	Provision For Lsl 1	12,459	0	0	28,333	*
1062	Staff Housing Allocated	0	0	0	30,492	
1362	Acc Sals & Wages W/S Pwo	0	0	0	0	
1372	Acc Sals & Wages-Pwo	0	0	0	0	
4302	Fringe Benefits Tax (Pwo)	0	0	0	0	
4312	Superannuation - Max 3% Works	5,544	3,660	4,394	6,412	
4322	Superannuation Scg 9% - Works	4,213	5,180	6,228	6,523	
4332	Superannuation Scg 9% Works St	47,142	44,570	53,492	49,740	
4342	Salary Works Supervisor 4	67,432	54,890	65,871	72,515	
4352	Superannuation Max 3% - Works	1,366	1,750	2,100	2,174	
4372	Public Works Sundry Expense	46,410	38,640	46,400	37,668	
4382	Works Supervisor - Conference A	0	0	0	0	
4392	External Engineering Services 3	10,386	20,830	25,000	12,234	*
4402	Sick Leave 2	6,145	19,560	23,484	16,195	*
4412	Annual Leave 2	54,596	45,980	55,187	34,018	*
4422	Lsl Taken - Pwo	0	0	0	0	
4432	Public Holiday Pay	18,147	19,560	23,484	22,083	
4442	Occupational Health & Safety Exp	4,809	4,160	5,000	1,310	
4452	Protective Uniform/ Minor Workwe	1,600	3,750	4,500	4,452	
4582	Acc Leave (Gang)	0	0	0	16,974	
4612	Acc Annual Leave W/S	0	0	0	(9,277)	
4632	Leave - Other	0	0	0	0	
4642	Performance Based Bonuses	0	0	0	0	
4652	Works Staff Housing Allowance	16,799	21,790	26,155	20,913	
4662	Public Works Expense Recoverab	660	0	0	0	
5202	Public Works Overheads - Admin	66,309	77,690	93,239	96,615	
6782	Workers Compensation Insurance	12,719	10,850	13,031	16,870	
7422	Less Pwo Allocated To W & S	(360,420)	(377,150)	(452,566)	(467,440)	
		16,318	(4,290)	(5,000)	(1,195)	
	Sub-total	16,318	(4,290)	(5,000)	(1,195)	
Notes						
14001000	ating Revenue	200321				
0333	Contr. & Reim. (Pwo).	(810)	0	0	0	
Capit	al Revenue					
10000000	T/F From Leav Reserve-Pwo 1	(12,459)	0	0	0	*

#### Notes

1 Long Service Leave Payout - requires a budget amendment

2 Below budget however it is not a saving as the cost will be allocated elsewhere

- 3 Timing
- 4 Variation in the way salaries are allocated, overall wages have not exceeded budget



		Notes	13/14 ACTUAL (YTD) 30-Apr-14 \$	13/14 BUDGET (YTD) 30-Apr-14 \$	13/14 BUDGET (Full Year) 30-Jun-14 \$	12/13 ACTUAL (Full Year) 30-Jun-14 \$	* Denotes Variance < \$10,000
CONTRACTOR OF TAXABLE PARTY.	PROPERTY & SERVICES	8					
and the second se	epreciation ating Expenses						
	Plant Depreciation	2	133,373	225,000	270.000	275,165	
6890	김 것 것 같은 것 같은 것 같은 것 같은 것 같이 있다.	2	(137,177)		(270,000)	(249,930)	*
	Sub-total	0.074	(3,804)	0	0	25,235	
Private	Works					Contraction of the local division of the loc	
Opera	ating Expenses						
7302	Private Works Expense	1	19,654	39,010	46,840	41,368	
			19,654	39,010	46,840	41,368	
Opera	ating Revenues						
7333	Private Works Income	1	(14,988)	(43,720)	(52,461)	(58,789)	•
4323	Chges - Other		0	0	0	0	
			(14,988)	(43,720)	(52,461)	(58,789)	
	Sub-total		4,666	(4,710)	(5,621)	(17,421)	

# Notes

1
2

Private Works yet to be charged out

Plant depreciation is below budget



	Notes	13/14 ACTUAL (YTD) 30-Apr-14 \$	13/14 BUDGET (YTD) 30-Apr-14 \$	13/14 BUDGET (Full Year) 30-Jun-14 S	12/13 ACTUAL (Full Year) 30-Jun-14 \$	* Denotes Variance < \$10,000
ant O	peration Costs					
Open	ating Expenses					
4472	In House Repairs & Maintenan 2	61,765	17,000	20,420	5,222	*
4482	Tyre Purchase Expense	34,343	41,660	50,000	38,889	
4492	Parts & Outside Repairs Exper 1	140,925	204,050	244,894	222,168	*
4502	Plant Licences Expense	5,467	4,580	5,500	346	
4512	Less Poc Allocated To W & S 3	(561,434)	(661,290)	(793,551)	(696,870)	*
4532	Tools & Consumables	13,577	11,670	14,000	14,059	
4542	Fuel, Oil & Grease 1	226,735	247,698	330,000	288,569	*
4552	Cutting Edges & Tips	10,807	10,830	13,000	10,853	
4602	Training Expense	70	2,500	3,000	1,165	
5112	Plant Operator - Admin Allocation	51,068	59,840	71,809	74,409	
6772	Plant Insurance Expense	43,959	43,125	43,125	42,355	
	Company and a second second	27,280	(18,337)	2,197	1,165	
Opera	ating Revenues		101313-0433	· · · · · · · · · · · · · · · · · · ·		
4503	Sale Of Scrap.	0	(1,250)	(1,500)	(2,913)	
4513	Diesel Fuel Rebate Received 4	(22,729)	(12,500)	(15,000)	(134,437)	•
4983	Income Received	(376)	0	0	0	
		(23,105)	(13,750)	(16,500)	(137,350)	
	Sub-total	4,175	(32,087)	(14,303)	(136,185)	

### Notes

2

3

1 Under budget to date

This will exceed budget however it is only an allocation of overheads, it does not include materials

Allocation is below budget because total costs of plant operating is below budget

4 Revenue exceeds budget



		Notes	13/14 ACTUAL (YTD) 30-Apr-14 \$	13/14 BUDGET (YTD) 30-Apr-14 5	13/14 BUDGET (Full Year) 30-Jun-14 3	12/13 ACTUAL (Full Year) 30-Jun-14 ə	* Denotes Variance < \$10,000
Salaries	And Wages						
Opera	ating Expenses						
4570	Salary & Wages Expense - Admin	1	742,429	726,949	859,122	951,019	•
4580	Salary & Wages Expense - Works	1	614,161	671,850	806,223	675,798	•
4600	Less Salary & Wages Allocated		(1,356,370)	(1,398,799)	(1,665,344)	(1,626,813)	
4562	Rostered Days Off.		0	0	0	0	
	Workers Compensation Paid	2	12,891	0	0	9,641	•
	Less Sals & Wages Reimbursed		0	0	0	0	6
4362	Unallocated Wages	5	0	0	0	0	
Opera	ating Revenues	1					5
4613	Salaries & Wages Reimbursment Re	2	(11,302)	0	0	(582)	*
						9,064	3
	Sub-total Salaries & Wages		1,808		0	9,064	
Unclass	ified						
Opera	ating Expenses						
4002	Loss On Sale Asset.		0	0	0	0	4
5022	Overpayments Refunded.	- 1	7,374	0	0	0	6
			7,374	0	0	0	
Opera	ating Revenues						
5023	Overpayments Received		(7,374)	0	0	0	
				0	0	0	(
			(7,374)	0	0	0	-
	Sub-total Unclassified		0	0	0	0	
	Total Other Property & Services	- 9	9,895	(41,087)	(24,924)	(120,502)	
	GRAND TOTAL		1,479,089	3,312,236	4.282.777	1.411.065	
NOTES	1	- 3					

NOTES

1 2

Wages are below budget

Workers compensation accounts offset each other

estpac	Corporate Card Statement	
		Facility Number
		00018023 20000001
SHIRE OF CHAPMAN VALLEY	n	Payment Due Date
THE SHIRE CLERK	an and the	01 May 2014
ADMINISTRATION	133 S & town (2014) 139	Closing Balance
C/- POST OFFICE	EY-	\$100.90
NABAWA W A WA 6532	L7 13 19 19 19 19 19 19 19 19 19 19 19 19 19	This amount will be swept from a nominated account.

For enquiries please call 1300 650 107 (8am - 8pm, Monday to Friday). Lost or stolen cards service available 24 hours a day, 7 days a week.

Any statement entries for purchases or cash advances made in a foreign currency include the following: (1) the foreign currency transaction amount converted into Australian dollars by the applicable credit card scheme and (2) the Westpac Foreign Transaction Fee (FX Fee), being the applicable Westpac Processing Fee and the applicable Westpac On-Charged Scheme Fee.

Company Name	Number of Cards		Annual % Rate
Shire Of Chapman Valley	2		15.65%
Contact Name	Facility Number		Credit Limit
The Shire Clerk	00018023 20000001		10,000
Statement From Statement To Payment Due De	te Opening Balance	Closing Balance	Available Credit
21 Mar 2014 21 Apr 2014 01 May 2014	78.00	100.90	9,899.10

## Summary of Changes in Your Account Since Last Statement

From Your Opening Balance of	We Deducted Perments and		h	d We Added		To Arrive at Your	Total Past Dus /
	Other Credits	Now purchases	Cash advances	Fees, Interest & Government Charges	Misselianeous Transactions	Closing Balance of	Total Past Due / Overlimit balances
78.00	78.00 -	100.90	0.00	0.00	0.00	100.90	0.00

CSF VP4

Page 1 of 1

Westpac Banking Corporation ABN 33 007 457 141

AGENDA ITEM:	9.2.2
SUBJECT:	DIFFERENTIAL RATES 2014/2015
PROPONENT:	CHIEF EXECUTIVE OFFICER
SITE:	SHIRE OF CHAPMAN VALLEY
FILE REFERENCE:	301.03
PREVIOUS REFERENCE:	
DATE:	21 MAY 2014
AUTHOR:	DIANNE RAYMOND

## **DISCLOSURE OF INTEREST**

Nil

# BACKGROUND

Landgate Valuation Services provides Council with an assessable value for each rateable property within the Shire. The predominant land use determines the method of valuation required for rating purposes. Where the land is used predominantly for rural purposes, the Unimproved Value (UV) of the land applies; and where the land is used predominantly for the non-rural purposes, the Gross Rental Value (GRV) of the land applies. The rateable value is multiplied by the rate in the dollar that Council set to produce the annual rates to be charged to the property. If this value is less than the minimum rate set by Council then the ratepayer will be charged the minimum value.

To streamline rating methods Council adopted a simple process of one rating category for Gross Rental Valued and a differential Unimproved Valuation for rural properties. The Gross Rental Value method of rating does not require Ministerial approval as long as the model complies with the Local Government Act 1995. The unimproved valued properties have a differential UV Oakajee Industrial rating category and a general Unimproved Value Rural category. The differential rating category requires advertising for public consultation prior to budget adoption, and Ministerial approval if the rate in the dollar is more than twice the general unimproved rating category rate in the dollar.

The Local Government Act 1995 s.6.35 (4) allows a minimum rate to be imposed on not more than 50% of the total number of separately rated properties in each category.

### COMMENT

This budget will be deliberated with external factors that in themselves have an impact equivalent to about 5% of rates which does not always account for the general impact of inflation and the cost of doing business. It is in this difficult environment that the current budget is being drafted with an aim to keep the general rate increase to 7%. This is being achieved through organisational review and efficiency measures undertaken.

Revaluations for both methods of rating have been received for 2014/2015 with the Gross Rental Valuation having significant changes in values for 52% of those GRV rated properties. A letter from Landgate Valuation Services outlining a Summary of General Valuations for this valuation update is attached. Valuations for GRV properties were previously assessed in August 2009 effective 1 July 2010 for the 2010/2011 rating year. Unless an interim valuation has been requested for a property since that billing period this value has remained the rateable value for the past four (4) rating cycles. The current valuations received are based on market indicators as at August 2013 as assessed by Landgate Valuation Services. The Unimproved Valuation values have a general increase of 2% on the previous years revaluation. To calculate the rate model for 2014/2015 it has been necessary to adjust the rate in the dollar for both GRV and UV rating categories due to valuation changes prior to calculating the increase.

The 2014/2015 proposed rates budget is compliant with s.6.35 (4) LGA for both Gross Rental and Unimproved Valued properties. As detailed below it is proposed that the Shire will have three (3) rating categories for 2014/2015 with the percentage of minimums below 50% complying with the Act. The rate

model proposal expects to net an increase in rates of \$140,347 bringing the total rates income to \$2.21m.

	Draft Rate Model 2014/2015										
Rating Category	Basis	Rate in \$ 2013/2014	Minimum 2013/2014	Proposed Rate in \$ 2014/2015	Proposed Minimum 2014/2015	Percentage of Properties on Minimums					
GRV	GRV	10.4802	\$ 650.00	7.0175	\$ 516.00	49%					
UV Rural	UV	0.8729	\$ 320.00	0.9153	\$ 325.00	5%					
UV Oakajee	UV	1.8399	\$ 320.00	1.8306	\$ 325.00	0%					

The Draft Rates Model for 2014/2015 has been prepared based on a 7% increase to an adjusted rate in the dollar due to annual and triennial revaluations with the number of properties on minimum complying with Section 6.35 (4) of the Local Government Act 1995.

Rate Revenue 2013/2014	\$ 2,079,392
Proposed 7% increase	\$ 140,347
Proposed Rate Revenue 2014/2015	\$ 2,219,739

# STATUTORY ENVIRONMENT

Local Government Act 1995

•	S.6.32	States that a local government, in order to make up the budget deficiency, is to impose a general rate on rateable land that may be imposed uniformly or differentially.
•	S6.33 (1)	Provides that a local government may impose differential rates based upon characteristic of zoning, predominant land use, whether or not the land is vacant.
•	S6.34	States that a local government cannot without the approval of the Minister yield a general rate that exceeds 100% of the budget deficiency or less than 90% of the budget deficiency.
•	S6.35	States that a local government may impose on any rateable land in its district a minimum payment which is greater than the general rate which would otherwise be payable on that land.
•	S6.35(4)	States that a minimum payment is not to be imposed on more that the prescribed percentage of a) the number of separately rated properties in the district; or b) the number of properties in each category.
•	FMR 5 s.52	States that the percentage prescribed for the purposes of s6.35 (4) is 50%.

# POLICY IMPLICATIONS

Nil

# FINANCIAL IMPLICATIONS

The annual budget identifies how funds will be sourced and allocated in the forthcoming year, and allows for the imposition of rates as an income stream from which services and upcoming projects may be funded. For the 2014/2015 draft Budget it is proposed to raise a total of \$2,219,739 from GRV and UV rateable properties.

# STRATEGIC IMPLICATIONS

Annual Budget 2014/2015

# **VOTING REQUIREMENTS**

Simple Majority

Cr Forrester left Chambers at 10.08am and did not vote

# **COUNCIL RESOLUTION / STAFF RECOMMENDATION**

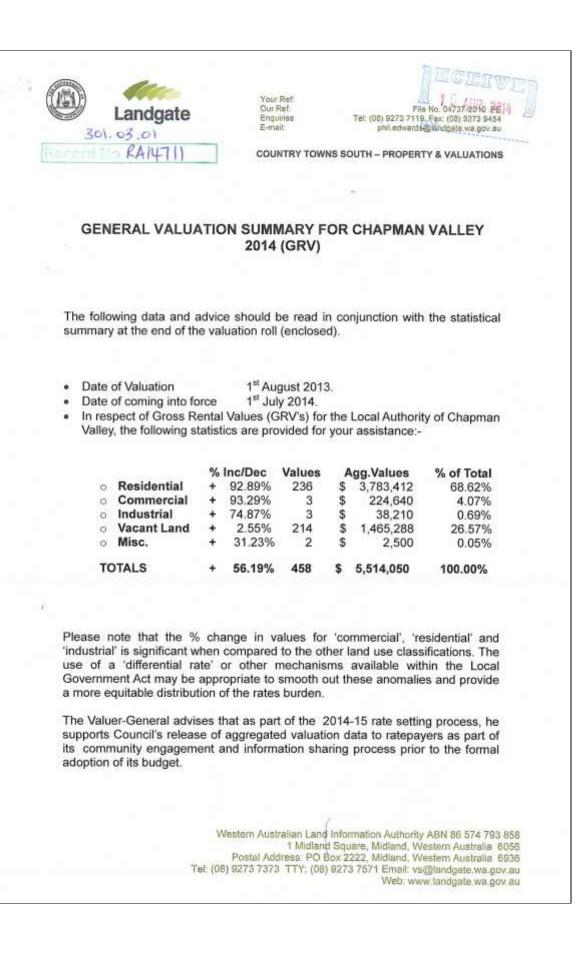
## MOVED: CR FARRELL SECONDED: CR FORRESTER

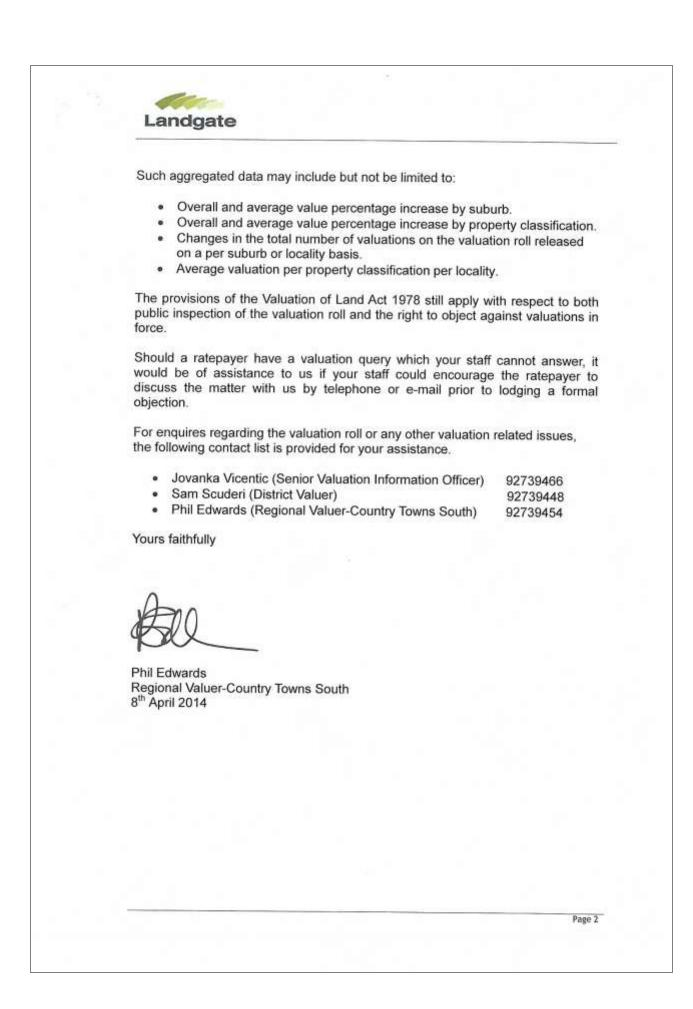
That Council:

- 1 Provides 21 days local public notice, as required by s6.36 (1) of the Local Government Act 1995, of its intention to impose differential general rates for the 2014/2015 financial year as listed below.
- 2 Agrees to staff using the following rates in the dollar and minimum rates as the basis for the preparation of the 2014/2015 Draft Annual Budget.

	Draft Rate Model 2014/2015									
Rating Category	Basis	Rate in \$ 2013/2014	Minimum 2013/2014	Proposed Rate in \$ 2014/2015	Proposed Minimum 2014/2015	Percentage of Properties on Minimums				
GRV	GRV	10.4802	\$ 650.00	7.0175	\$ 516.00	49%				
UV Rural	UV	0.8729	\$ 320.00	0.9153	\$ 325.00	5%				
UV Oakajee	UV	1.8399	\$ 320.00	1.8306	\$ 325.00	0%				

Voting 6/0 CARRIED Minute Reference 05/14-5





BASE MODEL												
Line Code	Total Props	UV Value	GRV Value	Min Amts	UVS	GRV N	Calculated Rates	Props on Min	Concession	Actual Rates to Raise	% Var Exp	% Var LY
1 00	80	2000.00	8330.00						0.00			
2 01	453		5516390.00			5.6593		289		399803.28	27.74	2.8
3 02	419	178105707.00	0.00	320.00	0.8554			20	0.00	1528858.12	0.35	0.33
4.04		9134000.00	20000.00	320.00	1,7108	_	1,7108		0.00	156264.00	0.00	1.45
	-955	187241707	5544720			BAS	0.00	1	0.00	\$ 2,083,925.40	2079392.00	13/1
	955	187241707	5544720			BAS			0.00	\$ 2,083,925.40	2079392.00	13/14
	955 Total Props		5544720 GRV Value		UVS	BAS GRV %	E MODEL + 7%		0.00 Concession		2079392.00	13/14 % Var LY
					UVS		E MODEL + 7%	Props on Min		Actual Rates to Raise	% Var Exp	13/14 %. Var LY
Line Code	Total Props	UV Value	GRV Value				E MODEL + 7% Calculated Rates	Props on Min	Concession 0.00	Actual Rates to Raise 0.00	% Var Exp	% Var LY
Line Code	Total Props 80	UV Value 2000.00	GRV Value 8330.00	Min Amts		GRV %	E MODEL + 7% Calculated Rates 0.00	Props on Min 221	Concession 0.00 0.00	Actual Rates to Raise 0.00	% Var Exp 7.71	% Var LY
Line Code 1 00 2 01	Total Props 80 453	UV Value 2000.00 0.00 178105707.00	GRV Value 8330.00 5516390.00	Min Amts 516.00 325.00		GRV %	E MODEL + 7% Calculated Rates 0.00 387112.74	Props on Min 221	Concession 0.00 0.00	Actual Rates to Raise 0.00 416952.23	% Var Exp 7.71	N. Var LY 7.45

	BASE MODEL + EN												
Line	Code	Total Props	UV Value	GRV Value	Min Amts	UV %	GRV %	Calculated Rates	Props on Min	Concession	Actual Rates to Raise	% Var Exp	% Var LY
1	00	80	2000.00	8330.00			1.5 Acres 1.5	0.00	U	0.00	0.00		-
2	01	453	0.00	5516390.00	516.00		6.5473	383240.23	228	0.00	413937.82	8.01	6.7
- 3	02	419	170105707-00	0.00	325.00	0.9067		1614884.57	20	0.00	1620262.91	0.53	6.3
	04	3	9134000.00	20000.00	325.00	1.8134		165635.95		0.00	165635.95	0.00	0.3

BASE MODEL + S%													
Line	Code	Total Props	UV Value	GRV Value	Min Amts	UV %	GRV %	Calculated Rates	Props on Min	Concession	Actual Rates to Raise	% Var Exp	% Var LY
1	00	80	2000.00	8330.00				0.00		0.00	0.00		
- 1	1 01	45.8	0.00	5516390.00	516.00		6.8772	379373.20	228	0.00	410923.16	8.31	5.9
1	02	419	178105707.00	0.00	325.00	0.8582		1599745.55	20	0.00	1605134.41	0.33	53
1	04	3	9134000.00	20000.00	325.00	1.7968		164074.04		0.00	164074.04	0.00	-0.6

Cr Forrester re-entered Chambers at 10.10am

AGENDA ITEM:	9.2.3					
SUBJECT:	LOCAL GOVERNMENT MASTER LENDING AGREEMENT					
PROPONENT:	CHIEF EXECUTIVE OFFICER					
SITE:	SHIRE OF CHAPMAN VALLEY					
FILE REFERENCE:	304.03					
PREVIOUS REFERENCE:	NIL					
DATE:	21 MAY 2014					
AUTHOR:	DIANNE RAYMOND					

## DISCLOSURE OF INTEREST

Nil

# BACKGROUND

The Local Government Master Lending Agreement (LGMLA) received from the Western Australian Treasury Corporation (WATC) is tabled for Council. The agreement incorporates all existing loan borrowings under the one Common Seal agreement. This removes the need for future borrowing agreements to be executed individually under the Common Seal every time the Shire of Chapman Valley borrow from the WATC. Any future borrowing under the LGMLA will still be subject to WATC's existing credit approval policy and satisfaction of the Local Governments key financial information from a loan application.

# COMMENT

Council currently holds six (6) individual loans with the Western Australian Treasury Corporation which are reported in the Monthly Financial Statements Note 6. An extract is shown below from April 2014 Ordinary Council Meeting detailing current loan commitments. For the LGMLA to be effective the Common Seal is to be affixed and authorising signatories required.

	Rates of	Principal 01/07/2013	New Loans	Interest Repayments		Principal Repayments		Principal Outstanding	Year to	Year
	Interest		13/14	13/14	13/14	13/14	13/14	13/14	Date	of
Particulars			Budget	Budget	Actual	Budget	Actual	Budget	Actual	Expiry
	%		\$	\$	\$	\$	\$	\$	\$	
Recreation and Culture Loan 89 - U/grade Community Centre & Stadium	5.99	62,536		4,512	2,640	8,243	6,545	54,293	55,991	2020/21
Transport Loan 92 - Plant	5.45	65,788		3,790	0	65,788	43,267	0	22,522	2013/14
Transport Loan 93 - Plant	5.36	146,870		7,121	3,896	71,493	71,493	75,377	75,377	2014/15
Transport Loan 95 - Plant	5.46	63,234		3,012	1,916	19,941	16,541	43,293	46,693	2015/16
Transport Loan 96 - Plant			151,500	0	0	0	0	160,000	151,500	2018/19
Community Amenities Loan 94 - Buller Study	5.87	43,499		2,305	0	21,120	10,408	22,379	33,091	2014/15
		381,927	151,500	20,740	8,452	186,585	148,254	355,342	385,173	

# STATUTORY ENVIRONMENT

- The Local Government Act 1995 provides direction in relation to Borrowings through
- Section 6.20 Power to Borrow and
- Section 6.21 Restrictions on Borrowing

## POLICY IMPLICATIONS

Nil

**FINANCIAL IMPLICATIONS** 

Nil

# STRATEGIC IMPLICATIONS

Nil

## VOTING REQUIREMENTS

Simple/Absolute Majority

## COUNCIL RESOLUTION / STAFF RECOMMENDATION

### MOVED: CR FARRELL

SECONDED: CR MALUISH

That Council hereby resolves:

- 1. That the Shire of Chapman Valley enters into a Master Lending Agreement with Western Australian Treasury Corporation as per the document tabled at this meeting.
- To approve the affixation of the Common Seal of the Shire of Chapman Valley to the said Master Lending Agreement in the presence of the President and the Chief Executive Officer each of whom shall sign the document to attest the affixation of the Common Seal thereto; and
- 3. That the Chief Executive Officer, Agent or any one of the Senior Employees of the Shire of Chapman Valley authorised by the Chief Executive Officer from time to time is authorised to sign schedule documents under the Master Lending Agreement and or to give instructions there under on behalf of the Shire of Chapman Valley.

Voting 7/0 CARRIED Minute Reference 05/14-6

AGENDA ITEM:	9.2.4							
	SHIRE OF CHAPMAN VALLEY 2014/15							
SUBJECT:	SCHEDULE OF FEES AND CHARGES							
PROPONENT:	CHIEF EXECUTIVE OFFICER							
SITE:	SHIRE OF CHAPMAN VALLEY							
FILE REFERENCE:	306.00							
PREVIOUS REFERENCE:								
DATE:	21 MAY 2014							
AUTHOR:	DIANNE RAYMOND							

### DISCLOSURE OF INTEREST

Nil

### BACKGROUND

As part of the function of local government and its operations, each year the Council is required, under Section 6.2 of the Local Government Act 1995, to formally adopt its annual financial year budget, to enable the administration to carry out the defined services and programmes and to raise revenue through rates and fees and charges. As part of the preparation for the compilation of the 2014/15 Annual Budget the Draft Proposed Schedule of Fees and Charges for 2014/15 is attached for review and approval to list in the 2014/15 Draft Budget.

## COMMENT

The Australian Bureau of Statistics released its Consumer Price Index data for the March quarter 2014 on 23 April 2014 at 3.1% with forward estimates at a further 2.5%. The majority of changes to the attached fees and charges have been proposed with a general increase of 5%. Where appropriate, the actual cost of providing the service has been used or benchmarking has been undertaken with other local governments. Fees and charges associated with Planning and Building have been increased or remain unchanged as per relevant legislation available to date; however some changes may occur early July and amended prior to budget adoption.

Shire Staff have reviewed the 2013/14 Schedule of Fees and Charges and prepared the attached Draft Proposed 2014/15 Schedule of Fees and Charges.

### STATUTORY ENVIRONMENT

Section 6.16 is the primary piece of legislation under the Local Government Act 1995 that requires fees and charges to be reviewed and adopted as part of the budget process.

### 6.16. Imposition of fees and charges

 A local government may impose\* and recover a fee or charge for any goods or service it provides or proposes to provide, other than a service for which a service charge is imposed.

\* Absolute majority required.

- (2) A fee or charge may be imposed for the following
  - (a) providing the use of, or allowing admission to, any property or facility wholly or partly owned, controlled, managed or maintained by the local government;
  - (b) supplying a service or carrying out work at the request of a person;
  - subject to section 5.94, providing information from local government records;
  - (d) receiving an application for approval, granting an approval, making an inspection and issuing a licence, permit, authorisation or certificate;

- (e) supplying goods;
- (f) such other service as may be prescribed.
- (3) Fees and charges are to be imposed when adopting the annual budget but may be
  - (a) imposed\* during a financial year; and
  - (b) amended\* from time to time during a financial year.

\* Absolute majority required.

# 6.17. Setting the level of fees and charges

- (1) In determining the amount of a fee or charge for a service or for goods a local government is required to take into consideration the following factors
  - (a) the cost to the local government of providing the service or goods;
  - (b) the importance of the service or goods to the community; and
  - (c) the price at which the service or goods could be provided by an alternative provider.
- (2) A higher fee or charge or additional fee or charge may be imposed for an expedited service or supply of goods if it is requested that the service or goods be provided urgently.
- (3) The basis for determining a fee or charge is not to be limited to the cost of providing the service or goods other than a service
  - (a) under section 5.96;
  - (b) under section 6.16(2)(d); or
  - (c) prescribed under section 6.16(2)(f), where the regulation prescribing the service also specifies that such a limit is to apply to the fee or charge for the service.
- (4) Regulations may ----
  - (a) prohibit the imposition of a fee or charge in prescribed circumstances;
- or
- (b) limit the amount of a fee or charge in prescribed circumstances.

# 6.18. Effect of other written laws

- (1) If the amount of a fee or charge for a service or for goods is determined under another written law a local government may not
  - (a) determine an amount that is inconsistent with the amount determined under the other written law; or
  - (b) charge a fee or charge in addition to the amount determined by or under the other written law.
- (2) A local government is not to impose a fee or charge for a service or goods under this Act if the imposition of a fee or charge for the service or goods is prohibited under another written law.

# 6.19. Local government to give notice of fees and charges

If a local government wishes to impose any fees or charges under this Subdivision after the annual budget has been adopted it must, before introducing the fees or charges, give local public notice of —

- (a) its intention to do so; and
- (b) the date from which it is proposed the fees or charges will be imposed.

# POLICY IMPLICATIONS

Shire of Chapman Valley 2014/15 Draft Budget

# FINANCIAL IMPLICATIONS

Shire of Chapman Valley - Schedule of Fees and Charges.

# STRATEGIC IMPLICATIONS

Nil

# **VOTING REQUIREMENTS**

Absolute Majority

# COUNCIL RESOLUTION / STAFF RECOMMENDATION

# MOVED: CR FORRESTER

# SECONDED: CR HUMPHREY

The Fees and Charges as presented to Council are adopted and included into the 2014/2015 Budget in accordance with the requirements of the Local Government Act, 1995.

Voting 7/0 CARRIED Minute Reference 05/14-7

	Fees and Charges			that the
MINISTRATION	Proposed 2014/2015	Adopted 2013/201	4 COMMENT	GST
Account Enguines and Regulations		and the second		
Rales Account Enguiny Only (No Requisitions)	\$ 28	00 \$ 25.0	5 per kit	981
Ontern And Requisitions Account Enguiny (No Rates)			) per kst	081
Fates, Orders And Requisitions Account Enquiry			) per kt	057
Instalment Administration Fee			per instalment 5 Capped by LGA	180
Instainent Interest Orange Penalty Interest On Overdue Rates And Debtors	11		S Capped by LGA	057
Recovery of Distoriour Fees	Cost plus S1		a wather story	100
and the second				_
Postal Boxes at Shire Office Deposit to cover fitting new lock if keys not handed in	5 6	0015 60.0	Per Past Box	1 017
Annual fee for use of box			Per Post Box	007
			Per Capy	Last
Copy of Rate Notice			NAME OF COMPANY	087
Haps	Cost Recov	ery cost recover	y Per Map	- Cli
Tourism Maps of Shire	No Char	pe No charg	a No Charge Required	
Photocopying				
Black and White			per At sheet	-067
Colour			per A4 sheet	067
Eleck and White			per A3 sheet	067
Colour			per K1 sheet	- 067
Council Minutes - Copies	Photocopying Rates as abo	we Photocopying False (as	alinve)	001
lindag				
Plantower (Leather Look with Foil Title)			per bum	.051
Schover Wire Conto			) per Rem. 5 per Rem	- 225
Plants Comb			per nem	007
Listennin				
Laminating A4 per sheat	11 1	10 1 1.5	per item	007
A3 per sheet			par Rem	061
Electural Rolls			per mil	067
	<u>e</u>			1.50
Facsimilius Facso Sent	15 2	30 5 2.3	Minimum Charge	1 987
Fairs Set			Per Sheat	941
	ALC: NOT THE REPORT OF THE REPORT			-
Freedom of Information Charges (as set by FOI Act Regulations 1			-	
Personal Information about the applicant	NoT		e No Charge	-
Application fee (for non personal information)			Per Application	CET CT
Charge for time dealing with application			5 per hour or pro-tate 5 per hour or pro-tate	001
Access time supervised by staff Photocopying staff time			per hour or pro reta	001
Fur Photocopy and the			Der Gody	
Transcribing from tape, film or computer	-		per hour or pro rata	681
Film or computer information	AC	ast At Ca	d cost recovery	Fat
Delivery, packaping and postage	AC		d cost recovery	Plat
Advance deposit required for the estimated charges.	1	5% 29	5 of estimated charges	057
Further advance deposit may be required to new! the				
charges for dealing with the application. For thancially				
disadvantaged applicants with prescribed pensionar				
concession cards. She charge payable may be reduced by 25% at the CEO's decretion.				
second if the second second				
FUSE CHARGES	the second second second second second	Margaret Street		
Domestic Refuse Removal				
Domestic Refuse Removal			per bin per ænnum	067
Additional Bins (Not Compulsion)	5 300	00 5 225.0	per bin per annum	0\$7
Refuse Site Charges (Non Residents)			1	
Lewrickppings and gevenwaste	5 24	00 \$ 22.0	per m3 (Use or Tislier load)	087
Any all household rubbish (deemed to be			per n0 (Us or Tisler kad)	1.00
generated day to day) Buildrupbackyard rubble under 0.4 m3	\$ 29	00 5 28.0	The unit has on upper certi-	967
(approximately 2 wheeturmes)	1 29	00 5 28.0	per n3 (Use or Trailer load)	017
Household of (under 20 litres)			up to 20 litres	
Special Rutal (by prior anangement only)				0.000
Paint containers and medical waste			) per mil for fint mil or less	961
Crayfish offail or similar	\$ 138	00 5 133,0	) per e⊒ for fest ei3 or kes	011
Commercial Rems			There and if the or The Same Same	1.00
General auste			) per m3 (Use or Traitor load) ) per tyre	987
Motor car tyres Truck tyres			pertyle pertyle	021
Tractor tyres			) per tyre	001
Syringe containers - first 7 litres			ter fest 7 litre container	057
- per itre bereafter			) per ibs thersafter	GET
			per m3 (Life or trailor load)	GET

	budget For	Shire of Chapman the Year Ended 3	June 2	015	Chapman Valle	
		Fees and Charges Proposed 2014/2015	LA.	dopted 2013/2014	COMMENT	GST
	TY HIRE					
fail Hire Bond	1	5	525.00 5	500.00	To be placed into Trust Account	GST
- North Street	we Community Centra		- stere L			
	Whole Facility - Main & Lesser Halb, Kitchen & Toileta	1	105,00 3		per use	CET 1
	Main Hall only	5	75.00		per use	9871
	Nither	\$	35.00 1		peruse	130
	Circle Room	\$	35.00 1		per use per use (block booking discount available)	06T
	Fitness/Yoga/Datce Classes, Rehersels (Mein Hall) Chapman Valley Primary School	5	25.00 1	a 2000 no charge		401
-	Leaser Hall	5	No Charge 25.00		ber rite	087
	or Lesser Halt Block Bookings (payable in advance only)	•	40.00 [ 1	2010	ber ne	401
- Near	10 - 20 bookings per wham		20% Discount	20% Decourt	on usual hire charge	1
-	20-40 bookings per annum		25% Discount	25% Discount	on usual hire charge	+
	40 - 60 bookings per annum		30% Discount	30% Discount	on usual hire sharge	+
	> 40 bookings per annum		35% Discount	35% Discount	on usual hire sharge	
	Annual Booking (Up 2 uses per week only)	1	525.00 1	\$ 500.00	per entrum	081
Yune	a Hell	10				1000
	Main & Lesser Halls, Kitchen & Toilets - All Groups	5	68.00 1	\$ 65,00	per use	967
	Main & Lesser Halls, Kitchen & Tollets - Local Community Member	5	42.00 1		Della Provi	. GGT
	Badminton Club	\$	8.00 1	\$ 7.50	per use	957
	Yurus Primary School		No Charge	no charge	no chege	
Furnihare	Hire from Community Centre		AND DRIVEN	111 (C. H. H. H.		
-	Tables	5	6.50	\$ 6.D0	each	957
	Chars	5	0.50			651
-						-
Projector	Hine	1	525.00	100.00	To be Placed into Trust Account	1.087
-	Bond Projectar Him	5	the second se		per day	180
_		4	04.00	. 62.00	per est	1.000
	In Centre Facilities Mall Club - violuties League Fatures and use of change rooms					-
	tille Ceb + Houdes League Patiens and use of change norms use of the function room.	5	1.579.00	s 1,525.00	per ensum	GET
	Life of the function room.	\$	the second se		per al/um	GET
	Net Chite	5			per annum	081
	alton Regional Cricket Board - home and away fatures not				a subsection of the section of the s	1
	lving the Chapman Valley Cricket Team	5	57.00	\$ 55.00	per garrie	0.51
	nis Club Nobiewe and Yuna	1	325.00	\$ 315,00	per annum	GET
Each	mintes CAD	5	12.00	\$ \$1.00	per use	CBT
Gree	prough Western Riding Club - Showgrounds Reserve	\$	338.00	\$ 320.00	per annutt	GGT
Chap	pman Valley Agricultural Society - Showgrounds Reserve	5	330.00	\$ 320.00	per arroum	COT
Who	ske of stadium facilities	\$	125.00	\$ 120,00	per use	GST
Clab	rooms (Upstains area)	5	82.00		per use	661
Ctat	egerooms (1 sectors only)	\$	t6.00		per use	- 687
Kitch	ten (downsteins)	5	21.00	and a second	per use	087
	Letball Courts	4	41.00		per une	-057
Oval	<ol> <li>Klichen, Ckdroom and Changerooms Hire</li> </ol>	5	135.00	\$ 130.00	per use	051
Caravan a	and Camping Feet				Inter-sea -	
	anoing grounds	\$	7.00		Fer Person Per Night	051
0.000		\$	5.00		Pensioner Per Pension Per Night	031
			No Charge No Charge	No Charge No Charge	Shire Residents - must show Access Card	1 (667 (60)
	fal Housing Rental		ine sine pr	the statige		
	dl Rental Charges (\$100 per week from 1 July 2013, \$180 per wee 27 Chapman Valley Rd, Yuna	5	180.00	5 160.00	per seek	1
link 1			104.00		per week	
and the second second			100.00		Part and the second sec	
Lot 2	22 Chapman Valley Rif, Yuna 19 Chapman Valley Rif, Naharan	5	100.00			hest.
Lot 2	19 Chapman Valley Rit, Nabawa	5	100.00		The series	hest
Lot 2 Lot 1 Public Re	19 Chapman Valley Rd, Nebawa ental Charges	5	180.00	5 180.00	and the second sec	liquit
Lot 2 Lot 1 Lot 2	19 Chapten Valley Fit, Nebawa ental Charges 27 Chapten Valley Fit, Yana	5		\$ 180.00 \$ 180.00	bet many bet many	Input Input
Lot 1 Lot 1 Lot 1 Lot 2 Lot 2	19 Chaptean Valley Rat, Nebawa erfal Chaptea 27 Chaptean Valley Rat, Yana 22 Chaptean Valley Rat, Yana	5	180.00	\$ 180.00 \$ 180.00 \$ 180.00	[per week	Input Input Input
Lot 1 Lot 1 Lot 1 Lot 2 Lot 2	19 Chapten Valley Fit, Nebawa ental Charges 27 Chapten Valley Fit, Yana	5 5 5	180.00 180.00 180.00	\$ 180.00 \$ 180.00 \$ 180.00	per week	Input Input Input
Lot 7 Lot 7 Lot 7 Lot 7 Lot 7	19 Chapman Yalky Rd, Nabawa ental Chapman Yalky Rd, Yana 27 Chapman Yalky Rd, Yana 22 Chapman Yalky Rd, Yana 19 Chapman Yalky Rd, Nabawa	\$ \$ \$	180.00 180.00 180.00 180.00	5 180.00 5 180.00 5 180.00 5 180.00 5 180.00	per week	Input Input Input Input
Lot 1 Lot 1 Lot 1 Lot 2 Lot 2	19 Chapman Yalky Rd, Nabawa ental Chapman Yalky Rd, Yana 27 Chapman Yalky Rd, Yana 22 Chapman Yalky Rd, Yana 19 Chapman Yalky Rd, Nabawa	5 5 5 5 57,094.20 m.	180.00 180.00 180.00 180.00 580.00	5 180.00 5 180.00 5 180.00 5 180.00 5 180.00 5 180.00 5 180.00	perweck perweck perweck	Input Input Input Input OUT
Lot 2 Lot 1 Lot 1 Lot 2 Lot 2 Lot 2 Lot 2 Lot 1 Lot 2 Lot 2 Lot 1	19 Chapman Yalky Rd, Nabawa ental Chapman Yalky Rd, Yana 27 Chapman Yalky Rd, Yana 25 Chapman Yalky Rd, Nabawa 19 Chapman Yalky Rd, Nabawa 2001 Lasse	\$ \$ \$	180.00 180.00 180.00 180.00	5 180.00 5 180.00 5 180.00 5 180.00 5 180.00	per week per week per week To be increased by December Perth CP1	Input Input Input Input Unput
Public Re Lot 2 Lot 2 Lot 2 Lot 2 Lot 2 Lot 1 Pre-Scho Animal Ti	19 Chapman Yalky Rd, Nabawa ental Chapman Yalky Rd, Yana 27 Chapman Yalky Rd, Yana 25 Chapman Yalky Rd, Yana 19 Chapman Yalky Rd, Nabawa sol Lasse Tags -Bond EWORKS	5 5 5 5 57,094.20 m	140.00 130.00 180.00 180.00 180.00 50 0	\$ 180.00 \$ 180.00 \$ 180.00 \$ 180.00 \$ 180.00 \$ 180.00 \$ 180.00 \$ 50.00	per week per week per week To be increased by December Perth CPI auch year explose 31 Oec 2015 LE 13	Input Input Input Input OUT
Let 1 Let 1 Public Re Let 1 Let 1 Le	19 Chapman Yalky Rd, Nabawa ental Charges 27 Chapman Yalky Rd, Yana 29 Chapman Yalky Rd, Yana 59 Chapman Yalky Rd, Nabawa of Lasse of Lasse Tags -Bond WORKSE Veriks (Includes Operator)	\$ \$ \$ \$7,004.20 m. \$	180.00 180.00 180.00 180.00 50 agreement 50.00	\$ 180.00 \$ 180.00 \$ 180.00 \$ 180.00 \$7.672.38 as per agreenent \$0.00 \$20.00 \$20.00	per week per week per week To be increased by December Perth CPI wech year expires 31 Over 2015 LE 13 (as per hire agreement	Input Input Input Input Input Input
Let 1 Let 1 Public Re Let 1 Let 1 Le	19 Chapman Yalky Rd, Nabawa enfal Charges 20 22 Chapman Yalky Rd, Yana 23 Chapman Yalky Rd, Yana 19 Chapman Yalky Rd, Nobawa 19 Chapman Yalky Rd, Nabawa 19 Chapman Yalky Rd, Yana 19 Chapman Yalky Yalky Rd, Yana 19 Chapman Yalky Rd, Yana 19 Chap	5 5 5 5 57,094.20 m	140.00 130.00 180.00 180.00 180.00 50 0	\$ 180.00 \$ 180.00 \$ 180.00 \$ 180.00 \$7.672.38 as per agreement \$0.00 \$4pmal (per hour) \$ 125.00	per week per week per week To be increased by December Perth CPI aach ywer explose 31 Oec 2015 LE 13	Input Input
Let 2 Let 1 Public Re Let 2 Let 2 Le	19 Chapman Yalky Rd, Nabawa enfal Chapman Yalky Rd, Yana 22 Chapman Yalky Rd, Yana 35 Chapman Yalky Rd, Nabawa 56 Lasse raps -Bond EWORKSE Verks (Includes Operator) der Him (1/20H) der Him (Includes Operator)	\$ \$ \$ \$7,094.20 m. \$	180.00 180.00 180.00 180.00 180.00 9er agreement \$0.50 130.00	\$ 180.00 \$ 180.00 \$ 180.00 \$ 180.00 \$ 180.00 \$ 180.00 \$ 180.00 \$ 20.00 \$ 25.00 \$ 125.00 \$ 125.00 \$ 145.00	per week per week To be increased by Dwcember Parth CPI aech yeer explose 31 Oec 2015 LE 13 An per him agreement.	Input Input
Let 2 Let 1 Public Re Let 2 Let 1 Let 2 Let 1 Pre-Scho Pre-Scho Privato W Grad Grad Grad	19 Chapman Yalky Rd, Nabawa enfal Charges 20 22 Chapman Yalky Rd, Yana 23 Chapman Yalky Rd, Yana 19 Chapman Yalky Rd, Nobawa 19 Chapman Yalky Rd, Nabawa 19 Chapman Yalky Rd, Yana 19 Chapman Yalky Yalky Rd, Yana 19 Chapman Yalky Rd, Yana 19 Chap	5 5 5 57,094.20 m 5 5	180.00 180.00 180.00 180.00 180.00 50 agreement 50.50 130.00	\$ 180.00 \$ 180.	per week per week per week To be increased by December Perfs CPI each year explans 31 Dec 2015 LE13 as per him agreement per hour per hour	Input Input
Let 2 Let 1 Let 2 Let 2	19 Chapman Yulky Ri, Nabawa ental Charges 27 Chapman Yalky Ri, Yana 29 Chapman Yalky Ri, Yana 59 Chapman Yalky Ri, Nabawa of Lasee reps -Bond WORKS: Norks (Includes Operator) der Him (120H) der Him (120H) der Him (120H)	\$ \$ \$ \$7,004.20 m. \$ \$	180.00 180.00 180.00 180.00 180.00 50 00 100 100 100 100 100 100 100 100 100	\$ 180.00 \$ 180.00 \$ 180.00 \$ 180.00 \$7.672.38 as per agreement \$0.00 \$ 125.00 \$ 145.00 \$ 145.00 \$ 150.05	per week per week per week To be increased by Ducentier Parts CPI each year explose 31 Oec 2015 LE13 [as per him agreement per hour per hour per hour	Input Input
Let 2 Let 1 Let 1 Let 2 Let 2	19 Chaptean Valley Rd, Nabawa enfal Charges	\$ \$ \$ \$7,094.20 m. \$ \$ \$	180.00 180.00 180.00 180.00 180.00 180.00 130.00 150.00 150.00 150.00	\$ 180.00 \$ 125.00 \$ 145.00 \$ 145.00 \$ 146.00 \$ 146.00 \$ 146.00	per week per week To be increased by Dwcember Parth CPI aech yeer explose 31 Oec 2015 LE 13 An per how agreement per how per how per how per how	Input Input
Let 2 Let 1 Let 1 Let 2 Let 2 Let 2 Let 1 Let 1 Let 1 Let 2 Let 1 Constant 1 VATURE Grad Grad Grad Grad Trus Trus	19 Chapman Yalky Rd, Nabawa enfal Charges	\$ \$ \$ \$ \$ \$ \$ \$ \$ \$ \$ \$ \$ \$ \$ \$ \$ \$ \$	180.00 180.00 180.00 180.00 180.00 180.00 100 100 100 100 100 100 100	\$ 180.00 \$ 180.00 \$ 180.00 \$ 180.00 \$ 180.00 \$ 7672.38 as per agreement \$0.00 \$ 125.00 \$ 125.00 \$ 145.00 \$ 145.00 \$ 150.05 \$ 150.05 \$ 150.05 \$ 150.05 \$ 190.00 \$ 145.00 \$ 145.00	per week per week per week To be increased by December Parth CPI wech year explore 31 Oec 2015 LE 13 An per how expression per how per how per how per how per how per how per how per how per how	New York Street
Let 2 Let 1 Let 1 Let 2 Let 2 Let 2 Let 1 Let 1 Let 1 Let 2 Let 1 Constant 1 VATURE Grad Grad Grad Grad Trus Trus	19 Chapman Yalky Rd, Nabawa enfal Charges	\$ \$ \$ \$7,004.20 m. \$ \$ \$ \$ \$ \$ \$ \$ \$ \$ \$ \$ \$ \$ \$ \$ \$ \$ \$	180.00 180.00 180.00 180.00 180.00 180.00 100.00 150.00 155.00 145.00 145.00	\$ 180.00 \$ 180.00 \$ 180.00 \$ 180.00 \$ 7672.38 as per agreement \$ 50.00 \$ 125.00 \$ 125.00 \$ 145.00 \$ 145.00 \$ 145.00 \$ 146.05 \$ 140.05 \$ 140.05	per week per week per week To be increased by December Perfs CPI each year explose 31 Oec 2015 LE 13 de per hore agreement per hour per hour per hour per hour per hour per hour per hour per hour per hour	New York Street
Pre-Scho Pre-Scho Pre-Scho Pre-Scho Privata W Grad Trus Trus Roll	19 Chapman Yalky Rd, Nabawa ental Charges 7 Chapman Yalky Rd, Yana 22 Chapman Yalky Rd, Yana 35 Chapman Yalky Rd, Nabawa sel Lasse Yags -Bond WORKS: Works (Includes Operator) der Him (John Deero) der Him (John Taker	\$ \$ \$ \$ \$7,094.20 m. \$ \$ \$ \$ \$ \$ \$ \$ \$ \$ \$ \$ \$	180.00 180.00 180.00 180.00 180.00 180.00 180.00 150.00 150.00 150.00 150.00 150.00 155.00 145.00 145.00 145.00	\$ 180.00 \$ 125.00 \$ 145.00 \$ 145.00 \$ 146.00 \$ 146.00 \$ 140.05 \$ 100.05 \$ 100.	per week per week per week To be increased by Decenther Parth CPI each year explain 31 Dec 2015 LE13 as per hore expresentent per hour per hour per hour per hour per hour per hour per hour per hour per hour	New York Street
Pablic Re Lot 1 Lot 1 Lo	19 Chapman Yalky Rd, Nabawa ental Chapman Yalky Rd, Yana 22 Chapman Yalky Rd, Yana 35 Chapman Yalky Rd, Nabawa 56 Chapman Yalky Rd, Nabawa sof Lasse Yags -Bond WWORKS: Works (Includes Operator) der Him (204) der	5 5 5 5 7,094.20 m 5 5 5 5 5 5 5 5 5 5 5 5 5 5 5 5 5 5 5	180.00 180.00 180.00 180.00 180.00 180.00 150.00 150.00 155.00	\$ 180.00 \$ 125.00 \$ 145.00 \$ 145.00 \$ 146.00 \$ 146.00 \$ 140.05 \$ 100.05 \$ 100.	per week per week per week To be increased by December Perfs CPI each year explose 31 Oec 2015 LE 13 de per hore agreement per hour per hour per hour per hour per hour per hour per hour per hour per hour	Nyisi           Input           Input </td
Pablic Re Lot 1 Lot 1 Lo	19 Chapman Yalky Rd, Nabawa ental Charges 7 Chapman Yalky Rd, Yana 22 Chapman Yalky Rd, Yana 35 Chapman Yalky Rd, Yana 56 Chapman Yalky Rd, Nabawa sol Lasse Yags -Bond WORKS: Works (Includes Operator) der Him (John Deero) der Him (John Deer	5 5 5 5 5 5 5 5 5 5 5 5 5 5 5 5 5 5 5	180.00 180.00 180.00 180.00 180.00 180.00 100 100 100 100 100 100 100	\$ 180.00 \$ 180.00 \$ 180.00 \$ 180.00 \$ 180.00 \$ 7,672.38 as per agreement \$ 50.00 \$ 125.00 \$ 125.00 \$ 145.00 \$ 145.00 \$ 145.00 \$ 145.00 \$ 145.00 \$ 140.06 \$ 140.06\\ \$ 140.06	per week per week per week To be increased by December Parth CPI each year explose 31 Oec 2015 LE 13 de per hour spreetwent per hour per hour	Newin           Input           Input </td
Lot 2 Lot 1 Lot 2 Lot 1 Lot 2 Lot 2	19 Chapman Yalky Rd, Nabawa ental Charges 77 Chapman Walky Rd, Yana 22 Chapman Yalky Rd, Yana 35 Chapman Yalky Rd, Yana 56 Chapman Yalky Rd, Yaha 36 Lawe WORKS Works (Includes Operator) der Him (120H) der Him (120H)	\$ \$ \$ \$ \$ \$ \$ \$ \$ \$ \$ \$ \$ \$	180.00 180.00 180.00 180.00 180.00 180.00 100.00 150.00 150.00 150.00 155.00 145.00 145.00 145.00 155.00 145.00 150.00 155.00 145.00 150.00 155.00	\$ 180.00 \$ 145.00 \$ 145.00 \$ 145.00 \$ 145.05 \$ 140.06 \$ 140.06 \$ 140.06 \$ 140.05 \$ 145.05 \$ 145.05 \$ 140.05 \$ 140.05 \$ 140.05 \$ 140.05 \$ 145.05 \$ 140.05 \$ 145.05 \$ 140.05 \$ 145.05 \$ 140.05 \$ 145.05 \$ 140.05 \$ 145.05 \$ 125.05 \$ 145.05 \$ 125.05 \$ 145.05 \$ 145.	per week per week per week To be increased by Ducenther Parth CPI each year explaies 31 Dec 2015 LE 13 an per hoire agreement per hour per hour	Input
Let 2 Let 1 Let 1 Let 1 Let 1 Let 1 Let 1 Pre-Scho Animal T True True True True Bada Bada Bada Bada	19 Chapman Yalky Rd, Nabawa ental Charges 72 Chapma Walky Rd, Yana 22 Chapman Yalky Rd, Yana 35 Chapman Yalky Rd, Yana 56 Chapman Yalky Rd, Sobawa ool Lasse Works (Includes Operator) der Hris (120H) der Hris (120H)	\$ \$ \$ \$7,094.20 m \$ \$ \$ \$ \$ \$ \$ \$ \$ \$ \$ \$ \$ \$ \$ \$ \$ \$ \$	180.00 180.00 180.00 180.00 180.00 180.00 100.00 150.00 150.00 155.00 145.00 150.00	\$ 180.00 \$ 199.00 \$ 199.00 \$ 190.00 \$ 190.	per week per week per week per week To be isomaaad by Ducantiler Parth CPI aach yeer explexe 31 Dec 2015 LE13 To be isomaaad by Ducantiler Parth CPI aach yeer explexe 31 Dec 2015 LE13 To be isomaad by Ducantiler Parth CPI aach yeer explexe 31 Dec 2015 LE13 To be isomaad by Ducantiler Parth CPI aach yeer explexe 31 Dec 2015 LE13 To be isomaad by Ducantiler Parth CPI per four per	Input
Let 2 Let 1 Let 1	19 Chapman Yalky Rd, Nabawa ental Charges 72 Chapman Valky Rd, Yana 22 Chapman Valky Rd, Yana 35 Chapman Valky Rd, Yana 56 Chapman Valky Rd, Yabawa ool Lasse Works (Includes Operator) der Hire (120H) der Hire (20H) der Hire (20H) d	\$ \$ \$ \$ \$ \$ \$ \$ \$ \$ \$ \$ \$ \$	180.00 180.00 180.00 180.00 180.00 180.00 180.00 100 100 150.00 150.00 155.00 145.00 145.00 145.00 145.00 155.00 155.00 150.00 155.	\$ 180.00 \$ 145.00 \$ 145.00 \$ 145.00 \$ 145.00 \$ 145.05 \$ 146.05 \$ 145.05 \$ 146.05 \$ 146.	per week per week per week To be increased by Ducember Parth CPI aach yeer explose 31 Oec 2015 LE 13 as per hoir agreement per hour per hour	
Let 2 Let 1 Let 1 Let 1 Let 1 Let 1 Pre-Scho Private W Gravit Gra	19 Chapman Yalky Rd, Nabawa enfal Chapman Yalky Rd, Yana 27 Chapman Yalky Rd, Yana 27 Chapman Yalky Rd, Nabawa 19	5 5 5 5 5 5 5 5 5 5 5 5 5 5 5 5 5 5 5	180.00 180.00 180.00 180.00 180.00 180.00 180.00 150.00 155.00	\$ 180.00 \$ 125.00 \$ 145.00 \$ 145.00 \$ 145.00 \$ 145.05 \$ 146.05 \$ 146.	per week per week per week To be increased by December Perfs CPI aach year explose 31 Oec 2015 LE 13 As per hoir agreement per hour per hour	News           Impati           Impa
Let 2 Let 1 Let 1 Let 1 Let 1 Let 1 Pre-Scho Private W Gravit Gra	19 Chapman Yalky Rd, Nabawa ental Charges 72 Chapman Valky Rd, Yana 22 Chapman Valky Rd, Yana 35 Chapman Valky Rd, Yana 56 Chapman Valky Rd, Yabawa ool Lasse Works (Includes Operator) der Hire (120H) der Hire (20H) der Hire (20H) d	\$ \$ \$ \$ \$ \$ \$ \$ \$ \$ \$ \$ \$ \$	180.00 180.00 180.00 180.00 180.00 180.00 180.00 150.00 150.00 155.00 145.00 145.00 145.00 145.00 145.00 145.00 145.00 145.00 145.00 145.00 155.00 145.00 155.00 145.00 155.00 145.00 155.00 145.00 155.00 145.00 155.00 145.00 155.00 145.00 155.00 145.00 155.00 145.00 155.00 145.00 155.00 145.00 155.00 145.00 155.00 145.00 155.00 145.00 155.00 145.00 155.00 145.00 155.00 145.00 155.00 145.00 150.00 150.00	\$ 180.00 \$ 199.00 \$ 199.00 \$ 190.00 \$ 190.	per week per week per week To be increased by December Parth CPI wech year explore 31 Oec 2015 LE 13 An per hole agreement per hour per hour	
Let 2 Let 1 Let 1 Let 1 Let 1 Let 1 Let 1 Pre-Scho Animal T Tree Tree Case Gase Gase Gase Tree Case Gase Gase Gase Gase Gase Gase Gase G	19 Chapman Yalky Rd, Nabawa enfal Chapman Yalky Rd, Yana 27 Chapman Yalky Rd, Yana 27 Chapman Yalky Rd, Nabawa 19	5 5 5 5 5 5 5 5 5 5 5 5 5 5 5 5 5 5 5	180.00 180.00 180.00 180.00 180.00 180.00 180.00 150.00 155.00	\$ 180.00 \$ 145.00 \$ 190.00 \$ 190.	per week per week per week To be increased by December Parth CPI aach yeer explose 31 Oec 2015 LE 13 as per hoir agreement per hour per hour	
Let 2 Let 1 Let 1	19 Chapman Yalky Rd, Yana ental Charges ental Charges 22 Chapman Valky Rd, Yana 23 Chapman Valky Rd, Yana 35 Chapman Valky Rd, Yana 56 Chapman Valky Rd, Yana 56 Chapman Valky Rd, Yana 56 Chapman Valky Rd, Yana 58 Chapman Valky Rd, Yana 58 Chapman Valky Rd, Yana 58 Chapman Valky Rd, Yana 59 Chapman Valky Rd, Yana 59 Chapman Valky Rd, Yana 50 Lasse 59 Chapman Valky Rd, Yana 50 Chap	5 5 5 57,094.20 m 5 5 5 5 5 5 5 5 5 5 5 5 5 5 5 5 5 5 5	180.00 180.00 180.00 180.00 180.00 180.00 180.00 150.00 150.00 155.00 145.00 145.00 145.00 145.00 145.00 145.00 145.00 145.00 145.00 145.00 155.00 145.00 155.00 145.00 155.00 145.00 155.00 145.00 155.00 145.00 155.00 145.00 155.00 145.00 155.00 145.00 155.00 145.00 155.00 145.00 155.00 145.00 155.00 145.00 155.00 145.00 155.00 145.00 155.00 145.00 155.00 145.00 155.00 145.00 155.00 145.00 150.00 150.00	\$ 180.00 \$ 145.00 \$ 145.	per week per week per week To be increased by December Parth CPI wech year explore 31 Oec 2015 LE 13 An per hole agreement per hour per hour	
Let 2 Let 1 Let 1	19 Chapman Yalky Rd, Nabawa ental Charges 77 Chapman Walky Rd, Yana 22 Chapman Yalky Rd, Yana 35 Chapman Yalky Rd, Yana 56 Chapman Yalky Rd, Yaha 36 Chapman Yalky Rd, Yaha 36 Chapman Yalky Rd, Yaha 36 Chapman Yalky Rd, Yaha 36 Chapman Yalky Rd, Yaha 37 Chapman Yalky Rd, Yaha 38 Chapman Yalky Rd, Yaha 39 Chapman Yalky Rd, Yaha 39 Chapman Yalky Rd, Yaha 39 Chapman Yalky Rd, Yaha 30	\$ \$ \$ \$ \$ \$ \$ \$ \$ \$ \$ \$ \$ \$	180.00 180.00 180.00 180.00 180.00 180.00 180.00 180.00 150.00 150.00 155.00 145.00 145.00 145.00 145.00 155.00	\$ 180.00 \$ 190.00 \$ 145.00 \$ 145.00 \$ 190.00 \$ 190.	per week per week per week To be increased by December Parth CPI wech year explore 31 Oec 2015 LE 13 An per how 31 Oec 2015 LE 13 An per how 2015 LE 13 per how per how	bişat İnş Inşat İnş İnş İnşat İnş İnş İnş İnş İnş İnş İnş İnş İnş İnş
Let 2 Let 1	19 Chapman Yalky Rd, Yana ental Charges ental Charges 22 Chapman Valky Rd, Yana 23 Chapman Valky Rd, Yana 25 Chapman Valky Rd, Yana 56 Chapman Valky Rd, Yana 56 Chapman Valky Rd, Yahawa 56 Lasse 56 Las	5 5 5 5 5 5 5 5 5 5 5 5 5 5 5 5 5 5 5	180.00 180.00 180.00 180.00 180.00 180.00 180.00 150.00 150.00 150.00 155.00 145.00 155.00 145.00 155.00 155.00 155.00 155.00 150.00 150.00 155.00	\$ 180.00 \$ 180.00 \$ 180.00 \$ 180.00 \$ 180.00 \$ 180.00 \$ 180.00 \$ 180.00 \$ 180.00 \$ 180.00 \$ 180.00 \$ 180.00 \$ 180.00 \$ 145.	per week per week per week To be increased by December Parth CPI aach year explose 31 Oec 2015 LE 13 as per how agreement per hour	Input Input
Let 2 Let 1 Let 1 Let 1 Let 1 Let 1 Pre-Scho Private W Grave Gravel Band Gravel Gravel	19 Chapman Yalky Ri, Nabawa ental Charges 7 Chapman Valky Ri, Yana 22 Chapman Yalky Ri, Yana 35 Chapman Yalky Ri, Yana 56 Chapman Yalky Ri, Yana 56 Chapman Yalky Ri, Yana 56 Lasse 7 ago. Bond WORKS: Works (Includes Operator) der Him (John Deero) der Him (John D	\$ \$ \$ \$ \$ \$ \$ \$ \$ \$ \$ \$ \$ \$ \$ \$ \$ \$ \$	180.00 180.00 180.00 180.00 180.00 180.00 180.00 150.00 150.00 155.00 145.00 145.00 145.00 145.00 145.00 145.00 145.00 145.00 155.00 145.00 155.00 145.00 155.00 145.00 155.00 145.00 155.00 145.00 155.00 145.00 155.00 145.00 155.00 145.00 155.00 145.00 155.00 145.00 145.00 155.00 145.00 145.00 145.00 155.00 145.00 155.00 145.00 150.00 150.00 150.00 145.00 145.00 150.00 150.00 150.00 150.00 150.00 150.00 145.00 145.00 150.00 105.00	\$ 180.00 \$ 180.00 \$ 180.00 \$ 180.00 \$ 180.00 \$ 180.00 \$ 180.00 \$ 180.00 \$ 180.00 \$ 180.00 \$ 180.00 \$ 180.00 \$ 125.00 \$ 125.00 \$ 145.00 \$ 150.05 \$ 145.05 \$ 145.	per week per week per week To be increased by Ducenther Parth CPI arch year explose 31 Dec 2015 LE 13 an per hour services and services and services per hour services and services and services per hour services and services and services per hour services and services and services per hour services and services and services per hour services and services and services per hour services and services and services per hour services and services and services per hour services and services and services and services per hour services and s	Next Next Next Next Next Next Next Next
Let 2 Let 1 Let 1 Let 1 Let 1 Let 1 Pre-Scho Pre-Scho Pre-Scho Case Trace Trace Trace Trace Trace Case Case Case Case Case Case Case Cas	19 Chapman Yalky Rd, Nabawa ental Charges 27 Chapma Volky Rd, Yana 29 Chapman Yalky Rd, Yana 50 Chapman Yalky Rd, Yana 50 Chapman Yalky Rd, Yaha 20 Ch	5 5 5 5 5 5 5 5 5 5 5 5 5 5 5 5 5 5 5	180.00 180.00 180.00 180.00 180.00 180.00 180.00 150.00 150.00 150.00 155.00 145.00 155.00 145.00 155.00 155.00 155.00 155.00 150.00 150.00 155.00	\$ 180.00 \$ 180.00 \$ 180.00 \$ 180.00 \$ 180.00 \$ 180.00 \$ 180.00 \$ 180.00 \$ 180.00 \$ 180.00 \$ 180.00 \$ 180.00 \$ 180.00 \$ 190.00 \$ 145.00 \$ 145.00 \$ 145.00 \$ 140.00 \$ 150.00 \$ 250.	per week per week per week To be increased by December Parth CPI wech year explore 31 One 2015 LE 13 An per how 31 One 2015 LE 13 an per how 2015 LE 13 per how	Input Input
Let 2 Let 1 Let 1 Let 1 Let 1 Let 1 Pre-Scho Private W Grave Gravel Band Gravel Gravel	19 Chapman Yalky Rd, Yana ental Charges ental Charges 22 Chapman Yalky Rd, Yana 23 Chapman Yalky Rd, Yana 25 Chapman Yalky Rd, Yana 56 Chapman Yalky Rd, Yaha 26 Chapman Yalky Rd, Yaha 27 Chapman Yalky Rd, Yaha 28 Chapman Yalky Rd, Yaha 29 Chapman Yalky Rd, Yaha 29 Chapman Yalky Rd, Yaha 20 Chapman Yalky Yaha 20 Chapman Yalky Yaha 20 Chapman Yalky Yaha 20 Chapman Yalky Yaha 20 Chapman Yalky Yaha 20 Chapman Yalky Yaha 20 Chapman Yalky Yaha 20 Chapman Yaha 20 Chapm	\$ \$ \$ \$ \$ \$ \$ \$ \$ \$ \$ \$ \$ \$ \$ \$ \$ \$ \$	180.00 180.00 180.00 180.00 180.00 180.00 180.00 150.00 150.00 155.00 145.00 145.00 145.00 145.00 145.00 145.00 145.00 145.00 155.00 145.00 155.00 145.00 155.00 145.00 155.00 145.00 155.00 145.00 155.00 145.00 155.00 145.00 155.00 145.00 155.00 145.00 155.00 145.00 145.00 155.00 145.00 145.00 145.00 155.00 145.00 155.00 145.00 150.00 150.00 150.00 145.00 145.00 150.00 150.00 150.00 150.00 150.00 150.00 145.00 145.00 150.00 105.00	\$ 180.00 \$ 180.00 \$ 180.00 \$ 180.00 \$ 180.00 \$ 180.00 \$ 180.00 \$ 180.00 \$ 180.00 \$ 180.00 \$ 180.00 \$ 180.00 \$ 180.00 \$ 145.00 \$ 145.00 \$ 145.00 \$ 145.00 \$ 145.05 \$ 150.05 \$ 150.	per week per week per week To be increased by December Parts CPI aach year explose 31 Oec 2015 LE 13 as per hoir agreement per hour per hou	Input I Input Input I Input Input Input I Input Inpu
Let 2 Let 1 Let 1 Let 1 Let 1 Let 1 Pre-Scho Pre-Scho Pre-Scho Case Trace Trace Trace Trace Trace Case Case Case Case Case Case Case Cas	19 Chapman Yalky Rd, Yana ental Charges 7 Chapman Valky Rd, Yana 22 Chapman Yalky Rd, Yana 35 Chapman Yalky Rd, Yana 56 Chapman Yalky Rd, Yana 56 Chapman Yalky Rd, Yana 50 Lasse 19 Chapman Yalky Rd, Yana 19 Chapman Yalky Rd, Yalky Rd, Yana 19 Chapman Yal	5 5 5 5 7,004.20 m. 5 5 5 5 5 5 5 5 5 5 5 5 5 5 5 5 5 5 5	180.00 180.00 180.00 180.00 180.00 180.00 180.00 150.00 155.00 145.00 145.00 145.00 145.00 145.00 145.00 145.00 145.00 155.00 145.00 155.00 105.00	\$ 180.00 \$ 180.00 \$ 180.00 \$ 180.00 \$ 180.00 \$ 180.00 \$ 180.00 \$ 180.00 \$ 180.00 \$ 180.00 \$ 180.00 \$ 125.00 \$ 145.	per week per week per week per week per week per week ach year explose 31 Dec 2015 LE 13 ach year explose 31 Dec 2015 LE 13 ach per hoir agreement per hour	heper heper legent lege
Let 2 Let 1 Let 1 Let 1 Let 1 Let 1 Pre-Scho Pre-Scho Pre-Scho Case Trace Trace Trace Trace Trace Case Case Case Case Case Case Case Cas	19 Chapman Yalky Rd, Yana ental Charges 77 Chapma Valky Rd, Yana 22 Chapman Yalky Rd, Yana 23 Chapman Yalky Rd, Yana 25 Chapman Yalky Rd, Yana 56 Chapman Yalky Rd, Yana 56 Chapman Yalky Rd, Yana 56 Chapman Yalky Rd, Yana 57 Chapman Yalky Rd, Yana 58 Chapman Yalky Rd, Yana 59 Chapman Yalky Rd, Yana 50 Lasse 5	5 5 5 5 5 5 5 5 5 5 5 5 5 5 5 5 5 5 5	180.00 180.00 180.00 180.00 180.00 180.00 180.00 150.00 150.00 150.00 155.00 145.00 145.00 145.00 145.00 145.00 155.00 145.00 155.00 145.00 155.00	\$ 180.00 \$ 180.00 \$ 180.00 \$ 180.00 \$ 180.00 \$ 180.00 \$ 180.00 \$ 180.00 \$ 180.00 \$ 180.00 \$ 180.00 \$ 180.00 \$ 180.00 \$ 180.00 \$ 180.00 \$ 190.00 \$ 145.00 \$ 190.00 \$ 245.00 \$ 190.00 \$ 245.00 \$ 190.00 \$ 245.00 \$ 190.00 \$ 245.00 \$ 190.00 \$ 245.00 \$ 255.	per week per week per week To be increased by December Parth CPI wech year explore 31 Oec 2015 LE 13 An per how 31 Oec 2015 LE 13 an per how 2015 LE 13 per how per ho	Input I Input Input I Input put Input
Let 2 Let 1 Let 1 Let 1 Let 1 Let 1 Pre-Scho Pre-Scho Pre-Scho Case Trace Trace Trace Trace Trace Case Case Case Case Case Case Case Cas	19 Chapman Yalky Rd, Yana ental Charges 7 Chapman Valky Rd, Yana 22 Chapman Yalky Rd, Yana 35 Chapman Yalky Rd, Yana 56 Chapman Yalky Rd, Yana 56 Chapman Yalky Rd, Yana 50 Lasse 19 Chapman Yalky Rd, Yana 19 Chapman Yalky Rd, Yalky Rd, Yana 19 Chapman Yal	5 5 5 5 7,004.20 m. 5 5 5 5 5 5 5 5 5 5 5 5 5 5 5 5 5 5 5	180.00 180.00 180.00 180.00 180.00 180.00 180.00 150.00 155.00 145.00 145.00 145.00 145.00 145.00 145.00 145.00 145.00 155.00 145.00 155.00 105.00	\$ 180.00 \$ 180.00 \$ 180.00 \$ 180.00 \$ 180.00 \$ 180.00 \$ 180.00 \$ 180.00 \$ 180.00 \$ 180.00 \$ 180.00 \$ 180.00 \$ 180.00 \$ 190.00 \$ 145.00 \$ 145.00 \$ 145.00 \$ 145.00 \$ 145.05 \$ 190.00 \$ 145.05 \$ 190.00 \$ 145.05 \$ 190.00 \$ 190.	per week per week per week per week per week per week ach year explose 31 Dec 2015 LE 13 ach year explose 31 Dec 2015 LE 13 ach per hoir agreement per hour	Impair 1         mpair 1           Impair 1         Impair 1<

	Duugerio	the Year End		2010	Chapman Val	ey.
		Fees and Char Proposed 20	and the second se	Adopted 2013/2014	COMMENT	GST
	REGISTRATIONS			1.0014		110 A
De	g Registrations	1.	£2.50	#30.50 H	Set by legislation	1 411
	Unsterlined Dog 1 Year Unsterlined Dog 3 Years	5	175.00	\$30.00 - (1 year) 8 75.00	Set by legislation	
	Unitarilized Dog Lifetms	1	250.00	*	Set by legislation	+
	Starilised Dog 1 Year	1		\$10.00 - (1 year)	Set by legislation	9811
	Sterilised Dog 3 Years	1	42.50	\$ 18.00	Set by legislation	
	Sterilised Dog Lifetime	5	103.00		Set by legislation	
	Dog kept in approved establishment konneed under \$.27	1	200,00		Set by legislation	
	Sterilisation Certificate must be produced					
De	g Impounding Fees					
	1st Day	1	25.00		For Int day	GBT
	Subsequent Days	1	10.50	5 10.00	per day	061
Dep	g Act 1976				INCOMENTATION OF THE OWNER OF THE OWNER OF THE OWNER OF THE OWNER OF THE OWNER OF THE OWNER OF THE OWNER OF THE OWNER OF THE OWNER OF THE OWNER OF THE OWNER OF THE OWNER OF THE OWNER OF THE OWNER OF THE OWNER OF THE OWNER OF THE OWNER OF THE OWNER OF THE OWNER OWNER OF THE ER OWNE	
	Unregistered Dog	3	205.00		Set by legislation	GET
	Dog causing a nuisance	1	200.00		Set by legislation Set by legislation	-047
	Dog in a public place without collar Owners details and registration tag not on collar	5	200.00		Set by legislation	100
	Dog in a public place without a collar or tag	5	200.00		Set by legislation	G61
	Dog not held by a least in public	\$	200.00		Set by legislation	GET.
	Uncontrolled dog in colorcies/ naral area	\$	290.00		Set by legislation	067
		And in case of the local division of the loc	THE OWNER WATER OF TAXABLE PARTY.		The second	
The Design of the Period	REGISTRATIONS	and the second second	Second Property of the	and the second second second		
Cat	Registrations	14	20.00	10.4	Set by legislation	1 687
	Startilised Male or Female 1 Year Startilised Male or Female 3 Year	3	42.00		Set by legislation	001
	Electional Male or Female Whole of Life	1	100.00		Set by legislation	C6T
	Sterilisation Certificate must be produced	1.	100.00		and all the second	1.000
Cat	Impounding Fess	14	26.00	TRA	For first day	001
	Subsequent Days	5	10.50		per day	0011
	Constant and the formation of the second sec	14	10.30	ibit	per est	-
Cel	Act 2011					
	Unregistered Cat	3	5,000.00		per offence per offence	1367
	Failure to ensure cat is wearing its registration top in public	5	5.000.00		per offence	GEF
	Removing, or interfering with, a call's registration tag	5	5.000.00		per offerce	087
	Falure to ensure cat is microchipped Removing, or interfering with, a cat's microchip	3	5,000.00		per offence	067
	Failure to ensure cat is sterilized	15	5.000.00		per offerios	COT
	Identifying a cat as stanlined that is not	5	5.000.00		per offence	1067
	Transfer of a sat that is not microchipped (and is not exempt)	1	5.000.00	\$ 200.00	per offence	007
	Transfer of a cat that is not startised (and is not exempt)	1	5,000.00	\$ 200.00	per offence	1001
	Failure to notify local government or microchip database company of a					
	Dew Dener	5	5.000.00	\$ 200.00	per offence	087
	Failure to notify local government or microchip database company of a					
	change of details	5	5,000.00		per offence	907
	Breeding cats, not being an approved cat breeder	\$	5,000.00		per offence	001
	Cam not to be offered as prizes	1	5,000.00		per oftence	667
	Refusal by alleged offender to give information on request	4	5,000.00	5 200.00	per offence	-931
						_
M	ETERY CHARGES	A CONTRACTOR OF THE OWNER	and the second second	WE RECEIPTING		-
	millery			N		
0.5	Serving, exhumation, reopening and closing a grave""	1	\$00.00	\$ \$00.00	to a depth of 1.8 metres	GET
					Each additional 0.3 cubic metres or part	
	Additional sinking ordered in escass of 1.8 metres***	5	50.00	\$ 50.00	Thereof	087
			Sec. 10		For the purpose of second interment or	1.000
	Re-sinking and cloking any grave***	1	500.00	\$ 500.00	edumation.	0.51
	***Add 50% to charges above for burials on Saturdays and					
	add 100% for Aurials on Sundays and Public Helidays [Removal of Arching, thes, grass, etc.	11	15.00	15 36.05	per hour	011
	Plot reservation (Burtai or Niche Wall)	1	250.00		per lot	087
	Plot Charge (for land where grave is situated)	15	50.00		per lot	051
84	dilional Fees					-
	Fie-opening of any existing grave for a second interment	1	20.00		re-opening for second internment	011
	Permission for Exhumation	1	20.00		For exhumation	051
	Permission to erect a monument headstone and/or kerting	\$	20.00		Per monument headstone/kerbing	011
	Interment without specified notice - Extre	1	72.00		Extra for interreteret without notice	087
	Interment not in usual hours	1	22,00		en prescribed in 'By-Lews 18'	1997
	Eingle Nicho Wall Fee	1	150.00	1 150.00		110
	Memorial PlaquesFee	1	100.00	\$ 100.00		-047
	Plaque for Niche Well		At Cost + 10%	At cost = 10%	Francis Planature Francisco	180
	Funeral Directors fee for conducting funeral within completity	5	20.00	\$ 20.00	Fameral Directors Fee	051
	Musimum five paid by each (or any one) Funeral Director shall not in any financial year (1st July to 30th June), escent the total					

	r the Year Ended 30 June Fees and Charges Proposed 2014/2015	2015 Adopted 2013/2014	Comment	GST
LDING/HEALTH/LICENSES	Proposed 2014/2015	Adopted 2013/2014	COMMENT	GST
BUILDING PERMIT CHARGES		Building Act 2011	Building Regulations 2012	5
	1	-	Value/Quantity	1
Construction Training Fund (CTF) Levy over \$20,000	0.2%x total contract price (inclusive of GST) ( \$200 in every \$100,000 worth of project value		0.2%s total contract price (inclusive of GST) or \$200 in every \$100,000 worth of project value.	GST
Building Permit Application -Certified- Class 1 or 10 s16(1)	0.19% of value of work but not less than \$50		0.15% of value of work but not less than \$00 0.00% of value of work but not less than	-
Building Permit Application - Certified -Class 2 to 9 Building Permit Application - Uncertified	0.09% of value of work but not less than \$90 0.32% of value of work but not less than \$90		\$00. 0.32% of value of work but not less than \$00.	⊢
Demoition Permit Application - Class 1 or Class 10 Residential	\$90.00		\$90.00	
Demoktion Permit Application - Class 2 to Class 9 Commercial	\$90 for each storey		\$90 for each storey	
Application: Fee to extend time for Building or Demoliton Permit has effect Application for an occupancy permit for a completed building s	\$30.00		\$90.00	_
46 Application for a temporary occupancy permit for an incomplete	\$90.00	-	\$90.00	-
Application for modification of an occupancy permit for	\$90.00	+	\$90.00	⊢
additional use of a building on a temporary basis s48 Application for a replacement occupancy permit for permanent	\$10.00		\$90.00	+
change of the building's use, classification is 40 Occupancy Permit or building Approval cert for rego of strata	\$90.00	-	\$90.00	-
scheme, plan of re-subdiv s50(1) and (2)/pplication Unsufformed Work s51(2)	\$10 for each Strats Unit covered by the application, but less than \$100		\$10 for each Strata Unit covered by the application, but less than \$100 0 18% of value of work but rich less than	1
Decemency Permit Application Unauthonised Work s51(2)	0.18% of value of work but not less than \$90.0		\$00.00 0.30% of value of work but not less than	
Building Approval Certificate Unauthorised Work s51(3) Application to replace an occupancy permit for an existing	0.38% of value of work but not less than \$90.0	0	\$90.00	$\vdash$
building s52(1) Building Approval Cartificate-existing building where	\$90.00		\$90.00	$\vdash$
unauthorisided work has not been done s52(2) Application to extend the time during which an occupancy permit or building approval certificate has effect e55(3)(a)	\$10.00		\$90.00	t
APPLICATION FOR APPROVAL OF SEPTIC APPARATUS	\$ 113.0	0 \$ 113.60	Set by legislation	051
ISSUING OF A "PERMIT TO Use an Apparatus"	\$ 113.0		Set by legislation	GBT
Health (Treatment of Sowerage and Disposal of Effluent and Liquid Waste) Be	gulations 1974	W Contract 1		
NEAT INSPECTION N/A	Cost Recover	y Cost Recovery	At cost	- fac
ITINERANT FOOD VENDOR'S LICENSE	5 200.0	6 4 200.00	per annum	661
		As per Legistation	per annum	007
EWINNING POOL INSPECTION	arawar Pasts & Camping Grounds Mags 1996			
SWIMMING POOL INSPECTION [Checked 4 years - charge spread over 4 years on rate notice Local Covernment Misc Provision Act 1990 Building reg 38! 555.00 max	S 13. charge	5 <b>5 13</b> 13.78	per annum – Set by legislation per normale takan . Set by legislation	007 007
SWIRMING POOL INSPECTION Checked 4 yearly - charge spread over 4 years on rate notice	S 13. charge	5 \$ 13.76 0 \$ 30.00 \$30.00 Min	per ennum – Sel by lepsidehon per sample takan – Sel by lepsidehon 130.00 up to 38,000 litros then 80c kL	Gar
SWITEMING POOL INSPECTION [Checked 4 years - charge spread over 4 years on rate notice Local Covernment Misc Provision Act 1990 Building reg 38! 55:50 max - ANALYSIS OF PUBLIC & SEMI PUBLIC POOL WATER	\$ 11.7 charge 5 30.0 \$30.00 M \$ 50.00 M	5 \$ 13.76 0 \$ 30.00 1 \$ 30.00 Min 0 \$50.00	per ennum – Sel by legislation per somple lakan – Sel by legislation 530 00 up to 38,000 litera then 30c kL (1.000 litera) thematter Heal in trust	0.67
ENTENING POOL INSPECTION [Checked 4 yearly - charge spread over 4 years on rate notice Local Covernment Main Provision Act 1990 Building reg 381 \$55.00 max of ANALYSIS OF PUBLIC & SEMI PUBLIC POOL WATER WATER FROM SHIRE STANDPIPE (Other than Hell Road)	\$ 13.0 charge \$ 39.0 \$30.00 M	5 \$ 13.76 0 \$ 30.00 1 \$ 30.00 Min 0 \$50.00	per ennum – Sel by legislation per somple taken - Sel by legislation 530.00 up to 36,000 liteus then 85c kL (1.503 litrus) thereafter	Gar Gar Gar
SWIRNING POOL INSPECTION [Checked 4 yearly - charge spread over 4 years on rate notice Local Covernment Main Provision Act 1900 Building reg 381 55:00 max of ANALYSIS OF PUBLIC 4 BENI PUBLIC POOL WATER WATER FROM SHIRE STANDPIPE (Other than Hall Road) [Swipe Card Bond FOOD ACT 2008 INNING SERVICE FEES	\$ 11.7 charge 5 30.0 \$30.00 M \$ 50.00 M	5 \$ 13.76 0 \$ 30.00 1 \$ 30.00 Min 0 \$50.00	per ennum – Sel by legislation per somple lakan – Sel by legislation 530 00 up to 38,000 litera then 30c kL (1.000 litera) thematter Heal in trust	067 067
SWITEMING POOL INSPECTION [Checked 4 years - charge speed over 4 years on rate notice Local Covernment Mac Provision Act 1990 Building reg 381 \$55.50 max - ANALYSIS OF PUBLIC 4 SEMI PUBLIC POOL WATER WATER FROM SHIRE STANDPIPE (Other than Hell Road) [Seepe Card Bond FOOD ACT 2008 INNING SERVICE FEES Development Application	\$ 11.7 charge 5 30.0 530.00 M 5 50.0 5 50.0 5 50.0	5 \$ 13.75 0 \$ 39.00 1 \$ 30.00 Min 0 \$50.00 0 \$55.00	per ennum – Sel by legislation per somple lakan – Sel by legislation 530 00 up to 38,000 litera then 30c kL (1.000 litera) thematter Heal in trust	Gar Gar Gar
SWINNING POOL INSPECTION [Checked 4 yearly - charge speed over 4 years on rate notice Local Covernment Mac Provision Act 1990 Building reg 381 55:00 max of ANALYSIS OF PUBLIC 4 SEMI PUBLIC POOL WATER WATER FROM SHIRE STANDPIPE (Other than Hall Road) [Seepe Card Bond FOOD ACT 2008 INNING SERVICE FEES Development Application Datemination of dovelopment application (other than for an extractive in - Not more than \$50,000	5         11.           charge         5           5         36.0           5         50.0           5         50.0           5         50.0           4         5           5         50.0           4         5           5         50.0           4         5           5         50.0           4         5           5         50.0           4         5           5         50.0	5 \$ 11.75 0 \$ 38.00 n \$30.00 Min 0 \$50.00 0 \$550.00	per ennum Sel by legislation per sample lakan Sel by legislation 130.00 up to 38,000 time then 85c kL (1.000 time) thereafter Held in trust Registration Fee per premises Development Application 0.32% of the eatinstand cost of the	061 067 067 067
SWIRNING POOL INSPECTION Checked 4 yearly - charge spread over 4 years on rate notice Load Covernment Mile Provision Act 1990 Building reg 381 55:00 max of AMALYSIS OF PUBLIC & SEMI PUBLIC POOL WATER WATER FROM SHIRE STANDPIPE (Other than Hall Road) [Seepe Card Bond FOOD Act 2808 WNINCE SERVICE FEES Development Application Datemination of development application (other than for an extractive in - None than \$50,000 but not more than \$500,000	5         11.           charge         5           5         36.0           5         50.0           5         50.0           5         50.0           4         5           5         50.0           4         5           5         50.0           4         5           5         50.0           4         5           5         50.0           4         5           5         50.0	5 \$ 11.75 0 \$ 35.60 0 \$30.00 Min 0 \$55.00 0 \$55.00 18 0 \$ 147.00	per ennum Sel by legislation per sample taken. Set by legislation 530.00 up to 38,000 films then 800 kL 11,000 films) thereafter thete in trust Registration Fee per premises Development Application 0.32% of the estimated cost of the development =0.25% for every \$1 in excess of	
SWINNING POOL INSPECTION [Checked 4 yearly - charge speed over 4 years on rate notice Local Covernment Mac Provision Act 1990 Building reg 381 55:00 max of ANALYSIS OF PUBLIC 4 SEMI PUBLIC POOL WATER WATER FROM SHIRE STANDPIPE (Other than Hall Road) [Seepe Card Bond FOOD ACT 2008 INNING SERVICE FEES Development Application Datemination of dovelopment application (other than for an extractive in - Not more than \$50,000	5         11.7           5         30.4           5         30.4           5         50.3           8         50.3           3         50.3           5         50.4           4         10.4           5         10.4           5         1.709.5	5         5         5         13.75           0         8         30.00         Min           n         \$30.00         Min           0         5         550.00           1a         0         \$         147.00           0         \$         1,700.00	per ennum Sel by legislation per somple lakan: Sel by legislation 500 00 up to 38,000 lines then 850 kL 1,000 iterust their in trust Registration Fee per premises Development Application 0.32% of the extinuited cost of the directogramit = 0.25% for overy \$1 in excess of 590,000 = 0.201% for every \$1 in excess of \$2.5	
SWINNING POOL INSPECTION  Checked 4 yearly - charge speed over 4 years on rate notice Local Covernment Max Provision Act 1990 Building reg 381 555.00 max o ANALYSIS OF PUBLIC 4 SEMI PUBLIC POOL WATER WATER FROM SHIRE STANDPIPE (Other than Hall Road)  Seeps Card Bond FOOD ACT 2008  NNINC SERVICE FEES Development Application Determination of dovelopment application (other than hor an estructive in  Norm than 350,000 but not more than 350,000  - More than 3500,000 but not more than 52.5 million  - More than 350,000 but not more than 52.5 million  - More than 35 million but not more than 55 million	5         11.7           charge         30.0           5         30.0           5         50.0           5         50.0           (\$         50.0           (\$         50.0           (\$         50.0           (\$         50.0           (\$         50.0           (\$         50.0           (\$         50.0           (\$         50.0           (\$         50.0           (\$         50.0           (\$         50.0           (\$         147.0	5 \$ 13.75 0 \$ 39.60 1 \$30.00 Min 0 \$55.00 0 \$55.00 1 \$55.00 0 \$ 142.00 0 \$ 1,700.00 0 \$ 7,161.00	per ennum Sel by legislation per sample taken. Set by legislation 530.00 up to 38,000 films then 800 kL 11,000 litrus; thereafter their in trust Registration Fee per premision Development Application 0.32% of the extinuted cost of the dravelopment 0.25% for every \$1 in excess of \$2.5 million + 0.123% for every \$1 in excess of \$2.5 million	
SWITENING POOL INSPECTION Checked 4 yearly - charge speed over 4 years on rate notice Local Government Mac Provision Act 1990 Building reg 381 555.00 max o ANALYSIS OF PUBLIC 4 SEMI PUBLIC POOL WATER WATER FROM SHIRE STANDPIPE (Other than Hell Road) [Seepe Card Bond FOOD ACT 2008 INNINCE SERVICE FEES Development Application Datemination of divelopment application (offer than for an extractive in - Not more than \$50,000 but not more than \$50,000 - More than \$50,000 but not more than \$2.5 million - More than \$50,000 but not more than \$2.5 million - More than \$5,5 million but not more than \$2.5 million - More than \$5,5 million but not more than \$2.5 million - More than \$51,5 million but not more than \$2.5 million - More than \$51,5 million but not more than \$2.5 million - More than \$51,5 million but not more than \$2.5 million - More than \$51,5 million but not more than \$2.5 million - More than \$51,5 million but not more than \$2.5 million - More than \$51,5 million but not more than \$2.5 million - More than \$51,5 million but not more than \$2.5 million - More than \$52,5 million but not more than \$51,5 million - More than \$51,5 million but not more than \$51,5 million - More than \$51,5 million but not more than \$51,5 million - More than \$51,5 million but not more than \$51,5 million - More than \$51,5 million but not more than \$51,5 million - More than \$51,5 million but not more than \$51,5 million - More than \$51,5 million but not more than \$51,5 million - More than \$51,5 million but not more than \$51,5 million - More than \$51,5 million but not more than \$51,5 million - More than \$51,5 million but not more than \$51,5 million - More than \$51,5 million but not more than \$51,5 million - More than \$51,5 million but not more than \$51,5 million - More than \$51,5 million but not more than \$51,5 million - More than \$51,5 million but not more than \$51,5 million - More than \$51,5 million but not more than \$51,5 million - More than \$51,5 million but not more than \$51,5 million - More than \$51,5 million but not more than \$51,5 milli	5         13.7           5         30.9           5         30.0           5         50.00           5         50.0           5         50.0           5         50.0           5         50.0           6         147.6           8         1.700.4           8         7.161.4	5         \$         13.75           0         \$         38.60           n         \$30.00 Min           0         \$550.00           0         \$550.00           1a         0           0         \$           14         0           0         \$           14         0           0         \$           147.00         \$           0         \$           1,700.00         \$           0         \$           0         \$           1,700.00         \$           0         \$           1,700.00         \$           0         \$           1,700.00         \$           0         \$	per enrum Sel by legislation per normale taken. Set by legislation 530.00 up to 38,000 litens then 30c kL (1.000 litron) thereafter initial in trust Registration Fee per premities Development Application 0.32% of the eatimated cost of the development + 0.25% for every \$1 in excess of \$2.5 million + 0.123% for every \$1 in excess of \$2.5 million	
SWINNING POOL INSPECTION  Checked 4 yearly - charge speed over 4 years on rate notice Local Covernment Max Provision Act 1990 Building reg 381 555.00 max o ANALYSIS OF PUBLIC 4 SEMI PUBLIC POOL WATER WATER FROM SHIRE STANDPIPE (Other than Hall Road)  Seeps Card Bond FOOD ACT 2008  NNINC SERVICE FEES Development Application Determination of dovelopment application (other than hor an estructive in  Norm than 350,000 but not more than 350,000  - More than 3500,000 but not more than 52.5 million  - More than 350,000 but not more than 52.5 million  - More than 35 million but not more than 55 million	5         12.7           5         30.4           5         30.0           5         50.00           5         50.2           5         50.2           5         50.2           5         50.2           5         50.2           5         50.2           5         14.7           5         17.00.1           5         12.603.4	5         \$         11.75           0         \$         35.60           n         \$30.00 Mm           0         \$55.00           0         \$55.00           0         \$55.00           0         \$55.00           0         \$55.00           0         \$55.00           0         \$50.00           0         \$1,700.00           0         \$1,700.00           0         \$1,700.00           0         \$1,700.00           0         \$1,700.00           0         \$1,200.00           0         \$12,433.00           0         \$12,433.00           0         \$12,433.00           0         \$12,433.00	per ennum Sel by legislation per sample balan. Set by legislation 300.00 up to 38,000 litms then 850 kL 1,000 litros (hermatiler their in trust Registration Fee per premises Development Application 0.32% of the extinated cost of the drawlegment -0.25% for overy \$1 in excess of \$500.000 +0.20% for every \$1 in excess of \$2.5 million +0.12% for every \$1 in excess of \$3 relion Development Application we of penalty. their is twice the for determination of the application	0.67
SWITENING POOL INSPECTION Checked 4 yearly - charge speed over 4 years on rate notice Local Government Mac Provision Act 1990 Building reg 381 555.00 max of ANALYSIS OF PUBLIC 4 SEMI PUBLIC POOL WATER WATER FROM SHIRE STANDPIPE (Other than Hell Road) [Seepe Card Bond FOOD ACT 2008 INNINCE SERVICE FEES Development Application Datemination of divelopment application (other than for an extractive in - Not more than 350,000 but not more than \$500,000 - More than \$50,000 but not more than \$2.5 million - More than \$50,000 but not more than \$2.5 million - More than \$5,000 but not more than \$2.5 million - More than \$5,000 but not more than \$2.5 million - More than \$5,000 but not more than \$2.5 million	5         12.7           5         30.4           5         30.0           5         50.00           5         50.2           5         50.2           5         50.2           5         50.2           5         50.2           5         50.2           5         14.7           5         17.00.1           5         12.603.4	5         \$         13.75           0         \$         30.00           n         \$30.00         Min           0         \$         355.00           0         \$         \$55.00           0         \$         \$55.00           0         \$         \$55.00           0         \$         \$           0         \$         147.00           0         \$         1,700.00           0         \$         7,161.00           0         \$         34,096.00           0         \$         34,096.00           arrowdrof of the five payable         arrowdrof of the five payable	per ennum Sel by legislation per sample balan. Set by legislation 300.00 up to 38,000 litms then 850 kL 1,000 litros (hermatiler their in trust Registration Fee per premises Development Application 0.32% of the extinated cost of the drawlegment -0.25% for overy \$1 in excess of \$500.000 +0.20% for every \$1 in excess of \$2.5 million +0.12% for every \$1 in excess of \$3 relion Development Application we of penalty. their is twice the for determination of the application	
SWITCHING POOL INSPECTION  Checked 4 yearly - charge speed over 4 years on rate notice Local Covernment Max Provision Act 1900 Building reg 381 55:00 max o AMALYSIS OF PUBLIC 4 BENI PUBLIC POOL WATER WATER FROM SHIRE STANDPIPE (Other than Hall Road)  Swipe Card Bond FOOD ACT 2008  NNINC SERVICE FEES Development Application Determination of downloopment application (other than hor an extractive in  Note than 350,000 but not more than 5500,000  - More than 350,000 but not more than 55 million  - More than 350,000 but not more than 55 million  - More than 351 million but not more than 55 million  - More than 351 million but not more than 55 million  - More than 351 million but not more than 55 million  - More than 351 million but not more than 55 million  - More than 351 million but not more than 55 million  - More than 351 million but not more than 55 million  - More than 351 million but not more than 55 million  - More than 351 million but not more than 55 million  - More than 351 million but not more than 55 million  - More than 351 million  Mole - <i>N</i> development has commenced or been carried out:  Amended Flans	5         12.7           5         30.4           5         30.0           5         50.00           5         50.2           5         50.2           5         50.2           5         50.2           5         50.2           5         50.2           5         14.7           5         17.00.1           5         12.603.4	5         \$         13.75           0         \$         30.00           n         \$30.00         Min           0         \$         355.00           0         \$         \$55.00           0         \$         \$55.00           0         \$         \$55.00           0         \$         \$           0         \$         147.00           0         \$         1,700.00           0         \$         7,161.00           0         \$         34,096.00           0         \$         34,096.00           arrowdrof of the five payable         arrowdrof of the five payable	per ennum Sel by legislation per sample balan. Set by legislation 300.00 up to 38,000 litms then 850 kL 1,000 litros (hermatiler their in trust Registration Fee per premises Development Application 0.32% of the extinated cost of the drawlegment -0.25% for overy \$1 in excess of \$500.000 +0.20% for every \$1 in excess of \$2.5 million +0.12% for every \$1 in excess of \$3 relion Development Application we of penalty. their is twice the for determination of the application	
SWITENING POOL INSPECTION  Checked 4 yearly - charge spread over 4 years on rate notice Local Covernment Mile Provision Act 1990 Building reg 381 55:50 max o AMALYSIS OF PUBLIC & BENI PUBLIC POOL WATER WATER FROM SHIRE STANDPIPE (Other than Hall Road)  Seeps Card Bond FOOD ACT 2808  NNINCE SERVICE FEES Development Application Dateministion of divelopment application (other than for an extractive in - Note than \$50,000 but not more than \$500,000 - More than \$50,000 but not more than \$500,000 - More than \$50,000 but not more than \$2.5 million - More than \$5 million but not more than \$2.5 million - More than \$5 million but not more than \$2.5 million - More than \$5 million but not more than \$2.5 million - More than \$5 million but not more than \$2.5 million - More than \$5 million but not more than \$2.5 million - More than \$5 million but not more than \$2.5 million - More than \$5 million but not more than \$2.5 million - More than \$5 million but not more than \$2.5 million - More than \$5 million but not more than \$2.5 million - More than \$5 million but not more than \$2.5 million - More than \$5 million but not more than \$2.5 million - More than \$5 million but not more than \$2.5 million - More than \$5 million but not more than \$2.5 million	5         12.7           5         30.4           5         30.0           5         50.00           5         50.2           5         50.2           5         50.2           5         50.2           5         50.2           5         50.2           5         14.7           5         17.00.1           5         12.603.4	5         \$         13.75           0         \$         30.00           n         \$30.00         Min           0         \$         355.00           0         \$         \$55.00           0         \$         \$55.00           0         \$         \$55.00           0         \$         \$           0         \$         147.00           0         \$         1,700.00           0         \$         7,161.00           0         \$         34,096.00           0         \$         34,096.00           arrowdrof of the five payable         arrowdrof of the five payable	per ennum Sel by legislation per normale taken. Set by legislation 500.00 up to 36,000 litms then 80c kL (1,000 litrus) thereafter read in trust Registration Fee per premision Development Application 0.39% of the extinuted cost of the dimetagrament = 0.25% for every \$1 in excess of \$2.5 million = 0.123% for every \$1 in excess of \$2.5 million = 0.123% for every \$1 in excess of \$2.5 million = 0.123% for every \$1 in excess of \$2.5 million = 0.123% for every \$1 in excess of \$2.5 million = 0.000 + 0.209% for every \$1 in excess of \$2.5 million = 0.123% for every \$1 in excess of \$53 million = for determination of the application geboation fee)	
SWITENING POOL INSPECTION  Checked 4 yearly - charge speed over 4 years on rate notice Local Covernment Max Provision Act 1990 Building reg 381 555.00 max of ANALYSIS OF PUBLIC 4 BEMI PUBLIC POOL WATER WATER FROM SHIRE STANDPIPE (Other than Hall Road)  Seeps Card Bond FOOD ACT 2008  NNINC SERVICE FEES Development Application Determination of dovelopment application (other than hor an extractive in  Note than 350,000  - More than 350,000 but not more than 35.5 million  - More than 35.5 million but not more than 35.1 million  - More than 35.5 million but not more than 35.1 million  More in an 32.5 million Note - M development Ast commenced or been carried out:  Amended Plans  This applies where a determination is already given by the Shire or	5         12.7           5         30.4           5         30.0           5         50.00           5         50.2           5         50.2           5         50.2           5         50.2           5         50.2           5         50.2           5         14.7           5         17.00.1           5         12.603.4	5         \$         13.75           0         \$         30.00           n         \$30.00         Min           0         \$         355.00           0         \$         \$55.00           0         \$         \$55.00           0         \$         \$55.00           0         \$         \$           0         \$         147.00           0         \$         1,700.00           0         \$         7,161.00           0         \$         34,096.00           0         \$         34,096.00           arrowdrof of the five payable         arrowdrof of the five payable	per enrum Set by legisletion per nomple taken. Set by legisletion 50 00 up to 38,000 liters then 80c kL (1.000 litron) themselter triadi in trust Registration Fee per premities Development Application • 0.25% for every \$1 in excess of \$2.5 million + 0.20% for every \$1 in excess of \$2.5 million + 0.20% for every \$1 in excess of \$2.5 million Development Application by determination of the application geoclation feel 10 determination of the application geoclation feel \$500.00	
SWITCHING POOL INSPECTION  Checked 4 yearly - charge speed over 4 years on rate notice Local Covernment Max Provision Act 1900 Building reg 381 555.00 max of AMALYSIS OF PUBLIC & BENI PUBLIC POOL WATER WATER FROM SHIRE STANDPIPE (Other than Hall Road)  Swipe Card Bond FOOD ACT 2008  NNINC SERVICE FEES Development Application Determination of divelopment application (other than hor an estimative in  Note than 350,000 but not more than 3500,000  - More than 350,000 but not more than 55 million  - More than 350,000 but not more than 55 million  - More than 350,000 but not more than 55 million  - More than 351.5 million but not more than 55 million  - More than 32.5 million but not more than 55 million  More - V development Ast commenced or been cented out:  Amended Plans This applies where a determination is alterafy given by the Shire or where amended plans are submitted and not meaned by the Shire or	5         11.7           5         30.0           5         30.0           5         50.00           5         50.00           5         50.00           5         50.00           5         50.00           5         50.00           5         50.00           5         50.00           40x47/3         147.6           5         12,63.4           5         12,63.4           5         34,196.1	5         \$         13.75           0         \$         35.60           0         \$30.00 Mm           0         \$55.00           0         \$55.00           0         \$55.00           0         \$55.00           0         \$55.00           0         \$55.00           0         \$57.00           0         \$           0         \$           0         \$           0         \$           0         \$           0         \$           0         \$           0         \$           0         \$           0         \$           0         \$           1,700.60         \$           0         \$           0         \$           0         \$           1,710.00         \$           0         \$           1,24,130.00         \$           0         \$           0         \$           0         \$           0         \$           0         \$           0         \$	per remain Sel by legislation per nample taken. Set by legislation 500.00 up to 38,000 films then 800 kL 11,000 litrus) thereafter that in trust Registration Fee per premises Development Application 0.32% of the estimated cost of the development + 0.25% for every \$1 in excess of \$2.5 million + 0.123% for every \$1 in excess of \$2.5 million - 0.123% for every \$1 in excess of \$2.5 - 0.123% for every \$1 in excess of \$2.5 - 0.123% for every \$1 in excess of \$2.5 - 0.123% for every \$1 in excess of \$2.5 - 0.123% for every \$1 in excess of \$2.5 - 0.123% for every \$1 in excess of \$2.5 - 0.123% for every \$1 in excess of \$2.5 - 0.123% for every \$1 in excess of \$2.5 - 0.123% for e	
SWITCHING POOL INSPECTION  Checked 4 yearly - charge spread over 4 years on rate notice Local Covernment Mile Provision Act 1990 Building reg 381 555.00 max of AMALYSIS OF PUBLIC 4 SEMI PUBLIC POOL WATER WATER FROM SHIRE STANDPIPE (Other than Hall Road)  Seeps Card Bond FOOD ACT 2008  WINING SERVICE FEES Development Application Dateministics of divershopment application (other than hall Road)  - More than \$50,000 but not more than \$500,000 - More than \$50,000 but not more than \$2.5 million - More than \$50,000 but not more than \$2.5 million - More than \$50,000 but not more than \$2.5 million - More than \$50,000 but not more than \$2.5 million - More than \$50,000 but not more than \$2.5 million - More than \$50,000 but not more than \$2.5 million - More than \$50,000 but not more than \$2.5 million - More than \$50,000 but not more than \$2.5 million - More than \$50,000 but not more than \$2.5 million - More than \$50,000 but not more than \$2.5 million - More than \$50,000 but not more than \$2.5 million - More than \$50,000 but not more than \$2.5 million - More than \$50,000 but not more than \$2.5 million - More than \$50,000 but not more than \$2.5 million - More than \$50,000 but not more than \$2.5 million - More than \$2.5 million but not more than \$2.5 million - More than \$2.5 million but not more than \$2.5 million - More than \$2.5 million but not more than \$2.5 million - More than \$2.5 million but not more than \$2.5 million - More than \$2.5 million but not more than \$2.5 million - More than \$2.5 million but not more than \$2.5 million - More than \$2.5 million but not more than \$2.5 million - More than \$2.5 million but not more than \$2.5 million - More than \$2.5 million but not more than \$2.5 million - More than \$2.5 million but not more than \$2.5 million - More than \$2.5 million but not more than \$2.5 million - More than \$2.5 million but not more than \$2.5 million - More than \$2.5 million but not more than \$2.5 million - More than \$2.5 million but not more than \$2.5 million - More than \$2.5 million but not more than \$2.5 mill	5         12.7           5         30.4           5         30.0           5         50.00           5         50.2           5         50.2           5         50.2           5         50.2           5         50.2           5         50.2           5         14.7           5         17.00.1           5         12.603.4	5         \$         13.75           0         \$         35.60           0         \$30.00 Mm           0         \$55.00           0         \$55.00           0         \$55.00           0         \$55.00           0         \$55.00           0         \$55.00           0         \$57.00           0         \$           0         \$           0         \$           0         \$           0         \$           0         \$           0         \$           0         \$           0         \$           0         \$           0         \$           1,700.60         \$           0         \$           0         \$           0         \$           1,710.00         \$           0         \$           1,24,130.00         \$           0         \$           0         \$           0         \$           0         \$           0         \$           0         \$	per remain Sel by legislation per nample taken. Set by legislation 530.00 up to 38,000 films then 800 kL 11,000 litrus (harmatter that in trust Registration Fee per premision Development Application 0.32% of the estimated cost of the dravelopment = 0.25% for every \$1 in excess of \$2.5 million = 0.125% for every \$1 in excess of \$2.5	
SWITCHING POOL INSPECTION  Checked 4 yearly - charge speed over 4 years on rate notice Local Covernment Max Provision Act 1900 Building reg 381 555.00 max of AMALYSIS OF PUBLIC & BENI PUBLIC POOL WATER WATER FROM SHIRE STANDPIPE (Other than Hall Road)  Swipe Card Bond FOOD ACT 2008  NNINC SERVICE FEES Development Application Determination of divelopment application (other than hor an estimative in  Note than 350,000 but not more than 3500,000  - More than 350,000 but not more than 55 million  - More than 350,000 but not more than 55 million  - More than 350,000 but not more than 55 million  - More than 351.5 million but not more than 55 million  - More than 32.5 million but not more than 55 million  More - V development Ast commenced or been cented out:  Amended Plans This applies where a determination is alterafy given by the Shire or where amended plans are submitted and not meaned by the Shire or	5         11.7           5         30.0           5         50.00           5         50.00           5         50.00           5         50.00           5         50.00           5         50.00           5         50.00           5         50.00           5         50.00           5         50.00           5         147.4           5         1.700.4           5         12,603.4           5         34,196.1           5         34,196.1           \$ 147.4         5           5         12,603.4           5         34,196.1	5         \$         13.75           0         \$         30.00           n         \$30.00         Min           0         \$         \$350.00           0         \$         \$55.00           0         \$         \$55.00           0         \$         \$55.00           0         \$         \$147.00           0         \$         \$1,700.00           0         \$         \$1,706.00           0         \$         \$1,2,633.00           0         \$         \$34,196.00           0         \$         \$1,2,633.00           0         \$         \$1,419.00           9         ancourt of the free payably in activition to the induit a           (1)         \$1,419.00           9         \$34,196.00           9         \$34,196.00           9         \$34,196.00           9         \$34,196.00           9         \$34,196.00           9         \$34,196.00           9         \$34,196.00           9         \$34,196.00           9         \$34,196.00           9         \$35,100           9         \$35,000<	per remain Sel by legislation per nample taken. Set by legislation 500.00 up to 38,000 films then 800 kL 11,000 litrus) thereafter that in trust Registration Fee per premises Development Application 0.32% of the estimated cost of the development + 0.25% for every \$1 in excess of \$2.5 million + 0.123% for every \$1 in excess of \$2.5 million - 0.123% for every \$1 in excess of \$2.5 - 0.123% for every \$1 in excess of \$2.5 - 0.123% for every \$1 in excess of \$2.5 - 0.123% for every \$1 in excess of \$2.5 - 0.123% for every \$1 in excess of \$2.5 - 0.123% for every \$1 in excess of \$2.5 - 0.123% for every \$1 in excess of \$2.5 - 0.123% for every \$1 in excess of \$2.5 - 0.123% for e	
SWIRKING POOL INSPECTION  Checked 4 yearly - charge spread over 4 years on rate notice Local Covernment Mile Provision Act 1990 Building reg 381 555.00 max of AMALYSIS OF PUBLIC & BENI PUBLIC POOL WATER WATER FROM SHIRE STANDPIPE (Other than Hall Road)  Seeps Card Bond FOOD ACT 2008  WNINCE STERVICE FEES Development Application Dateminisation of divelopment application (other than hor an estractive in - Note than \$50,000 but not more than \$500,000 - More than \$50,000 but not more than \$500,000 - More than \$50,000 but not more than \$500,000 - More than \$50,000 but not more than \$2.5 million - More than \$50,000 but not more than \$2.5 million - More than \$5 million but not more than \$2.5 m	5         11.7           5         30.0           5         50.0           5         50.0           5         50.0           5         50.0           5         50.0           5         50.0           5         50.0           5         50.0           5         50.0           5         147.4           5         1,709.5           5         7,161.1           5         12,633.4           5         34,196.1           5         34,196.1           5         34,196.1           5         147.4	5         \$         13.75           0         \$         330.00           n         \$30.00         \$40           0         \$         \$350.00           0         \$550.00         \$550.00           0         \$         \$147.00           0         \$         \$1,700.00           0         \$         \$1,700.00           0         \$         \$1,2,632.00           0         \$         \$12,632.00           0         \$         \$3,4,196.00           an addition all arround of the fire payablight addition to the individ a           ()         \$         \$14,196.00           20         \$146 - \$7.30           00         \$         \$147.00	per remain Set by legislation per normale taken. Set by legislation 500.00 up to 38,000 liters then 80c kL (1,000 litres) thereafter testil in trust Registration Fee per premision Development Application 0.37% of the estimated cost of the dimetagrant. = 0.25% for every \$1 in excess of \$2.5 million = 0.123% for every \$1 in excess of \$2.5 million = 0.123% for every \$1 in excess of \$2.5 million = 0.123% for every \$1 in excess of \$2.5 million = 0.123% for every \$1 in excess of \$2.5 million = 0.123% for every \$1 in excess of \$2.5 million = 0.123% for every \$1 in excess of \$2.5 million = 0.123% for every \$1 in excess of \$2.5 million = 0.000 = 0.200% for every \$1 in excess of \$2.5 million = 0.123% for every \$1 in excess of \$2.5 million = 0.123% for every \$1 in excess of \$2.5 million = 0.123% for every \$1 in excess of \$2.5 million = 0.000 = 0.123% for every \$1 in excess of \$2.5 million = 0.123% for every \$1 in excess of \$2.5 million = 0.123% for every \$1 in excess of \$2.5 million = 0.123% for every \$1 in excess of \$2.5 million = 0.123% for every \$1 in excess of \$2.5 million = 0.123% for every \$1 in excess of \$2.5 million = 0.123% for every \$1 in excess of \$2.5 million = 0.123% for every \$1 in excess of \$3.5 million = 0.123% for every \$1 in excess of \$3.5 million = 0.123% for every \$1 in excess of \$3.5 million = 0.123% for every \$1 in excess of \$3.5 million = 0.123% for every \$1 in excess of \$3.5 million = 0.123% for every \$1 in excess of \$3.5 million = 0.123% for every \$1 in excess of \$3.5 million = 0.123% for every \$1 in excess of \$3.5 million = 0.123% for every \$1 in excess of \$3.5 million = 0.123% for every \$1 in excess of \$3.5 million = 0.123% for every \$1 in excess of \$3.5 million = 0.123% for every	
SWITCHING POOL INSPECTION  Checked 4 yearly - charge spread over 4 years on rate notice Local Covernment Mile Provision Act 1990 Building reg 381 55:50 max o AMALYSIS OF PUBLIC & SEMI PUBLIC POOL WATER WATER FROM SHIRE STANDPIPE (Other than Hall Road)  Seepe Card Bond FOOD ACT 2008  WINING SERVICE FEERS Development Application Datemination of development application (other than her an extractive in - Not more than 350,000 but not more than 3500,000 - More than 350,000 but not more than 3500,000 - More than 350,000 but not more than 32.5 million - More than 350,000 but not more than 32.5 million - More than 3510,000 but not more than 32.5 million - More than 3510,000 but not more than 32.5 million - More than 3510,000 but not more than 32.5 million - More than 3510,000 but not more than 32.5 million - More than 3510,000 but not more than 32.5 million - More than 3510,000 but not more than 32.5 million - More than 3510,000 but not more than 32.5 million - More than 3510,000 but not more than 32.5 million - More than 3510,000 but not more than 32.5 million - More than 3510,000 but not more than 52.5 million - More than 3510,000 but not more than 52.5 million - More than 3510,000 but not more than 52.5 million - More than 3510,000 but not more than 52.5 million - More than 3510,000 but not more than 52.5 million - More than 3510,000 but not more than 52.5 million - More than 3510,000 but not more than 52.5 million - More than 55 million but not more than 52.5 million - More than 35.5 million but not more than 52.5 million - More than 35.5 million but not more than 52.5 million - More than 35.5 million but not more than 52.5 million - More than 35.5 million but not more than 52.5 million - More than 55.5 million but not more than 52.5 million - More than 55.5 million but not more than 52.5 million - More than 52.5 million - More than 55.5 million but not more than 52.5 million - More than 52.5 million - More than 52.5 million - More than 52.5 million - More than 52.5 million - More than 52.5 million - More than 52.	5         11.7           5         30.0           5         30.0           5         50.00           5         50.0           5         50.0           5         50.0           5         50.0           5         50.0           5         50.0           4         147.0           5         12,63.0           5         12,63.0           5         12,63.0           5         12,63.0           5         12,63.0           5         12,63.0           5         12,63.0           5         12,63.0           5         12,63.0           5         12,63.0           5         12,63.0           5         12,63.0           5         12,63.0           5         14,106.0           5         14,106.0           5         14,106.0           5         14,106.0           5         147.1           5         222.1	5         5         5         13.75           0         8         30.00         Mon           n         \$30.00         Mon         \$30.00           0         \$350.00         \$350.00           0         \$550.00         \$550.00           1a         0         \$147.00           0         \$1,700.00         0           0         \$1,700.00         0           0         \$1,700.00         anourd of the free paylow paylow for the solution of the so	per remain Set by legislation per nample taken. Set by legislation 500.00 up to 38,000 films then 80c kL 11,000 films) thereafter their in trust Registration Fee per premises Development Application 0.32% of the estimated cost of the development + 0.25% for every \$1 in excess of \$2.5 million + 0.20% for every \$1 in excess of \$2.5 million + 0.123% for every \$1 in excess of \$2.5 million - 0.123% for every \$1 in excess of \$2.5 - 0.123% for every \$1 in excess of \$2.5 - 0.123% for every \$1 in excess of \$2.5 - 0.123% for every \$1 in excess of \$2.5 - 0.123% for every \$1 in excess of \$2.5 - 0.123% for every \$1 in excess of \$2.5 - 0.123% for every \$1 in excess of \$2.5 - 0.123% for every \$1 in excess of \$2.5 - 0.123% for every \$1 in excess of \$2.5 - 0.123% for every \$1 in excess of \$2.5 - 0.123% for every \$1 in excess of \$2.5 - 0.123% for every \$1 in excess of \$2.5 -	

		Ē	Proposed 2014/2015	Adopted 2013/2014	COMMENT	GST
	NNING - (continued) Application for Change of Use or Attention or Extension	<u> </u>				-fui
		1	200 10		Application Change	1 million
	Change of use or for alteration or extension or change of a non-confor	ning S	295.00	\$ 295.00	1	051 NV
	Note - If charge of use or the attention or extension or charge of the r	ipre d	er additional amount of \$885 by way of panalty	en additional enount of	\$885 by why of penalty.	- dt1 AV
r I	Estansion of Current Planning Approval					
	Estension of current Planning Approval	5	105.00	5 105.00	per extension	Plue GS
	Relocation of Ballding Envelope	15	139.00	1. 19.4	per relocation	057 10
	Relocation of building envelope	12	199.00	13 125,00	Demercenter	-
1	Development Application for Extractive Industry Intial Fee	15	739.00	5 799.00	per application	001 M
	Note · # development has commenced or been carried out	-			\$2,217 by way of privally	GET MA
0	Prevision of a subdivision clearance:					
	Net more then 5 lots	\$	73.00		per kit	681 M
	More than 5 lots but not more than 195 lots More than 195 lots	5	73.00		per lot for first 5 lots then \$35 per lot max	001 44
1	Town Plansing Scheme Attendments-Winer	27				
1	<ul> <li>Mnor Scheme Amendments-When</li> <li>Mnor Scheme amendment (is an anxihiltren) that involving only textu</li> </ul>					
	a zoning anomely)	5	3,235.00		Total with payments in stages as follows Count initiation	Plat GI
	Request for Council inflation (minor) Conclusion of advertising for Council adoption (minor)	1	865.00		soundi adoption	Pan G
		-10537			ολλ	
1	Town Planning Scheme Amendmente-Major Major Scheme Amendment					
	(e. ar amendment that involves a zoning change)	1	5,935.00		<ul> <li>Total with payments in stages as follows</li> <li>council intetion</li> </ul>	Pice GI Pice GI
	Request for Council Inflation (major) Conclusion of advertising for Council adoption (minor)	5	4,210.00		smanul adoption	Pia 0
	Lodgement of documentation (minor) Conclusion of advertising for Council adoption (minor) Modifications to Plans once approval given Structure Plane-Major Mejor Structure Plans, Outline Development Plans,	5	1,620,60 1,1375,60 965,60	\$ 1,075.00 \$ 965.00	2 (25% rohundable if nut advertised) 2 council adoption 9 Plan modifications	Pus 0 Pus 0 Pus 0
	<ul> <li>Mejor Structure Plans, Outline Development Plans, Subdivision Guide Plans or Similar (Excluding Dakajee);</li> </ul>	1	4,810.00	5 4,600.00	Total with payments in slages as follows	Plus 01
	Lodgement of documentation (major)	1	2,965.00		2 (25% refundable if not advertised) 2 advertising conclusion	Plat C
	Conclusion of advertising for Council exception (major) Modifications to Plans once approval given	5	5,725.00		pier modifications	Play G
j.	Detailed Area Plan					
	Detailed Area Plan	\$	750.00	\$ 750.00	per plan arrangment	Pist 0
ē.	Zoning Certificate					
	hisse of a Zoning Certificate	15	73.00	\$ 72.0	per settlicate	GST N
1	Property Settlement Enquity				1	GSTN
	Reply to property settlement questionname	1	73.00	13 /2.0	] per enguity	5451.6
1	Section 40 Certificate Itaus of Section 40 Certificate	15	73.00	16 73.0	per certificate	Pite G
		1.0			- In a second	
U.	Planning Advice Issue of written planning advice	15	73.00	\$ 73.0	for written advice	Pie 0
1	Road/Right-of-Way Closures Road/R O.W./P A.W. requests for closure	5	\$30.00	1 530.0	per request	76,e G
	Advertising East					
0	Advertising Fes On site signage	8	265.00		be. edu	Plue G
	Newspeper advertising	15	269.50	\$ 260.0	per advertionent	Ph# 0
	Planning Documenta CD Digital Copy	15	20.00	5 20.0	0 peer copy	GET I
	Paper Copy		Cost recovery + 19% Administration		Cost moovery + 10% Administration	
1	Inspection	1.	285.00	14 344.0	0 per inspection	7 Mar O
n	Pre-strata inspection Here are exempt from GST unless offenalise indicated	1	252.00	a 200.0	o Iber napector	1 1 1 1 1
10	Fee is inclusive of all associated advertising charges ser' Town Planning Scheme Amendment is one that involves only tert jur' Town Planning Scheme Amendment is one that involves the recor are non-refundable unless otherwise stated.					
all.		1000	de suppliers plus a 10% administration charge.			

_		Proposed 2014/2015	Adopted 2013/2014	COMMENT	GST
٩L	ANNING SERVICES CHARGES - CONTRACT				
	Higher Order Strategic/Statutory Planning				
	Processing and reporting on Schemes & Amendments, Strategies Development Applications & Subdivisions > \$1,000,000, Structure				
	Plana, COP's, erc	\$60.00 m	er hour \$80.00 per hour		
		10.00	a total   and so per total		
2	Lower Order Strategic/Statutory Planning				
	Processing and reporting on Developments & Subdivision				
	Applications < \$1,000,000, Preparation of Local Ptanning Policies, etc.				
	or Local Harving Hoeses, etc	\$60.00 p	erhour \$55.00 perhour		
3	Preparation of Minor Scheme Amendments				
	Textural amendments to the Shire Town Planning Scheme	\$80.00 p	er hour \$65.00 per hour		
	Telephone/Written Advice (Council Community, Govt Agencies etc)				
	Advice in R Codes, general development standards, subdivision				
	and policy requirements, and other planning matters	580.00 p	er hour \$65.00 per hour		
2	NAMES OF THE PROPERTY OF THE P				
5	Representation on Appeals				
	Includes talephone, written and inperson attendance	560.00 p	er hour \$50,00 per hour		
8	Travel				
	Inclution officer time and vehicle costs.	150.00 per hour + \$0.70	per km \$50.00 per hour + \$0.70 per km	(	
	Accommodation				
1	General standard to be hotal motel accommodation				
	inclusive of dinner and breakfast	Arransed to	Client Arranged by Client		
	LANCALINATION PROVIDENTIAL				
bh					
	All fees are GST inclusive and charged at 15 minute intervals (except travel)	and accommodation)			
	Fees to be reviewed annually				
ype	thetically				
	1 B hours (1 day pw) x \$60.00 per hour = \$33,250 pa				
	<ol> <li>Site Visits 1 p/month (neturn Nabawa to Leeman) x 300 kms/3fms40mins trav</li> <li>Site Visits 1 p/month (neturn Nabawa to Coorow) x 440 kms/5fms15mins trav</li> </ol>				

The meeting adjourned at 10.40am.

Mrs Williams and Mrs Raymond left the meeting.

Meeting re-commenced at 10.47am with Cr Royce joining the meeting

# 9.3 Chief Executive Officer May 2014

# **Contents**

# 9.3 AGENDA ITEMS

- 9.3.1 Commonwealth Audit Commission Funding To Local Governments
- 9.3.2 Chapman Valley Bush Fire Notice 2014/15
- 9.3.3 Annual Tenders 2014/2015
- 9.3.4 Review of Delegation Register
- 9.3.5 Review of Council Policies

AGENDA ITEM:	9.3.1
	COMMONWEALTH AUDIT COMMISSION – FUNDING
SUBJECT:	TO LOCAL GOVERNMENTS
PROPONENT:	CHIEF EXECUTIVE OFFICER
SITE:	SHIRE OF CHAPMAN VALLEY
FILE REFERENCE:	404.01
PREVIOUS REFERENCE:	N/A
DATE:	21 MAY 2014
AUTHOR:	MAURICE BATTILANA

# DISCLOSURE OF INTEREST

Nil

# BACKGROUND

There has been concerned expressed from the local government across the nation regarding the Commonwealth Audit Commission Report, specifically the recommendation to change the Commonwealth's process for funding Local Government (see extract below from the Australian Local Government Association (ALGA) May Newsletter)

The matter has now been listed for discussion at the forthcoming National General Assembly of Local Governments Conference to be held in Canberra from the 15th - 18th June 2014 and the Shire President has arranged to attend this Conference, with the CEO, to combine with other local government authorities to voice our concerns with the proposal.

The Audit Commission's proposal is possibly the greatest threat to the survival of local government (specifically small rural Shires) and I seek your support to participate in opposing this threat.

# ALGA Newsletter Extract:

Commonwealth funding for councils to end under Audit Commission Report

Commonwealth funding for local councils would end under the recommendations of the Commission of Audit Report released on Thursday 1 May.

The Federal Budget, to be handed down in 12 days' time is expected to pick up some of the 86 recommendations, with others to be adopted in coming months.

The recommendations seek to return the Budget to surplus through substantial savings and would also see the Commonwealth Government give up \$25 billion of income tax revenue and end its involvement in an enormous range of areas and pass responsibility to the states.

Of major concern to ALGA are the recommendations in Volume 2 (recommendations five and 22) that the Commonwealth end its funding for local government, including the Financial Assistance Grants (FAGs) program and the Roads to Recovery (R2R) program. The Report also recommends an end to Regional Development Australia Committees and that the Commonwealth leaves regional development issues to the state and local government.

The Federal Government provides a total of \$2.2 billion per annum to councils across the country through the FAGs program. It is the Government's cornerstone program for local communities. The end of the program, which was put in place almost 40 years ago, would have a catastrophic impact on the level of local infrastructure and services in every local community.

The Audit Commission has proposed that the FAGs would no longer be necessary as sufficient revenue would be available to state governments which could then determine whether any funds are passed on to councils. Given the priorities which state governments face in areas such as health, education and public transport, individual councils may well find it challenging in securing sufficient funds to meet local infrastructure and service needs.

The end of the R2R program, which both major parties had promised to extend to 30 June 2019, would strip \$350 million a year in road funding from local communities with potentially

devastating consequences for productivity, road safety and general access, particularly in regional communities. The promised Bridges Renewal Program is also at risk under the Report's recommendations.

# COMMENT

Several emails have been going around expressing concern over the Commonwealth Audit Commission's Report e.g.

"...It is something that we will need to ensure comes through the LG's to the Zone so that the State has a strong position against these recommendations...."

"...This is a very serious matter and whilst, at the moment, the Commission of Audit Report is only advice to the Government, it has the potential to be adopted. We do need to be on the front foot..."

"...Whilst it seems the Commission of Audit is saying it recommends the Financial Assistance Grants (FAGs) be dropped in favour of paying the money directly to the states and allowing them to make the disbursements to local government, you don't have to be Einstein to work out that it will eventually become a competitive process to get the money out of the consolidated budget and will not be not based on horizontal equalisation (The distribution of Commonwealth Government Financial Assistance Grants is for local government purposes, to achieve equitable levels of services, by reasonable effort) as is currently the case. I'll bet, any money coming from the state will be tied to projects and not untied as is the case with our current FAG's receipts..."

The key principle regarding recommendations 5 and 22 is that the Commonwealth should give the States access to the Commonwealth Personal Income Tax base and that the Commonwealth lower its Personal Income Tax rates to allow room for the States to levy their own income tax. The impact of lower revenue for the Commonwealth would be offset through an equal reduction in funding in other financial assistance payments to the States.

The premise is that this in turn would see the States make greater use over the longer term of access to the Personal Income Tax base to fund their expenditure responsibilities including support for local government (page 109 Phase Two Commission of Audit Report).

# Roads to Recovery Funding (R2R)

The Deputy Prime Minister (Warren Truss) and in his capacity as the Minister for Infrastructure and Regional Development (this portfolio is also responsible for local government) gave a speech to the National Press Club on 30 April 2014 regarding infrastructure and regional of development. copy the speech be found his website Α can on (http://www.warrentruss.com/speeches.php?id=156).

In this speech he did advise the Government has renewed its commitment to Roads to Recovery and locked this in at \$1.75billion over the next five years. Also, \$300m has been set aside for the Black Spot (road) Programme and also \$300m for the Bridges Renewal programme.

In regards to Roads to Recovery, the Deputy Prime Minister points out in his speech:

Labor and the Greens are the ones playing games with this funding. To date, they
have opposed legislation regarding the next lot of R2R. He goes on to say, if the
legislation is not passed by the Senate by 30 June, 2014 – then the programme will
be road kill.

Please note that the author has not had time to substantiate that this is the case regarding the opposition parties. However, the Bill to amend the *Nation Building Program (National Land Transport) Act 2009* to provide for the extension of R2R is currently before Parliament;

• That of the 17 seats that gave the coalition government at the last election, 11 of these came from the regional areas. This is a very pointed comment, and may well be aimed not only at the opposition parties, but the coalition partner as well.

It should also be remembered that many politicians on both sides of the political fence have time and time again at the National Roads Congress and other forums espoused long and hard the virtues of the Roads to Recovery Programme including the minimal cost involved to administer the program (2.5 FTEs).

The Deputy Prime Minister then went on to announce a Community Development Program worth \$342m and the rolling out next year of \$1 billion National Stronger Regions Fund. The assumption here is that either Regional Development Australia (RDA) or equivalent would manage this funding.

Further to the above, in the 2014/15 Commonwealth Budget handed down on 13 May 2014, it clearly shows the Government's commitment to Roads to Recovery, including the Forward Estimates under Programme 1.1 Infrastructure Investment (Department of Infrastructure and Regional Development).

# Financial Assistance Grants (FAGS)

The Financial Assistance Grants (FAGS) is key funding that the Commonwealth provides to Local Government across Australia. The funding provided is determined by the Commonwealth Grants Commission under the *Local Government (Financial Assistance) Act 1995* using what is referred to horizontal fiscal equalisation and allocated to the States/Territories for redistribution to the local governments.

Former Prime Minister, Gough Whitlam was the architect of FAGS and had it implemented as a key funding program because he was concerned with how the States and Territories were handling Local Government from a funding view point.

The Howard Government was also very active in trying to find ways to get funding in a more streamlined fashion to Local Government, hence the establishment of the Roads to Recovery Programme and the support for VROCs (as a less formalised way of getting money to bypass the States etc. Some VROCs have/were successful and others were not).

It should also be noted, that from a WA perspective, the calculation for the allocation of the CLGF is based on the same methodology used for FAGS. So, the methodology is quite sound.

In the 2014/15 Commonwealth Budget handed down on 13 May 2014, it clearly shows the Government's commitment to FAGS, including the Forward Estimates under Programme 3.2 Local Government (Department of Infrastructure and Regional Development). This funding in effect is frozen for three years before indexing is resumed.

In hand with the above, there has been the discussion, and support, since 2008 for the financial recognition of Local Government within the Constitution. This is so that FAGS, R2R and other programs can continue to Local Government and has been clearly supported on both sides of the political fence at the Commonwealth level.

It should also been noted that both the Treasurer and the Prime Minister have said on a number of recent news reports that the Commission of Audit is just that, and many of the recommendations, politically – would be hard to implement.

Having stated the above comments and onions I would still suggest the Commonwealth Audit Commission's recommended changes to how Local Government is funded is probably the single biggest threat to the survival of small, rural Shires and is another strong tool for the State Government to implement structural reform if they are to control and distribute funding to local government.

The other concern I have is if the States are given to power to distribute funds to local government authorities it will result in yet another bureaucratic process, with funds being syphoned away from the local governments to the State for them to administer and distribute these funds.

# Regional Development Australia Committees

With regard to the future of the Regional Development Australia committees (page 91 Phase Two Commission of Audit Report), the author is not sure what this means at this point. It may mean that the Government will leave RDAs alone or that Infrastructure Australia may take over the role of regional development. The other matter to consider is that a number of RDAs in Western Australia work closely with the Regional Development Commissions to secure key outcomes.

# STATUTORY ENVIRONMENT

The Western Australian Local Government Grants Commission (the Commission) is a statutory body established by State legislation, the *Local Government Grants Act* 1978.

Its principle function is the making of recommendations to the State Minister for Local Government on the allocations of "General Purpose Grants" amongst 138 local governments in WA. These General Purpose Grants are the State's cash entitlement for financial assistance from the Commonwealth Government, paid in equal quarterly instalments for a financial year, *under the Australian law, Local Government (Financial Assistance) Act 1995.* 

The distribution of Commonwealth Government Financial Assistance Grants is for local government purposes, to achieve equitable levels of services, by reasonable effort.

#### June 2014 Ordinary Council Meeting (OCM)

As the Shire President and CEO will be at the National General Assembly of Local Governments Conference to be held in Canberra from the 15th - 18th June 2014 we will not be able to attend the OCM scheduled for the 18<sup>th</sup> June 2014.

A Staff Recommendation below seeks approval to defer the June OCM by one week to the 25<sup>th</sup> June 2014.

# Northern Country Zone – Motion

The President of the Northern Country Zone of WALGA (Cr Karen Chappel) has suggested a common resolution from all member local governments to protest the Commission of Audit recommendation. The intention would then be to advise the Western Australian Local Government Association (WALGA) of the Zones position and for this to included as an agenda item at the WALGA AGM in August 2014. I concur with this approach and have included the common resolution as one of the Staff Recommendations below.

# POLICY IMPLICATIONS

No existing Policies or Procedures affected by the proposed Commonwealth Audit Commission Report to change the Commonwealth's process for funding Local Government.

Policy 9.10.1 Conferences, Meetings, Training, Etc.

This policy states:

Notices inviting Council to nominate delegates to conferences, meetings, training, etc and similar occasions be brought to Councillors attention.

Any Councillor who wishes to represent Council at such an event shall request nomination at a Council meeting.

Council shall decide by resolution to nominate such representatives as Council may consider is appropriate.

Due to the urgency associated with this issue the Shire President sent out an email to all Elected Members advising of the need for him and the CEO to attend the National General Assembly of Local Governments Conference to be held in Canberra from the 15th - 18th June 2014. Retrospective endorsement of this decision is part of the Staff Recommendations below.

# FINANCIAL IMPLICATIONS

The financial ramification to the Shire of Chapman Valley could be significant. Council's 2013/2014 Grants were:

~	General Purpose Grant -	\$296,047
~	Local Roads Grant -	\$494,954
	Total	\$791,001

Council's Rate Revenue for 13/14 is \$2,073,348 therefore to cover the total loss of this revenue stream from Council's Budget would equate to an increase of approximately 38% in Rates.

I am sure the situation of 100% of the General Purpose & Local Roads Grants received from the Commonwealth being totally removed by the State is unlikely; however, these figures do indicate how local government authorities (specifically small rural Shires) would find it increasing difficult to survive if any form of reduction is implemented.

To reiterate how this will affect smaller local governments more than the larger local governments the following are comparative figures for the Greater City of Geraldton:

~	General Purpose Grant	-	\$3,769,815
~	Local Roads Grant	-	\$1,923,054
	Total		\$5,692,869

The City's 2013/2014 Budgeted Rate Revenue is \$37,847,428, which would equate to an increase of approximately 15% increase in Rates Revenue to cover the total loss of these grants. A significant increase, yet sustainable.

Again, I must reiterate, I doubt there will be a total removal of these Grants. However, if the grants do become contestable, then the larger local government authorities will be better placed to receive these grants than the smaller authorities.

# STRATEGIC IMPLICATIONS

I suppose it is obvious that any changes to the FAGs process to fund local government authorities across the nation basically renders the newly adopted Integrated Planning and Report Framework the State Government has recently legislated as being totally irrelevant.

It is impossible to have Community Strategic Plan or Corporate Business Plan, supported by Long Term Financial Plans, Asset Management Plans and Workforce Plans if the FAG component of a local governments revenue is under jeopardy or is to become contestable (i.e. unknown from year to year).

# VOTING REQUIREMENTS

Simple Majority

# COUNCIL RESOLUTION / STAFF RECOMMENDATION

# MOVED: CR WARR

# SECONDED: CR FARRELL

# Recommendation 1

The Chief Executive Officer work with the Northern Country Zone to develop a common resolution(s) to oppose the recommendations of the Commission of Audit regarding funding distributions of Commonwealth grants to local governments. The joint notice of motion from the Northern Country Zone to be submitted to the WALGA State AGM for consideration.

# **Recommendation 2**

Council endorse the action of the President to authorise his and the CEO's attendance at the National General Assembly of Local Governments Conference to be held in Canberra from the 15th - 18th June 2014.

# **Recommendation 3**

Council defer the June 2014 Ordinary Council Meeting to Wednesday 25<sup>th</sup> June 2014 and advertise this accordingly.

Voting 8/0 CARRIED Minute Reference 05/14-8

AGENDA ITEM:	9.3.2
SUBJECT:	CHAPMAN VALLEY BUSH FIRE NOTICE 2014/15
PROPONENT:	SHIRE OF CHAPMAN VALLEY
SITE:	SHIRE OF CHAPMAN VALLEY
FILE REFERENCE:	601.08
PREVIOUS REFERENCE:	NA
DATE:	21 MAY 2014
AUTHOR:	MAURICE BATTILANA

#### DISCLOSURE OF INTEREST

Nil

# BACKGROUND

The Chapman Valley Bushfire Brigades Group Management Advisory Committee met at the Shire of Chapman Valley Council Chambers on Monday 7<sup>th</sup> April 2014. At this meeting the Committee reviewed the Bush Fire Notice and recommended the following amendments to this Notice.

MOVED: Trevor Royce SECONDED: Craig Mincherton

The Committee recommend Council endorse the existing Bush Fire Notice with the following amendments:

*i.* Replace existing wording within the Notice referring to firebreaks in town sites to read:

#### TOWN SITES

(Including Western Region Estates, e.g. Parkfalls Estate, Dolby Creek Estate, Harbour Lights Estate, Wokarena Estate, Coffee Pot Estate and Waggrakine locality)

On or before 21<sup>st</sup> October all town lots within town sites of Chapman Valley are required to be treated as follows:

Where the area of the land is up to 3,000m2 the property must be cleared, mowed, slashed to a MAXIMUM height of 10cm all flammable material.

Where the area of land is over 3,000m2, a firebreak must be provided not less than 2 metres in width inside and along the whole of the external boundaries of the property owned or occupied and all flammable materials must cleared a distance of 3 metres from all buildings and/or haystacks situated on the land and maintained free of such material until the 15<sup>th</sup> March.

All dead trees, shrubs must be removed from block unless application is made to retain dead trees, shrubs prior to 21 October and approved. Exemptions will only be considered if presented in writing by 21 October.

If it is considered for any reason to be impracticable to clear firebreaks as required by this notice, or is you consider natural features render firebreaks unnecessary, you may make your case in writing to the Shire.

Flammable material does not include distinct clusters of vegetation remote from boundaries and assets that in the opinion of the Fire Control Officer do not constitute an unacceptable fire risk."

Note: In Parkfalls Estate no ploughed or rotary hoed breaks to be permitted

*ii.* Remove WAFM 90.9 and Radio West 864 AM from the Harvest Ban broadcast list and replace with 98.1FM and 96.5FM under the condition these radio station actually air the Harvest Ban information.

iii. Further review of the Notice be undertaken in regards to its relevance and practicality for the Estate Areas in the Western Regions of the Shire and be brought back to the next Bushfire Brigades Management Group Advisory Committee Annual General Meeting in 2015 for consideration

> Carried Voting 7/0 Minute Ref: BFB 4/14-03

At the April 2014 OCM the following was resolved:

MOVED: CR ROYCE

SECONDED: CR MALUISH

Council:

- 1 Receives the minutes of the Chapman Valley Bushfire Brigades Group Management Advisory Committee meeting of 7<sup>th</sup> April 2014 and any recommendation within; and
- 2 The 2014/2015 Firebreak notice as presented be deferred and bought back to May 2014 Council meeting for further consideration.

Voting 8/0 CARRIED Minute Reference 04/14-12

# COMMENT

It appears the Shire of Chapman Valley's Bush Fire Notice has been amended in recent times to reflect the requirements of the Shire and to create some consistencies with the City of Greater Geraldton's Notice conditions, specifically in regards to firebreak conditions in designated areas. The Table below identifies the similarities:

(Tov (Note: In Parkfalls	upman Valley vnsites) Estate no ploughed or aks to be permitted)	City of Greate	r Geraldton
(Townsites) Up to 0.30ha (i.e. up to 3000m2) (Townsites) Over 0.30ha (i.e. over 3000m2)	Cleared, mowed, slashed to a maximum height of 10cm. Firebreak must be provided not less than 2 metres in width inside and along the whole of the external boundaries of the property owned or occupied and all flammable materials must cleared a distance of 3 metres from all buildings and/or haystacks situated on the land and maintained free of such material until the 15 <sup>th</sup> March	Small Lots Up to 0.40ha (i.e. up to 4,000m2) Residential & Special Rural/Rural Residential/Rural Smallholdings 0.40ha to 5.0ha (i.e.4,000m2 to 50,000m2)	Mowed, slashed to a maximum height of 7.5cm. Plowing & rotary hoeing not permitted Fire breaks must be mineral earth (bare earth) a minimum of 3 metres wide and have minimum overhead clearance of 4 metres or have flammable material graded, mowed or slashed to a maximum height of 7.5cm over the entire property (excluding managed vegetation such as ornamental trees, distinct islands of vegetation remote from boundaries and assets. All structures and buildings must have a minimum of 3 metres clearance of all
Rural Land	Firebreaks must be provided not less than	Broadacre Farming or Lots over 5ha	flammable material. Mineral earth firebreaks installed

2 metres in inside and alor whole of the et boundaries of properties own occupied. When is not practicab firebreaks mus provided as ne possible to, and such boundaries	xternal the ed or re this ble the st be ear as within	within 20 metres inside and along the whole external boundary of land held in contiguous ownership. Fire Break must be a minimum of 3 metres in width and have a minimum overhead clearance of 4 metres. All structures and buildings must have a minimum of 3 metres

Full copies of both the Shire of Chapman Valley and City of Greater Geraldton Fire Notices are attached to this report for Council information. (Attachment 1 & 2)

One of the concerns raised by Council was the issue of some properties within the Parkfalls Estate being in excess of 0.30ha (i.e. 3,000m2) which would make it difficult for these properties to adhere to the condition of the notice where "*In Parkfalls Estate no ploughed or rotary hoed breaks to be permitted*"

The range of property sizes within the Parkfalls Estate Improvement Plan area is from 0.4000ha (4,000m2) to 3.7257ha (37,257m2). This range makes it very difficult to word the Fire Notice to cater for such a vast range of property sizes. I would have thought the owners of properties greater than 3.0ha (30,000m2) would have preferred to install ploughed or rotary hoed breaks in preference to slashing the entirety of this lot to a maximum height of 10cm. It may also be the case of owners with lot sizes even small may prefer the firebreak option (i.e. 2.0ha). It will be noted the City offer this option to all properties greater than 0.40ha (4,000m2).

To ensure there is consistency across boundaries, specifically in regards to the residential, special rural, rural residential and small holdings areas I believe the standards set by the City of Greater Geraldton would suit the needs of this Shire. The obvious difference is property owners in Parkfalls Estate would have the option of mowing, slashing or bear earth firebreaks.

The question is why Parkfalls Estate needs to be different from other similar type Estates across this Shire or its neighbours. I understand the issue of wind erosion and dust from bear earth firebreaks, yet this is not dissimilar to other estates along this coast.

It must be clearly understood the purpose of the local government Fire Notice is to ensure management of fire fuel loads and not dust suppression. If the City of Greater Geraldton's Fire Notice standards adequately address the fire management requirements of their district I would have thought the same would be case if the same (or similar) standards were introduced in this Shire.

The other significant concern is the ability to legally enforce a Fire Notice, which is inconsistent across similar areas (e.g. Parkfalls currently has different conditions to Dolby Creek, Harbour Lights and Wokarena, yet the basically adjoin each other).

# STATUTORY ENVIRONMENT

- Local Government Act 1995 & associated Regulations;
- Bushfire Act, 1954

# POLICY IMPLICATIONS

Council's Fire Notice is a legally enforceable position of the Shire

# FINANCIAL IMPLICATIONS

No foreseen affect on Council's general finances.

# • Long Term Financial Plan:

No foreseen affect on Council Long Term Financial Plan.

# STRATEGIC IMPLICATIONS

Objective	Strategy	Outcome	Partners
We need good services to support our development as a Shire	Maintain existing services and facilities	Essential services help us to grow and prosper as a community	State government Industry Community Shire of Chapman Valley

# VOTING REQUIREMENTS

Simple Majority

# COUNCIL RESOLUTION / STAFF RECOMMENDATION

# MOVED: CR FORRESTER

# SECONDED: CR MALUISH

Adopts the 2014/2015 Firebreak Notice with the following amendments

i. Replace existing wording within both the *Townsite* and *Rural* sections of the existing Notice with the following:

Small Lots	Mowed, slashed to a maximum height of 7.5cm. Mineral
Up to 0.40ha	earth (bare earth) firebreaks not permitted.
Residential & Special Rural/Rural Residential/Rural Smallholdings 0.40ha to 5.0ha	Fire breaks must be mineral earth (bare earth) a minimum of 3 metres wide and have minimum overhead clearance of 4 metres or have flammable material graded, mowed or slashed to a maximum height of 7.5cm over the entire property (excluding managed vegetation such as ornamental trees, distinct islands of vegetation remote from boundaries and assets).
	All structures and buildings must have a minimum of 3 metres clearance of all flammable material.
	All dead trees, shrubs must be removed from block unless application is made to retain dead trees, shrubs prior to 21 October and approved. Exemptions will only be considered if presented in writing by 21 October.
	If it is considered for any reason to be impracticable to clear firebreaks as required by this notice, or is you consider natural features render firebreaks unnecessary, you may make your case in writing to the Shire.
Broadacre Farming or Lots over 5ha	Mineral earth (bare earth) firebreaks installed within 20 metres inside and along the whole external boundary of land held in contiguous ownership.
	Fire Break must be a minimum of 3 metres in width and have a minimum overhead clearance of 4 metres.
	All structures and buildings must have a minimum of 3 metres clearance of all flammable material.
	If it is considered for any reason to be impracticable to clear firebreaks as required by this notice, or is you consider natural features render firebreaks unnecessary, you may make your case in writing to the Shire.

ii. Remove WAFM 90.9 and Radio West 864 AM from the Harvest Ban broadcast list and replace with 98.1FM and 96.5FM under the condition these radio station actually air the Harvest Ban information

# Voting 0/8 MOTION LOST Minute Reference 05/14-9

# COUNCIL RESOLUTION / STAFF RECOMMENDATION

#### MOVED: CR FORRESTER

# SECONDED: CR WARR

Adopts the 2014/2015 Firebreak Notice with the following amendments

I. Replace existing wording within the *Townsite* sections of the existing Notice with the following:

Small Lots Residential & Special Rural/Rural Residential/Rural Smallholdings Up to 3.0ha	<ul> <li>Mowed, slashed to a maximum height of 7.5cm. Mineral earth (bare earth) firebreaks not permitted.</li> <li>All structures and buildings must have a minimum of 2 metres clearance of all flammable material.</li> <li>All dead trees, shrubs must be removed from block unless application is made to retain dead trees, shrubs prior to 21 October and approved. Exemptions will only be considered if presented in writing by 21 October.</li> <li>If it is considered for any reason to be impracticable to clear firebreaks as required by this notice, or is you consider natural features render firebreaks unnecessary, you may make your case in writing to the Shire.</li> </ul>
Residential & Special Rural/Rural Residential/Rural Smallholdings 3.0ha plus	Fire breaks must be mineral earth (bare earth) a minimum of 3 metres wide and have minimum overhead clearance of 4 metres or have flammable material graded, mowed or slashed to a maximum height of 7.5cm over the entire property (excluding managed vegetation such as ornamental trees, distinct islands of vegetation remote from boundaries and assets). All structures and buildings must have a minimum of 3 metres clearance of all flammable material. All dead trees, shrubs must be removed from block unless application is made to retain dead trees, shrubs prior to 21 October and approved. Exemptions will only be considered if presented in writing by 21 October.
	If it is considered for any reason to be impracticable to clear firebreaks as required by this notice, or is you consider natural features render firebreaks unnecessary, you may make your case in writing to the Shire.

i. Remove WAFM 90.9 and Radio West 864 AM from the Harvest Ban broadcast list and replace with 98.1FM and 96.5FM under the condition these radio station actually air the Harvest Ban information

# Voting 8/0 CARRIED Minute Reference 05/14-10

Reason for deviation – Council required to condition to slash properties under 3.0ha to be retained within designated town site areas of the Shire.



	-
	~
	~
	-
	_
	-
-	5
	0
	0 0
	D D
	D D
	p
	p p
The second	D D D
and the second se	D D D
and the second se	bou
	bou
and the second se	bgu
Name and Address of the owner	gung
The summer of the	nng (
(Harrison and and and and and and and and and an	gung
Chine and the	inng (
All and and	) Guns
The second second	sting (
The second second	sung (
and the second second	sung (
the second second	sting (
and the second second	sung (
and the second second	) Guitse
and the second second	esting (
and the second se	esting (
and the second second	esting (
and the second se	esting (
and the second se	/esting (
and the second se	vesting (
and the second se	vesting (
and the second se	vesting (
and the second se	vesting (
and the second se	vesting (
and the second se	rvesting (
and the second s	rvesting (
and the second se	Irvesting (
and the second se	irvesting (
and the second se	arvesting (
and the second s	arvesting (
and the second se	arvesting (
and the second s	arvesting (
and the second s	arvesting (

S

- No harvesting operations are permitted on Christmas Day, Boxing Day and New Years Day. A separate fire fighing fire appliance is required to be present in any paddock being harvested, chaining , raking stubble straw baling and associated alled activities during restricted and prohibited periods. The fire fighting unit must be in a stare of readiness and have a minimum capacity of 400 lirres of water, a powered pump and hose. The farm fire fighting unit should be parked on bare ground in or near the harvesting or working area.
- 2. A Harvesting and Movement Ban and Use of Internal Combustion Engines (except for the watering and movement of stock) will be imposed when the actual weather conditions reach a Fire Danger rating of thirty five (35) on the maximum wind speed at the weather stations of two (2) bush fire brigades All such bans are at the discretion of the Chief Bush Fire Control Officer or a duly appointed person.

# HARVEST BAN INFORMATION LINE

# 08 9478 5677

If a barn has been imposed, all persons registered will be sent a text message advising of details. All barns will still be broadcast on radio:

ABC State wide AM

WAFM 90.9

Radio West 864 AM

Note—Attrotion of landworters is charger to the fast that their order address for preserving at firthwarder in stituations adher than lowendingly until property bounded and properties and approach The Chief Both Fire Canonal Officer and apprinted Fire Control Officers have been and/ortend to ad for Canonal in this matter.

# F4ILURE TO INST4LLAND MAINTAIN FIREBREAKS IN ACCORDANCE WITH THIS NOTICE MAY RESULT IN A \$5000 PENALTY

# BUSH FIRES ACT 1954 AS AMENDED

Notice is hereby given to all landowners/occupiers within the Shire of Chapman Valley that fire-breaks must be installed for Zone 2 by 1st October and Zone 4 by 21st October and maintained of flammable material as per requirements in relation to Section 33 of the above

PROPERTIES WILL BE INSPECTED TO ENSURE COMPLIANCE WITH COUNCILS REQUIREMENTS

# TOWNSITES

# (Including Parkfalls Estate, Dolby Creek Estate, Harbour Lights Estate, Coffee Pot Estate and Waggrakine locality)

On or before 21st October all town lots within the town sites of Chapman Valley are required to be treated as follows. Where the area of the land is 3,000m2, the property must be cleared, mowed, alsabed to a MAXIMUM height of 10 cm of all flammable material. Where the area of the land is 3000m2 or more, a fitebreak must be provided not less than 2 metters in width inside and along the whole of the external boundaries of the properties owned or occupied and all flammable material must be cleared a distance of 3 metres from all buildings and/or haystacks situated on the land and maintained free OS such material until the 15th Masch.

# In Parkfulls Estate no ploughed or rotary hoed breaks to be nemited

For the purpose of this notice trees, shrubs and plants do not constitute flammable material. All wattle bush must be removed from block unless applications is made to retain wattle price to 21 October and approved. Exemptions will only he considered if presented in writing by 21 October 2013. If it is considered for any reason to be impracticable to clear firebreaks as required by this notice, or if you consider natural features render firebreaks unmercesary, you may make your case in writing to the Shire Flammable material does not include distinct chaeters of vegetation remote from boundaries and assets that in the opinion of the Fire Control Officer do not constitute an unacceptable fire risk.

# FUEL PUMPS (FUEL DEPOTS)

On or before the 21st October all grass and similar material is to be cleared from such places where drum ramps are located and where drums compty or full, are stored and such areas to be maintained cleared of grass and similar flammable material until 15th March

# FARM BUILDINGS AND UNATTENDED ELECTRIC MOTORS AND HAY STACKS

Fire breaks at least 2 metres in width completely surrounding and not more than 20 metres from the perimeter of any building, group of buildings or haystacks, All flammable material must be removed from an area 3 metres in width immediately surrounding the building. All flammable material must be removed from an area 3 metres in width immediately surrounding an unattended electric motor sin

# UNATTENDED FUEL OPERATED MOTORS

All flammable material must be removed from an area 2 metres in width immediately sucrounding an unattended fuel operated motor whether the motor is intended to be used or not.

# RURAL LAND

Firebreaks must be provided not less than 2 metres in width inside and along the whole of the external boundaries of the properties owned or occupied; where this is not practicable the firebreaks must be provided as near as possible to, and within, such boundaries

# BARBEQUES AND INCINERATORS

Gas and electric harbeques are permitted any time. Solid fuel barbeques and incinerators are PROHIBITED on days of VERY HIGH FIRE DANGER or above .

# PENALTY

The penalty for failing to comply with this notice is a fine of up to \$250 and a person in default is also lishle , whether prosecuted or not, to pay the cost of performing the work in this notice, if it is not carried out by the owner or occupier by the date required by this notice



Attachment 2





# 2013 – 2014 FIRST & FINAL FIREBREAK NOTICE

# PLAY YOUR PART IN KEEPING THE COMMUNITY SAFE FROM BUSHFIRES

This Firebreak Notice applies to all properties owned by you in the City of Greater Geraldton



Fire protection measures throughout the City of Greater Geraldton (Excluding Mullewa areas for which a separate brochure provides details) must be completed by 5 October 2013 and maintained until 1 May 2014. This includes requirements for :

- Small lots under 0.4 ha regardless of whether the land is vacant or has a building.
- Residential and Special Rural/Rural Residential/ Rural Smallholding lots between 0.4 ha and 5 ha.
- Broadacre farming and lots over 5 ha.
- Structures and buildings on all categories of land.

Fire protection measures are essential to help slow the rate of spreading fires and to allow clear lines of vision, safer access and navigation for volunteer bush fire fighters whilst fire fighting.

To prevent an infringement and to play your part in keeping the community safe, please take care of the work yourself or book a contractor now!



# THE BUSH FIRES ACT 1954

# City of Greater Geraldton Firebreak and Fire Prevention Order

As a measure to assist in the control of bush fire, or to prevent the spread or extension of a bush fire which may occur, all owners and occupiers of land within the City of Greater Geraldton local government area are required by 5 October in each year to clear firebreaks or take measures in accordance with this notice and maintain those firebreaks and measures in accordance with this notice up to and including 1 May 2014.

Pursuant to the powers contained in Section 33 of the Bush Fires Act 1954, you are hereby required to undertake fire prevention measures as prescribed in FIREBREAK STANDARDS (Fire Prevention - Minimum Standards) of this publication. Please read this guide carefully for the correct standards that apply to your property.

# For any queries, please contact Community Law and Safety during office hours on 9956 6600.

In addition to the requirements of this Notice, the City may issue separate special orders to owners or occupiers if additional hazard reduction is considered necessary.

# **FIREBREAK STANDARDS**



# City of Greater Geraldton Fire Prevention - Minimum Standards

Small lots (under 0.4ha) - regardless of whether the land is vacant or has a building.

# 5 October 2013 to 1 May 2014:

- Blocks must have flammable material, mowed or slashed to a maximum height of 7.5cm – ploughing and rotary hoeing are not permitted.
- All wattle bush must be removed from block unless application is made to retain wattle prior to September 15 and approved. (See exemptions).
- All structures and buildings must have a minimum of 3 metres clearance of all flammable material.



Vacant residential lot showing grass and wattle regrowth requiring slashing/mowing.

Example of correctly slashed vacant residential lot.

# FIREBREAK STANDARDS (CONTINUED)

# Residential and Special Rural/Rural Residential/ Rural Smallholding lots between 0.4 and 5ha

# 5 October 2013 to 1 May 2014:

- Firebreaks must be mineral earth (bare earth) a minimum of 3 metres wide and have a minimum overhead clearance of 4 metres or have flammable material graded, mowed or slashed to a maximum height of 7.5cm over the entire property (excluding managed vegetation such as ornamental trees, distinct islands of vegetation remote from boundaries and assets).
- All structures and buildings must have a minimum of 3 metres clearance of all flammable material.





# **FIREBREAK STANDARDS (CONTINUED)**

# Broadacre farming or lots over 5ha

# 5 October 2013 to 1 May 2014:

- Mineral earth firebreaks installed within 20 metres inside and along the whole external boundary of land held in contiguous ownership.
- · Firebreaks must be a minimum of 3 metres in width and have a minimum overhead clearance of 4 metres.
- · All structures and buildings must have a minimum of 3 metres clearance of all flammable material.

# Fuel and/or Gas Depots

no visible firebreak.

 Owners or occupiers of land on which any storage container is used to contain liquid fuel or gas, including land on which any ramp or supports are constructed shall have a 5 metre flammable material-free area surrounding the container.





#### Midwest Mulching & Mowing: Mulching, firebreaks Mob: 0429 341 306

JD Yates: Slashing, firebreaks, spraying Mob: 0428 788 897

Aussie Tree Services: Ph: 9964 2200 Mob: 0428 382 800

Ivey Contracting: Grading and other Mob: 0428 840 935 Ph: 9938 3250

Marsden's Bobcat & Truck: Slashing, mulching, mineral breaks Mob: 0409 842 209

Parkfalls Mowing: Mowing and ploughing firebreaks Mob: 0429 416 681

Rocksgone: Mulching/creating firebreaks on very rocky areas Mob: 0429 203 039

Tony Hooper: Slashing Mob: 0403 178 027

Woorree Stock Feeders: (Ken O'Malley) Slashing and ploughing Mob: 0428 215 493

These details are provided in good faith by the City of Greater Geraldton for public reference - no responsibility is taken for the accuracy or content of the information or the services provided by the contractors. More contractors may be found in the local directory. The engagement of a contractor is an agreement between the landowner and the contractor. Therefore it is for the landowner to consider whether a contractor is suitable or otherwise; and to check that the contractor has appropriate insurances in place applicable to the nature of the works they perform.

Contractors who wish to be added or removed from the Local Contractors list should contact Community Law and Safety in writing before April 1st of any year.



# **FIREBREAK INSPECTIONS & PENALTIES**



# Fire Prevention - Protect the people and properties in your neighbourhood.

**Firebreaks** prevent fire from spreading; allow entry for fire fighting vehicles and provide a break from which back burning (when authorised) can take place to control a fire. Firebreaks can also provide protection and an escape route for fire fighters.

# **KEY DATES**

- 15 September 2013 Deadline for applying (in writing) for exemptions.
- 5 October 2013 All fire prevention measures must be completed and then maintained until 1 May 2014 (or within 14 days of becoming the owner or occupier, should this be after that date).
- 6 October 2013 Fire prevention work inspections carried out by Rangers - Infringements for noncompliance will be issued from this date.
- 1 May 2014 End of firebreaks and fire prevention maintenance period.

**Exemptions** will only be considered if presented in writing by 15 September 2013. If it is considered for any reason to be impractical to clear firebreaks as required by this notice, or if you consider natural features render firebreaks unnecessary, you may make your case in writing to the City of Greater Geraldton.

**Penalties** apply to persons who fail to comply with the requirements of the City of Greater Geraldton Firebreak Notice. This could be an infringement notice or prosecution. Where the owner fails to comply with the requirements of this notice, the City may engage a contractor to carry out the required work at the cost to the owner or occupier. If contractors cannot attend to your work prior to the 5 October deadline; to avoid prosecution you must provide evidence that you made a booking with them prior to 5 October. The infringement penalty for failure to maintain a firebreak (fire prevention work) as per firebreak order is \$250.



# **BURNING CONTROL AREAS**

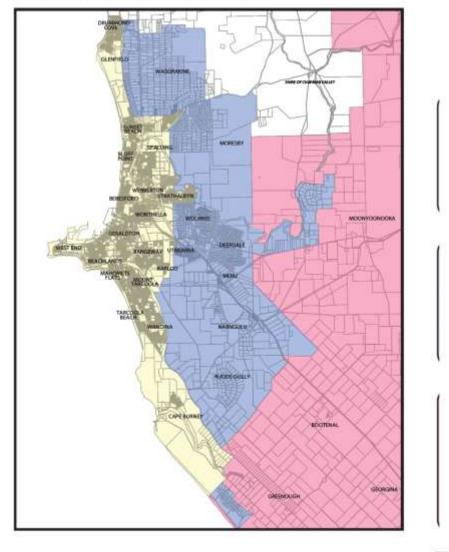
# **Burning Control Areas**

There are three Burning Control Areas (BCA) within the City of Greater Geraldton (CGG). These areas are:

- The CGG Generally/Central Built Up Burning Control Area (shown in yellow on the Burning Control Area Map) and Walkaway township;
- The CGG Generally Semi Rural Rural Burning Control Area (shown in blue on Burning Control Area Map) and Walkaway semi-rural; and
- The Generally Broadacre Farming Burning Control Area (shown in pink on Burning Control Area Map).

# Note - Mullewa area subject to different controls

This is a guide only for your reference. Please contact CGG Community Law & Safety on 9956 6600 for more information.



# **PERIODS & PERMITS**

# All BCAs (Excluding all Mullewa areas)

19 October in one year to 14 March in the following year: All burning is strictly prohibited.

# **Generally Central/Built Up Areas**

15 March 2013 – 18 October 2013. Restricted Burning. A permit is required for any burning in this area. An on site inspection by a Fire Control Officer is mandatory for permits in this area.

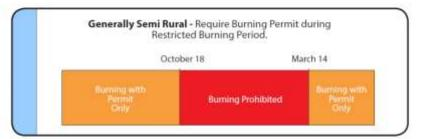
# **Generally Semi Rural Areas**


Burning Permits are required (Inspection is at FCO's discretion) between March 15 2013 to 18 October 2013.

# **Generally Broadacre Farming Areas**

Permits are required for burning of bush, grass or stubble from 7 September 2013 to 18 October 2013 and 15 March 2014 to 7 April 2014. Burning of bush, grass and stubble only from 8 April 2013 to 7 September 2013 is unrestricted (does not require permit).









# **PERMITS & FIRE CONTROL OFFICERS**

# **Applying for Burning Permits**

Permits can be obtained from the City of Greater Geraldton locations and offices as mentioned below.

You will need to give the lot number and street address of the property on your application. Other conditions may apply. To save time and avoid disappointment you are advised to phone ahead for initial advice regarding permit conditions as permits are only issued where smoke will not be a nuisance to neighbours and surrounding residents, or where other alternatives to burning are considered to be impractical - as determined by Fire Control Officers.

Permits will not be issued where the risk of fire escape is considered to be unacceptably high.

# Permit Issuing

# CGG Civic Centre - Ph: 9956 6600

Cathedral Avenue administration office. Weekdays only between 8.30am and 12pm and 2pm and 4.30pm.

# **Volunteer Fire Control Officers**

# Moonyoonooka

W. Treasure	Mob: 0429 082 200
l. Grant	Mob: 0407 939 730
Waggrakine M. Marsh	Mob: 0458 806 311

# Walkaway

L. Hamersley Ph: 9926 1014 Mob: 0428 939 236

Please remember the Fire Control Officers listed above are volunteers and may not be available at all times. If they are unavailable contact the City of Greater Geraldton.

# When permits become null and void

Your permit is deemed null and void if the Bureau of Meteorology (Ph: 1900 969 905) forecasts a fire danger that is Very High, or higher for the Central West Weather District at the time of the proposed burning.



# **BURNING - RULES & CONSIDERATIONS**



# Prevent Smoke Nuisance

All materials to be burnt must be dry and brown (not damp or uncured), free of any manure, plastics, tyres, and chemical containers, green waste and animal carcasses.

Fines apply if a smoke nuisance is created.

When burning be aware not to create visibility hazards for road users through poor management of smoke. If in doubt, put it out.

# **Alternatives to Burning**

- Green waste is accepted at the Meru Waste Disposal Facility via your sulo bin or trailer.
- Mulching garden refuse (particularly grass clippings, leaves and twigs) can also be used as mulch in the garden to improve soils and the growth of plants. Mobile mulching contractors can be found in the local business directory – they can mulch larger branches and tree trunks.
- Composting of garden waste can be undertaken to produce compost to assist soil fertility.

# **Fire Weather Forecast**

**No Burning** of any type is permitted if the Bureau of Meteorology (Ph: 1900 969 905) forecasts a fire danger that is Very High, or higher for the Central West Weather District at the time of the proposed burning.

For more information visit:

www.bom.gov.au/wa/forecasts/fireswlanddiv.shtml Add this to your internet browser favourites.

# **Barbecues and Camp Fires**

- Gas and electric barbecues are permitted at all times in approved locations.
- Solid fuel barbecues are **prohibited** if the Bureau of Meteorology (Ph:1900 969 905) forecasts a fire danger that is Very High, or higher for the Central West Weather District on that particular day.

 Camping and cooking fires are strictly prohibited on all Recreation, Camping and Recreation and Parklands in the Greenough River- mouth (riverbanks) and Cape Burney areas during the period 19 October in any year to 14 March of the following year. This includes Reserves R20995, R28653, R24420, R7276, R20995, R7276

# When burning is permitted -Considerations and Conditions

- Comply with all permit conditions ticked by your Fire Control Officer.
- Check with the Bureau of Meteorology (Ph:1900 969 905) for current and forecast Fire Danger Ratings. Consider local conditions - don't light a fire on a hot or windy day.
- Don't try to burn more than you can control.
- Neighbours must be advised and considered ensure smoke and sparks will not affect neighbours' washing or open windows or livestock.
- Before burning, cut and rake flammable material from around trees, buildings and fences.
- Burn against the wind (commence lighting from the downwind side of material/bush to be burnt).
- Ensure adequate water is on site to dampen down the fire.



# **TOTAL FIRE BANS**

Total Fire Bans (TFB) may be issued by the Department of Fire and Emergency Services (DFES) for periods of forecast high fire risk weather. During periods of Total Fire Ban any activity likely to cause or result in fire is prohibited. By special conditions some activities may have exemptions to continue their operations. Call **1800 709 355** or visit **www.dfes.wa.gov.au** 

Harvesting and movement of vehicles through paddocks is generally exempted from total fire bans up until the FDI reaches 35 at which time a Harvest Ban should be imposed by the CGG.

# Harvesting Regulations 38A (1) (2) (3)

A fire fighting appliance with a minimum capacity of 400 litres of water must be in any paddock being harvested. Please refer to fire fighting vehicle on definitions page.

# BAN ON USE OF ENGINES, VEHICLES, PLANT OR MACHINERY LIKELY TO CAUSE A BUSH FIRE. (HARVEST & VEHICLE MOVEMENT BAN)

The above ban may be declared by CGG. Fire Control Officers if local actual conditions dictate. Harvest Bans are usually announced on ABC 828 AM Radio however for confirmation contact the CGG. An SMS notification system also assists in advising mobile phones. Contact the CGG. to join the Harvest Ban SMS list.

# **INFRINGEMENT/ PENALTIES**



Failure to produce permit to burn	\$100
Failure to maintain a firebreak as per firebreak order	
Offence relating to lighting a fire in the open	
Failure of occupier to extinguish a bush fire	\$250
Creating a smoke nuisance	\$250
Failure to comply with a Total Fire Ban	
\$250.000 and/or 10 ve	ars iail.

# **Unlawful Lighting of Fires**

Section 32 of the Bushfires Act. Offences of lighting or attempting to light a fire likely to injure. **Penalty: Imprisonment for 20 years.** 



# DEFINITIONS

# **Flammable Material**

All combustible material, dead or alive, in isolation, clusters or aggregation with other combustible materials that, in the opinion of a CGG Fire Control Officer, is likely to fuel a fire.

It includes, but is not limited to:

- Dead leaves, either on the ground or in gutters, fallen branches, long dry grass and weeds;
- Dry vegetative matter on mineral earth firebreaks; and
- Any tree within the Building Protection Zone or branch of a tree that may fall onto a building or, in the opinion of a CGG Fire Control Officer, constitute a fire risk.

It does not include:

- Vegetable patches, tended firewood stacks and timber, landscaped gardens, isolated planted shrubs, established natural or planted trees or patches of vegetation, that in the opinion of a Fire Control Officer, do not constitute an unacceptable fire risk;
- Slashed, mowed or mulched dry vegetative material that is less than 75mm in depth; and
- Distinct clusters of vegetation remote from boundaries and assets that in the opinion of a Fire Control Officer do not constitute an unacceptable fire risk.

# **Building Protection Zone**

Is a fire protection zone:

- (a) in which all flammable material should be totally removed from the zone;
- (b) which comprises an area with a minimum clearance distance in all directions from the walls of the buildings or structures of at least 20 metres on flat land, which is to increase in all directions by 10 metres for every 10 degrees increase in slope;
- which accommodates a turning area for a heavy duty fire vehicle; and
- (d) which complies with the provisions of a Local Government adopted Fire Management Plan (FMP) or Town Planning Scheme (TPS) clause with respect to that property and the effect is such that the requirement under the FMP or TPS stipulates a greater area clear of flammable material or low fuel zone than required under part (b) above.

# **DEFINITIONS (CONTINUED)**



# **Mineral Earth**

A mineral earth firebreak refers to the area being completely clear of everything but soil (bare earth) - can generally be achieved by ploughing or grading or early spraying that allows sufficient time for decomposition of dead grass/vegetation.

# **Fire Fighting Vehicle**

means a motor vehicle that:

- (a) Is capable of carrying at least 400 litres of water; and
- (b) Is fitted with a pump and at least 15 metres of hose with a minimum diameter of 19mm and capable of delivering water through an adjustable nozzle.

# Bush

includes trees, bushes, plants, stubble, scrub, and undergrowth of all kinds whatsoever whether alive or dead and whether standing or not standing and also a part of a tree, bush, plant or undergrowth.



Local Volunteer Bush Fire Brigades work in conjunction with the City of Greater Geraldton Chief Bush Fire Control Officer.





For more information, or any queries relating to this guide: Please contact Community Law and Safety on (08) 9956 6600 Or visit WWW.Cgg.Wa.gov.au

This Firebreak Notice applies to all properties owned by you in the City of Greater Geraldton Meeting adjourned for lunch at 11.55am

Cr Farrell left the meeting at 11.55am

Meeting re-convened at 1.40pm

AGENDA ITEM:	9.3.3
SUBJECT:	ANNUAL TENDERS – 2014/2015
PROPONENT:	CHIEF EXECUTIVE OFFICER
SITE:	SHIRE OF CHAPMAN VALLEY
FILE REFERENCE:	408 TENDERS
PREVIOUS REFERENCE:	N/A
DATE:	21 MAY 2014
AUTHOR:	MAURICE BATTILANA

# DISCLOSURE OF INTEREST

Nil

# BACKGROUND

The purpose of this item is to seek Council endorsement for the Chief Executive Officer to call for tenders for those items identified in the 2014/2015 Adopted Budget which are required to go to tender in accordance with Section 3.57 of the *Local Government Act 1995*.

The Staff Recommendation below does not specifically identify each individual item, rather requests authorisation for the Chief Executive Officer to call tenders on an "as needs" basis in accordance with items identified in the Shire's 2014/2015 Budget.

Section 5.43(b) of the Local Government Act gives Council the ability to delegate the acceptance of tenders up to a specific amount determined by Council.

To expedite Council's 2014/2015 roadwork's program it is necessary to resolve to call tenders for the acquisition of road building material as soon as possible.

# COMMENT

It is a requirement under the Local Government Act and Regulations for Council to resolve to call tenders for the provision of goods and services, which will exceed the \$100,000 (GST Exclusive) threshold. Therefore, as a resolution is required from Council now for the Chief Executive Officer to call tenders for all road building materials I believe it is also appropriate to incorporate all other items, which may be in excess of the tender threshold amount of \$100,000 at the same time.

Tenders will be called at the appropriate time for all items and will come back to Council for final approval and endorsement of the successful tender prior to commencing purchase of any item.

The Staff Recommendation below incorporates a resolution for Council to call tenders for all items identified in the 2014/2015 Budget at the most appropriate time during the financial year, rather than the situation of requiring a separate resolution of Council on each occasion.

# STATUTORY ENVIRONMENT

Local Government Act, 1995. Local Government (Function & General) Regulations 1996

# POLICY IMPLICATIONS

The following Policies will be taken into consideration when Tenders are called for and awarded by Council:

- Policy 5.90 Purchasing; and
- Policy 5.100 Regional Price Preference Policy

# FINANCIAL IMPLICATIONS

All items which require tenders to be called have been identified in the 2014/2015 Budget.

The intent is to obtain the best price for expenditure identified in the 2014/2015 Budget for tender and purchasing of.

# STRATEGIC IMPLICATIONS

To obtain the best possible price for the tender prices for the acquisition of goods and services identified in the 2014/2015 Budget.

# VOTING REQUIREMENTS

Simple Majority

# **COUNCIL RESOLUTION / STAFF RECOMMENDATION**

# MOVED: CR WOOD

# SECONDED: CR FORRESTER

- 1. Council authorise the Chief Executive Officer to call tenders for all items within the 2014/2015 Budget, which require tenders to be called in accordance with legislation.
- 2. Council delegate authority to the Chief Executive Officer, in accordance with Section 5.43(b) of the Local Government Act, 1995, to accept a preferential list of compliant suppliers for road building materials (e.g. gravel pushing, bitumen and aggregate) from tenders received, under the condition that actual expenditures to be incurred by Council does not exceed the amount authorized in the 2014/2015 Budget for these tender items.
- 3. All other tenders are to be brought back to Council for resolution on successful tender.

Voting 7/0 CARRIED Minute Reference 05/14-11

AGENDA ITEM:	9.3.4
SUBJECT:	REVIEW OF DELEGATION REGISTER
PROPONENT:	CHIEF EXECUTIVE OFFICER
SITE:	WHOLE OF SHIRE
FILE REFERENCE:	411.03
PREVIOUS REFERENCE:	06/13-18
DATE:	21 <sup>st</sup> MAY 2014
AUTHOR:	MAURICE BATTILANA

# **DISCLOSURE OF INTEREST**

Nil

# **REPORT PURPOSE**

To allow Council to review the current Delegations Register for delegations to the Chief Executive Officer as required by the Local Government Act 1995:

s5.46 - 'Register of, and records relevant to, delegations to CEO's and employees':

s5.46(2) - At least once every financial year, delegations made under this Division are to be reviewed by the delegator.'

# BACKGROUND

The Shire of Chapman Valley has the following power under the Local Government Act 1995:

- 5.42. Delegation of some powers and duties to CEO
  - (1) A local government may delegate\* to the CEO the exercise of any of its powers or the discharge of any of its duties under
    - (a) this Act other than those referred to in section 5.43; or
    - (b) the Planning and Development Act 2005 section 214(2), (3) or (5).
    - \* Absolute majority required.
  - (2) A delegation under this section is to be in writing and may be general or as otherwise provided in the instrument of delegation.

The Act also allows the Chief Executive Officer to delegate any of his/her powers to any employee; such sub-delegation must be done in writing. The Chief Executive Officer is permitted under the Act to place conditions on any sub-delegation passed onto another employee. Council last reviewed the delegations register at the June 2013 OCM.

Council undertook an extensive review of its Delegation Register in June 2004 to include all the "day to day" aspects of the Shire and this document fully complies with the guidelines identified by the Department of Local Government and Regional Development.

# COMMENT

The Chief Executive Officer and staff have reviewed the current Delegations Register and the attached document highlights recommended changes. (Supplied under separate attachment)

# STATUTORY IMPLICATIONS / REQUIREMENTS

Local Government Act 1995 – Section 5.42, 5.43, 5.44, 5.45 and 5.46.

# POLICY IMPLICATIONS

Nil

# **FINANCIAL IMPLICATIONS**

Nil

# VOTING REQUIREMENTS

Absolute Majority – If Changes made i.e.

Section 5.46 (2) states Council must review the Delegation Register annually, however, if no amendments are made to the existing register a simple majority may accept it without amendment. Section 5.42 (1) states that any decision to amend or revoke a delegation by a Local Government is to be by an Absolute Majority.

Simple Majority – If <u>no</u> changes made to existing register

# STAFF RECOMMENDATION (Absolute Majority Required)

That Council endorse changes to the Delegations Register as presented

# COUNCIL RESOLUTION

# MOVED: CR WARR

# SECONDED: CR WOOD

Delegation 3005 be amended to increase the maximum amount per application from \$100 to \$200 and this include both cash and in-kind donations.

Voting 6/0 CARRIED Minute Reference 05/14-12

# COUNCIL RESOLUTION

# MOVED: CR MALUISH SECONDED: CR FORRESTER

That Council endorse changes to the Delegations Register as presented by the Chief Executive Officer with the additional alterations:

• Delegation 4001be reworded as follows:

NOTE: The Chief Executive Officer in exercising this delegation is to liaise with the Chief Bush Fire Control Officer on each specific variation request.

That pursuant to the provisions of Council's Firebreak Order, the Chief Executive Officer be delegated authority to:

- 1. approve or refuse applications to provide firebreaks in alternative positions
- 2. to approve or refuse applications to take alternative action to abate fire hazards.
- Delegation 4003 be reworded as follows:

NOTE: The Chief Executive Officer in exercising this delegation is to liaise with the Chief Bush Fire Control Officer on each specific variation request.

That pursuant to Section 17 (10) of the Bush Fires Act, the Chief Executive Officer be delegated the Council's powers and duties under Section 17 (7) and 17 (8) of the Bush Fires Act in respect to varying the prohibited burning times.

Delegation 5001:

Section 1.1 – Change Local Planning Scheme No.1 to Local Planning Scheme No.2.

Section 1.2 – Amend to read –

A summary of planning approvals for the preceding calendar month shall be provided in the Information Report presented to Council each month. For each application determined during the preceding calendar month/s, the summary shall identify; the application number, the name/s of the applicant/s and owners, the particulars of the affected property, the dates of application and determination, whether the application was approved or refused and whether the decision was made under a sub-delegation.

Section 1.3 – Amend to read - These delegations shall be reviewed on an annual basis.

Delegation 5002:

Section 1.4 - Amend to read -

A summary of decisions made pursuant to Clauses 1.1 & 1.2 shall be provided in the Information Report presented to Council. For each decision made during the preceding calendar month/s, the summary shall identify; the WAPC reference number, the name/s of the proponents and owners, the particulars of the affected property, a short description of the proposal, the date of determination, whether the decision was made pursuant to Clause 1.1 or 1.2 and if the decision was made under a sub-delegation.

Section 1.5 – Amend to read - These delegations shall be reviewed on an annual basis.

Delegation 5003:

Section 1.4 – Amend to read –

A summary of decisions made pursuant to Clauses 1.1 & 1.2 shall be provided in the Information Report presented to Council. For each decision made during the preceding calendar month/s, the summary shall identify; the amendment number, the name/s of the proponents and owners, the particulars of the affected property, a short description of the amendment proposal, a schedule of submissions, the date of determination, whether the decision was made pursuant to Clause 1.1 or 1.2 and if the decision was made under a sub-delegation.

Voting 7/0 CARRIED Minute Reference 05/14-13

AGENDA ITEM:	9.3.5
SUBJECT:	REVIEW OF COUNCIL POLICIES
PROPONENT:	SHIRE OF CHAPMAN VALLEY
SITE:	WHOLE OF SHIRE
FILE REFERENCE:	N/A
PREVIOUS REFERENCE:	5/13-13
DATE:	21 MAY 2014
AUTHOR:	MAURICE BATTILANA

# **DISCLOSURE OF INTEREST**

Nil

# BACKGROUND

To allow Council to review and consider changes to the Shire Policy Manual

# COMMENT

The Chief Executive Officer (in consultation with staff) has recently completed a review of all Council policies and procedures. All existing policies and procedures remain in place with the amendments to the document shown in colour. Policies and procedures recommended for deletion have had the strike-through placed across the text. (Supplied under separate attachment)

# STATUTORY ENVIRONMENT

Local Government Act 1995 – Section 9.59 General policies and regulations have no specific review timeframe provided it is carried out at least once in a calendar year.

# POLICY IMPLICATIONS

The Shire of Chapman Valley Policy Manual

# FINANCIAL IMPLICATIONS

No significant affect on financial operations of the Shire.

# Long Term Financial Plan (LTF):

No significant affect on LTFP of the Shire.

# STRATEGIC IMPLICATIONS

Objective	Strategy	Actions
We want a representation and governance model that	Councillors to be	Develop Council appropriate policies that enable good:
reflects our community's unique attributes		governance, development, services and growth

# **VOTING REQUIREMENTS**

Simple Majority

Meeting adjourned at 3.05pm

Meeting reconvened at 3.16pm

# STAFF RECOMMENDATION

That Council endorses the amendments to the Policy & Procedures Manual as presented.

# COUNCIL RESOLUTION

# MOVED: CR FORRESTER

# SECONDED: CR HUMPHREY

That Council endorses the amendments to the Policy & Procedures Manual as presented by the Chief Executive Officer with the following additional alterations:

 <u>Policy 2.40 – Building Fees</u> Reword first paragraph to read:

"Building application fee minimum is \$90.00 then the following rate applies for all types of buildings."

• Chapter 3 – Bushfire Control

Replace reference to Bushfire Advisory Committee with Bushfire Brigades Group Management Advisory Committee.

Replace all reference the Fire & Emergency Services (FESA) to Department of Fire & Emergency Services (DFES).

- 3.30 point 3 Remove the name Andrew Vlahov and phone number from notification procedure
- 3.30 point 5 Remove the name Earl O'Donnell and phone number from notification procedure.
- Policy 4.90 Sports Ground

Reword to read:

"The area defined for the sports oval be used solely for the purpose of pedestrian event and team sports"

- Policy 4.150 Camping Areas
  - ~ Remove reference to Yuna Tavern and replace with Yuna Hall.
  - ~ Retain Yuna Golf Club as per current Policy.
- Policy 5.30 Donations & Grants

Amend to reflect same as Delegation 3005 i.e.

The Chief Executive Officer be delegated authority to authorise donations within budget limitations, up to a maximum of \$200 cash or in-kind per application.

• Policy 9.10 – Conferences; Meetings; Training; Etc.

Amend second paragraph to read:

Any Councillor who wishes to represent Council at such an event shall request nomination at a Council meeting or be endorsed by the Shire President and Chief Executive Officer if cost can be covered within budget constraints.

Policy 9.180 – Community Communication

Section 1 – Retain as per current Policy.

Section 8 – Reword to have New Residents Kit placed on Shire Website.

• Policy 10.60 – Landcare

Retain as per current Policy.

• Policy 14.80 – Plant – Use of

Reword first paragraph to read:

In recognition of its interest in the welfare of its employees the Council authorises the Chief Executive Officer (or his/her delegate) to allow after hours personnel usage of plant to employees subject to the following

Policy 14.230 – Senior Staff & Executive Staff Remuneration Packages

Chief Executive Officer to ensure this Policy and matrix reflects the current contracts and employment arrangements.

If there are any anomalies this Policy is to be brought back to Council for further consideration.

• Policy 15.40 – Roads of Regional Significance

Add Narratarra Road as this is currently recognised under Roads 2030 and the Mid West Regional Road Group as a significant road.

Policy 15.150.1 – Gravel Acquisition

Amend word *authorize* to *authorise*.

• Policy 15.200 – Road Hierarchy

Remove reference to Wells Road.

Voting 7/0 CARRIED Minute Reference 05/14-14

# 11.0 ANNOUNCEMENTS BY PRESIDING MEMBER WITHOUT DISCUSSION

11.1 Elected Member Reports

# 12.0 URGENT BUSINESS APPROVED BY THE PRESIDING MEMBER OR BY A DECISION OF THE COUNCIL

13.0 MATTERS FOR WHICH MEETING TO BE CLOSED TO MEMBERS OF THE PUBLIC

13.1 Legal Agreement for removal of sand drift from Binnu East Road

# COUNCIL RESOLUTION

MOVED: CR WARR

# SECONDED: CR MALUISH

Council close the meeting to the public for the following Agenda item in accordance with the Local Government Act, 1995:

Section 5.23(2)(d) of the *Local Government 1995* as the item involves legal advice obtained, or which may be obtained, by the local government and which relates to a matter to be discussed at the meeting.

Voting 7/0 CARRIED Minute Reference 05/14-15

AGENDA ITEM:	13.1
	LEGAL AGREEMENT FOR REMOVAL OF SAND DRIFT
SUBJECT:	FROM BINNU EAST ROAD
	CHIEF EXECUTIVE OFFICE/McLEOD'S BARRISTERS &
PROPONENT:	SOLICITORS
SITE:	BINNU EAST ROAD
FILE REFERENCE:	1001.120
PREVIOUS REFERENCE:	MINUTE REF: 03/14-10
DATE:	21 <sup>st</sup> MAY 2014
AUTHOR:	MAURICE BATTILANA

# **COUNCIL RESOLUTION / STAFF RECOMMENDATION**

#### MOVED: CR ROYCE

# **SECONDED: CR HUMPHREY**

If the landowner has not signed the Agreement for the acquisition of road building materials from his property in lieu of cost to remove drift sand from his property onto the Binnu East Road within 14 days Council authorise the Chief Executive Officer to commence legal action against the offending landowner for the recovery of these cost.

Voting 6/1 CARRIED Minute Reference 05/14-16

# COUNCIL RESOLUTION

# **MOVED: CR FORRESTER**

SECONDED: CR ROYCE

Council come out from behind closed doors.

Voting 7/0 CARRIED Minute Reference 05/14-17

# 14.0 CLOSURE

The Chairman thanked the Elected Members and Staff for their attendance and the meeting was declared closed at 4.27pm