Oakajee Industrial Estate Structure Plan

Industrial Ecology Strategy









Government of Western Australia Department of State Development

Oakajee Industrial Estate Structure Plan Industrial Ecology Strategy

Prepared by:	Ferart Design, Parsons Brinkerhoff and Curtin University
Version No:	7
Version Date:	15 March 2012
Status:	Final Document

Revision	Details	Date	Ву
01	Original Version 1	19/03/2010	DG
02	Revised Draft Version 2	15/06/2010	AP
03	Revised Draft Version 3	18/10/2010	DG
04	Revised Draft Version 4	17/11/2010	DG
05	Revised Draft Version 5	14/01/2011	MM
06	Final Draft Version 6	25/01/2011	MM
07	Final	15/03/2012	KLF

©Chambers and Galloway Pty Ltd trading as Ferart Design (FD) and Parsons Brinkerhoff (PB) [2011].

Copyright in the drawings, information and data recorded in this document (the information) is the property of FD and PB. This document and the information are solely for the use of the authorised recipient and this document may not be used, copied or reproduced in whole or part for any purpose other than that for which it was supplied by FD and PB. FD and PB makes no representation, undertakes no duty and accepts no responsibility to any third party who may use or rely upon this document or the information.

Author:	David Galloway
Signed:	DJ Gallony
Reviewer:	Adam Parker
Signed:	df
Approved by:	Mick McCarthy
Signed:	Alfatte
Date:	25 January 2011
Control Group	

Please note that when viewed electronically this document may contain pages that have been intentionally left blank. These blank pages may occur because in consideration of the environment and for your convenience, this document has been set up so that it can be printed correctly in double-sided format.

Acknowledgements

This Strategy builds upon relevant published works on industrial policy and industrial ecology as described in the Bibliography. Table A2 in Appendix A and Appendix B were prepared by GHD Pty Ltd. Figures 2, 3 and 4 were prepared by RPS.

The Strategy was prepared within the overarching framework of the Oakajee Industrial Estate (OIE) Sustainability Report, which is a technical report accompanying the OIE Structure Plan. The Industrial Ecology Strategy has received input from, and been reviewed by, the Project Team, an Expert Design Review Panel and the Technical Advisory Group.

The Project Team included:

- Client LandCorp
- External Project Manager John Quilty
- Planning Consultancy RPS
- Engineering Consultancy GHD
- Environmental Consultancy Parsons Brinckerhoff (PB)
- Landscape Design Consultancy Hassell & Strategen
- Sustainability and Industrial Ecology Consultancy PB, Ferart Design and Professor Peter Newman – Director of Sustainability, Curtin University Sustainability Policy (CUSP) Institute

Table of contents

Ack	nowle	edgements	iii
Exe	cutive	summary	v
1.	Intro	oduction	1
	1.1	Background	1
	1.2	What is Industrial Ecology	1
	1.3	Purpose	2
	1.4	Objectives	2
	1.5	Relationship to the Other Studies	3
2.	Metl	nodology	4
3.	Des	ign Principles	5
	3.1	Development of Design Principles	5
	3.2	Implications for the Structure Plan: Principle 1 – Integration into the Site	8
	3.3	Implications for the Structure Plan: Principle 2 – Diversity of Industries	10
	3.4	Implications for the Structure Plan: Principle 3 – Design for Overall Efficiency	17
	3.5	Implications for the Structure Plan: Principle 4 – Interfaces between Industries	21
4.	Imp	ementation	23
	4.1	Implications for the Structure Plan: Principle 5 - Governance, Policy and Administ Framework	trative 23
		 4.1.1 Industry Attraction Strategy 4.1.2 Development of Corridors 4.1.3 Relationships between Specific Industries 4.1.4 Management of the Estate 4.1.5 Estate Performance 	24 24 24 25 25
BIBI	logf	RAPHY	26

Appendices

Appendix A Details of Identification of Industries

Appendix B Typical Infrastructure Corridor

Executive summary

The Oakajee Industrial Estate (OIE) aims to be globally competitive and, given that the OIE is a green field site, this presents a unique opportunity to build an internationally recognised and sustainable industrial estate. Fundamental to this vision is that the OIE is planned in such a way that it is possible for industries to work together to minimise energy and water use, lower carbon emissions and share by-products in order to reduce waste. In addition, industrial activities should be characterised by cleaner production technologies, renewable energy, smart technology and high levels of innovation.

To be sustainable, the OIE also needs to be integrated into the surrounding natural ecosystems and have good transport linkages to the Region, State, Nation and World, and appropriate spatial relationships with the surrounding communities. This design approach is referred to as Industrial Ecology.

This Industrial Ecology Strategy has been specifically developed to inform the Structure Plan with respect to:

- Industries that may locate into the OIE
- How land in the OIE should be allocated to industry to optimise efficiency
- Identifying how the industries can be linked to improve process efficiencies minimise energy, water and materials through the sharing of by-products
- Identifying strategic industries and activities that should be attracted to the OIE to increase its efficiency and minimise its energy, water and greenhouse gas emissions
- Providing recommendations on future work which should be considered for the future governance and development of the OIE

Innovations which could support the industrial ecology of the OIE include the following:

Water Factory - process multiple sources of water supply including bore water, sea water, industrial waste water and sewage/organic waste.

Power Station/Energy Factory - co/tri-generation or combined cycle facility, analogous to the Water Factory, to receive gas, hot waste gases and liquids and to supply electrical energy, steam, hot air, hot water, cool air and cool water.

Infrastructure Corridors – ensure that there are adequately sized infrastructure corridors that link the Port, industry within the Strategic Industry Area and General Industry Areas, uses within the Buffer (e.g. WWTP), the Oakajee-Narngulu Infrastructure Corridor and the wider Region.

Separating Inorganic and Organic Processes – users of the site have been broadly segregated to keep inorganic and organic industrial processes separate while providing strong linkages to enable them to interface with each other via an infrastructure corridor.

By-Product Management – creating a framework in which by-products can be used as inputs to other industrial processes.

Waste Water Treatment Facility – a facility that could treat domestic waste water from Geraldton and distribute via the infrastructure corridor to industry.

Industrialised Solid Waste Re-processing - a dedicated facility to re-process selected solid wastes from the region/state into useable materials

Solid By-product Storage Areas – identifying areas within the Buffer where industries can store by-products in anticipation of future reuse.

Renewable Energy and Carbon Management – identifying locations within the OIE where renewable energy can be generated and carbon can be sequestered through revegetation.

The Industrial Ecology Strategy also recognises that the initiatives in the Structure Plan for the layout of the site will have to be complemented by an appropriate governance, policy and administration framework. This governance structure will provide a forum where industries can develop partnerships, exchange information, develop collaborative projects and manage the interface with regional development and sustainability initiatives.

1. Introduction

1.1 Background

LandCorp is undertaking structure planning to guide the development of the Oakajee Industrial Estate (OIE). The OIE is approximately 23 kilometres north of Geraldton in the Shire of Chapman Valley. Rezoning for the site was obtained in 2004 and identifies a Strategic Industry Area (SIA) for heavy industry with supporting General Industry Areas (GIAs) and a Buffer Area.

The Industrial Ecology Strategy has been guided by the relevant sections of the *Guidelines for Industrial Development*¹. The *Guidelines* provide a comprehensive overview of relevant documentation including the *Western Australian State Sustainability Strategy*² and the *National Strategy for Ecologically Sustainable Development*³. Where there is a correlation between this Strategy and the *Guidelines* it has been noted as a footnote.

1.2 What is Industrial Ecology

Industrial ecology is a way of designing and operating industrial activity where industries are linked to mimic ecological systems. By linking industries, energy, water use and carbon emissions are minimised. By-products from one industry become the inputs for another, thereby increasing efficiency and reducing waste. Industrial activities are integrated into the surrounding natural ecosystems and have appropriate transport linkages to, and spatial relationships with, the surrounding human communities.

Traditionally, within industrial estates following the Business as Usual (BAU) model of industrial development, individual industries organise their own supplies of materials, energy and water; and waste disposal is an industry by industry activity. In the BAU model, the natural environment is a receptor of diluted pollutants with an associated acceptable level of damage. The general assumption is that industry is dirty, noisy and presents high levels of risk to surrounding human communities. This assumption supports the perception that heavy industry is inefficient, wasteful of raw materials and increases overall emissions.

Industrial design using industrial ecology principles sees natural ecosystems as an integral part of the industrial design, rather than an impediment to development. Industry can be sited so that it does not impact on parts of the landscape that have high biodiversity and use of appropriate revegetation in buffer zones can provide smooth transitions between natural

¹ Sands, L; Shepherd, S; *Guidelines for Industrial Development,* Perth NRM Region, Australian Government, Kwinana Industries Council and others, 2010

² Government of Western Australia 2003

³ Government of Australia 1992

and industrial landscapes. Energy can be supplied from renewable resources and energy can be shared between industries. Discharges to the environment should create no damage and, ideally, improve and repair the natural environment. Human communities benefit from being close to, and integrated with, low impact industries, improved transport networks, stable supplies of energy and economic development opportunities.

Industrial ecology encourages the use of cleaner production technologies, renewable energy, smart technology and high levels of innovation to achieve these objectives.

1.3 Purpose

This Industrial Ecology Strategy has been specifically developed to inform the Structure Plan with respect to:

- Industries that may locate into the OIE
- How land in the OIE should be allocated to industry to optimise efficiency
- Identifying how the industries can be linked to minimise energy, water and materials through the sharing of by-products
- Identifying strategic industries and activities that should be attracted to the OIE to increase its efficiency and minimise its energy, water and greenhouse gas emissions
- Providing recommendations on future work which should be considered for the future governance and development of the OIE

1.4 Objectives

LandCorp recognises that if the OIE is to be globally competitive it has to be at the cutting edge of international trends in industrial development. In an internationally competitive environment, simply identifying a dedicated industrial area will not necessarily attract development. Trends in international industrial development that have been identified include⁴:

- High efficiency and minimum waste
- Innovation and technology development
- Low energy costs
- Low carbon footprint
- Water security and water use efficiency
- Easy access to flexible transport options
- Access to a sophisticated and well educated labour force

⁴ see Bibliography

- Synergistic industries located close to each other
- Sophisticated management of by-products
- Integration into surrounding communities
- Protection and enhancement of, and positive integration into, natural ecosystems

1.5 Relationship to the Other Studies

The Structure Plan has been guided and informed by a range of studies dealing with transport, services, landscape, environment, heritage etc. There has been considerable consultation between members of the Project Team to inform each other's work and this has been particularly true of the Industrial Ecology Strategy. Of importance, was the work undertaken in the analysis of transport, water, energy, labour and land area needs for industries that could potentially locate into the OIE. This information was invaluable in informing the suggested land allocation.

Broader contexts for the development of the Industrial Ecology Strategy have also been provided by the State Heavy Use Industrial Land Strategy⁵, the Guidelines for Industrial Development⁶ and LandCorp's commitment to the vision of creating a sustainable industrial estate in Western Australia⁷. Regionally there are numerous policy frameworks for development of the OIE including the planning framework for the City of Geraldton-Greenough, Narngulu Industrial Estate, the Shire of Chapman Valley's Town Planning Scheme No 1 Amendment 18⁸ and the Mid West Development Commission's active promotion of industrial development in the region.

⁵ http://www.dsd.wa.gov.au/7029.aspx

⁶ Sands, L; Shepherd, S; *Guidelines for Industrial Development,* Perth NRM Region, Australian Government, Kwinana Industries Council and others, 2010

⁷ http://www.landcorp.com.au/sustainability/Our-framework/

⁸ Western Australian Planning Commission Narngulu Industrial Area Strategic Land Use Directions May 2010

2. Methodology

The following methodology was used to develop the Industrial Ecology Strategy.

- 1 Conduct a literature review to guide development of the industrial ecology strategy and related design principles (see Bibliography).
- 2 Review the Shire of Chapman Valley's Town Planning Scheme and the constraints and opportunities of this formal planning framework.
- 3 Review the ecology and geomorphology of the site, particularly in the Buffer that would guide location of future industries.
- 4 Review the other proposed uses of the site including infrastructure corridors, port and related facilities and how this might guide the location of future industries.
- 5 Develop and analyse a list of industries that may locate in the OIE and use this as a framework to develop generic clusters of similar types of industries. Based on this list:
 - Develop locational principles including risk, proximity to transport (port, rail, road), operational synergies and land area required for each of these clusters⁹
 - Identify key inputs (power, water, land) and outputs (waste, by-products), transport needs (rail, road, pipeline, conveyor) for the generic industry clusters and identify the types and sizes of infrastructure and service corridors required to link them¹⁰
 - Identify specific industries (e.g. power, water supply and by-products reprocessing) that support the inter-industry linkages needed to foster industrial ecology
- 6 Determine the size, shape and best location of these generic industry clusters and linkages required within the OIE as recommendations for inclusion in the Structure Plan¹¹
- 7 Identify a suite of issues relating to governance, future implementation and integration into the surrounding human community that should be addressed but are beyond the scope of the structure planning process.
- 8 Prepare a report of the above information.

⁹ GIDr A1, B42

¹⁰ GIDr A16, A17, A19, A21, A26

¹¹ GIDr A7 – A10

Design Principles 3.

3.1 **Development of Design Principles**

The Industrial Ecology Strategy seeks to move the OIE beyond the BAU model. The long term objective for the OIE is that it will operate as a fully Sustainable Industrial Estate (SIE) based on industrial ecology principles. This objective does, however, require a large number of diverse industries to be established (Figure 1).

In the short to medium term a Transition Phase (TP) will be needed. Initially, only a few industries will be located in the OIE and it will take some time before synergistic industries can utilise all available by-products. Consequently by-products will need to be stored and there will be some discharges to the environment within limits set by the Environmental Protection Authority (EPA).

A review of the research literature shows that the discussion around design principles for industrial ecology can be considered in two broad areas:

- Principles developed for how industries relate and interface within a specific geographic • area^{12 13}
- Principles developed to guide how governance of a group of industries (e.g. an industrial • estate) is organised and how these industries integrate into the surrounding human community and environmental systems¹⁴¹⁵.

The Structure Plan provides the next level of detail, after the Town Planning Scheme, in describing how the site should be used and organised. Consequently, this Industrial Ecology Strategy has a strong emphasis on developing and applying principles that guide where industry should be located and how they should be linked.

¹² particularly Ashford and Cote (1997), Roberts (2004), Chertow (2000), Yang and Boon Lay (2004) ¹³ GIDr A3, A4, A5, A20, A25

¹⁴ particularly Korhonena and Juha-Pekka (2005), Faucheux and Nicolai (1998), Raymond Smolenaars (1997)

¹⁵ GIDR B1, B4 – B6

FIGURE 1 Evolution of Industrial Ecology at the Oakajee Industrial Estate

BUSINESS AS USUAL

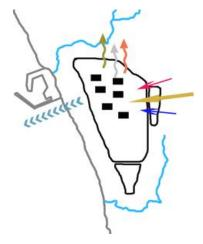
- Based around complete through-put of energy, water and materials by individual industries
- High inputs of materials, water and energy per unit of production
- Emissions from individual industries within EPA standards
- Significant emissions of CO₂
- High levels of treated water discharged to ocean or infiltrated to ground within EPA standards
- No linkages between industries
- Solid by-products are treated as wastes

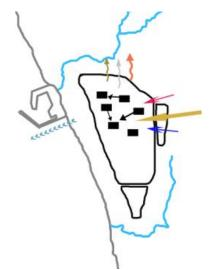
TRANSITION PHASE

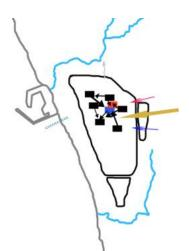
- Some linkages between industries
- Still some throughput by individual industries
- Reduced input of water and energy per unit of production
- Reduced emissions from individual industries, within EPA standards
- Some reduction of emissions of CO₂
- Moderate levels of treated water discharged to ocean or infiltrated to ground
- Some solid by-products re-used, the rest stored for future use
- Efficiency of individual industries and the OIE as a whole is increasing

SUSTAINABLE INDUSTRIAL ESTATE

- Strong synergistic linkages between industries
- Minimal wastage of materials, energy and water
- Significantly reduced input of water and energy per unit of production
- Reduced materials input
- Reduced emissions below EPA standards
- Well established carbon management in place
- Low levels of treated water discharged to ocean or infiltrated to ground
- Most solid by-products re-used, the rest stored for future use
- High levels of efficiency of both individual industries and the OIE







Given the predominant focus of structure planning on activities within the OIE boundary, the following design principles have been derived from the research and the above discussion for the design of the Estate:

- Principle 1 Integration into the Site Match the locational criteria of the industries to the geology, ecosystems and topography of the site. Take advantage of natural features provided by the landscape and ensure natural ecosystems are enhanced by the presence of industry¹⁶
- Principle 2 Diversity of Industries Include a diversity of industries in the industrial mix to maximise the opportunities to develop synergies between industries. Provide sufficient land area for each of these industries and identify key "linking" industries (e.g. energy and water supply, by-product processing etc, that will facilitate Industrial ecology).
- Principle 3 Design for Overall Efficiency Locate and orientate synergistic industries in relation to each other to optimise the shared use of by-products, energy, water and transport. Design industries to be highly efficient to minimise materials, energy and water requirements.¹⁷
- Principle 4 Interfaces between Industries Provide ample shared corridors for easy transfer of materials, liquids and energy between industries. Provide "smart" infrastructure (e.g. fibre optic communication links, common process control protocols, common sizing of infrastructure) that enables industries to "talk" to each other and to easily interface with each other

Given that industrial ecology requires a broader view outside the planning boundary, the issues of governance of industry and integration into surrounding human community and environmental systems of the OIE are discussed in the Implementation section of this report and the related Sustainability Report. The following design principle has been developed to guide this discussion but details of how this will unfold will be the subject of further work.

- Principle 5 **Governance, policy and administration framework** provide a policy and administration framework that¹⁸:
 - Encourages investment in innovative processes, cleaner production and waste management

¹⁶ GIDr A3, A6, A22, A4, A5, A20, A25

¹⁷ GIDR B14-19, B33, B36,B37,B43-46, B51, B54

¹⁸ GIDr B1

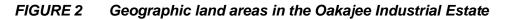
- Creates and capitalises on opportunities to value-add through reprocessing waste and energy recovery
- Provides linkages into regional sustainability initiatives (e.g. transport strategies, carbon sequestration opportunities, workforce education and training, community and cultural development)
- Provides a forum where industries can develop partnerships, exchange information and develop collaborative projects
- Markets the benefits of the OIE and has a well developed Industry Attraction Strategy
- Reports on overall performance and what individual industries are contributing to that performance

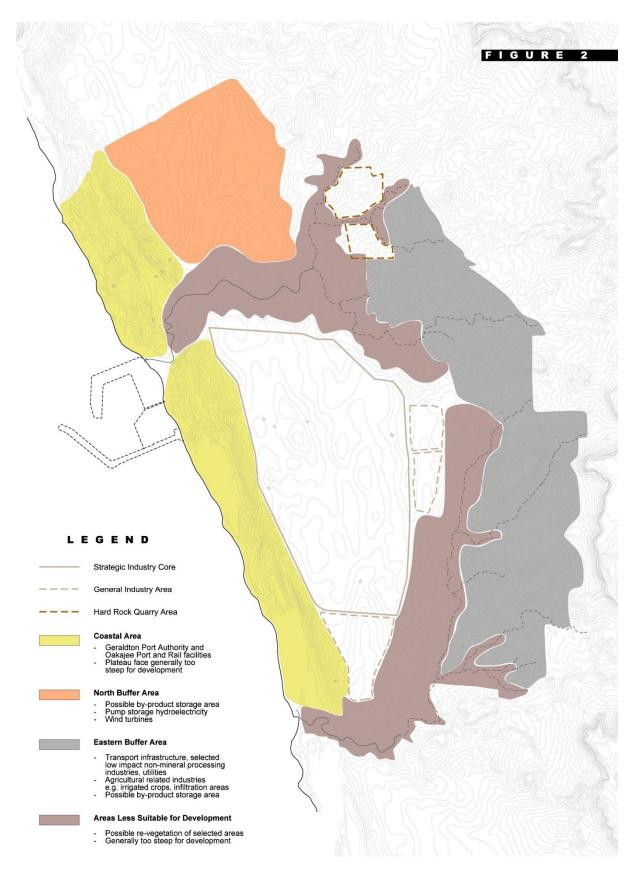
3.2 Implications for the Structure Plan: Principle 1 – Integration into the Site

Match the location criteria of the industries to the geology, ecosystems and topography of the site. Take advantage of natural features provided by the landscape and ensure natural ecosystems are enhanced by the presence of industry

The Shire of Chapman Valley Town Planning Scheme No 1, Amendment 18 (TPS) identifies four areas within the OIE:

- Strategic Industry Area (SIA) is the 'core' of the OIE where heavy industry will locate. The area is characterised by a large, gently undulating sand plain. Within the SIA the Industrial Ecology Strategy identifies a range of areas linked to specific characteristics relating to risk, access to transport, land area required etc. This is discussed further in Section 3.3.
- General Industry Areas (GIAs) support industry will be located in the two General Industry Areas. Geographically, the GIAs are similar to the SIA.
- Buffer A large zone around the SIA and GIAs to provide a buffer to contain noise, risk and air emissions from industries in the SIA.
- Coastal Area A strip of coastal land extending north and south from the proposed port and will be used for port related activities such as stockpiles.





The TPS allows a range of compatible land uses within the Buffer including uses that may support the SIA/GIAs and rural industry. The Buffer divides into three broad geographic areas:

- A large, gently undulating sand plain area north of the Oakajee River similar to the SIA.
- The valleys of the Oakajee and Buller Rivers.
- More undulating land on lateritic soils north-east of the SIA and east to the Moresby Ranges.

The coastal zone is also part of the geography of the site but is the subject of separate planning studies and consequently is not discussed in this report. The locations of these areas are shown in Figure 2, while potential uses are discussed in Section 3.3.

3.3 Implications for the Structure Plan: Principle 2 – Diversity of Industries

Include a diversity of industries in the industrial mix to maximise the opportunities to develop synergies between industries. Provide sufficient land area for each of these industries. Identify key "linking" industries (e.g. energy and water supply, by-product processing etc) that will facilitate industrial ecology.

The Mid West Region of Western Australia is widely identified as having significant development potential, particularly for mineral processing. There is, however, considerable uncertainty about what industries will locate in the OIE and when they will be established. Identification of industries that will support a fully developed industrial ecology strategy has to be balanced by a realistic assessment of the likelihood of specific industries locating in the OIE¹⁹. Consequently, with all the uncertainties associated with a "green field" estate, a generic approach was developed to assist locating industry clusters. This approach sought to identify appropriately sized areas to accommodate industry clusters that share similar characteristics. There were four stages in this process.

- Stage 1 A general assessment, drawing on a number of sources, of industries that may locate in the Estate. This list of potential industries was then refined to identify industries considered more likely than others to locate in the OIE (Table 1).
- Stage 2 This list of "likely" industries was used to develop a matrix (refer to Appendix A, Table A1) detailing transport, water, energy, labour and land area needs. This matrix was also used to inform potential water, energy and gas needs of the OIE (refer to Appendix A, Table A2).

¹⁹ Marian R. Chertow Uncovering Industrial Symbiosis Journal of Industrial Ecology (2007)

- Stage 3 Based on this list, industry location criteria were identified and prioritised. The list of location criteria is shown in Table 2.
- Stage 4 Clusters of industries with similar criteria were identified, located and oriented to maximise industrial ecology benefits. The output from this analysis is shown in Figure 3.

It should be noted that the location and area requirements for some industry types has yet to be determined and will require more detailed investigation and a feasibility assessment against Town Planning Scheme requirements.

In addition, some of the industry types such as grain handling, infrastructure hub/port related services, marine construction etc would ideally be located within the port precinct, however this will be dependent upon the land use allocations associated with the Oakajee Port Master Plan, which is in preparation.

TABLE 1Generic types of industries that potentially may locate in the OakajeeIndustrial Estate

Industry Type	Description
Ferrous mineral processing	When fully developed, these will typically include stockpiling, pelletising, HDI/blast furnace production of iron, creation of specialised steels for export. These processes are typically high energy use/production and high water use.
Large non-ferrous mineral processing/manufacturing	Covers a range of possible mineral groups. When fully developed, will involve concentrate delivery, pyrometallurgical/hydrometallurgical processing, refining, export. These processes are typically high energy use/production, high water use. (e.g. nickel refinery).
Medium size non-ferrous mineral processing/manufacturing -high energy and water use	Covers a range of possible mineral groups, when fully developed, will involve concentrate delivery, pyrometallurgical, hydrometallurgical, refining and export. These processes are typically moderate energy use/production and high water use. (e.g. synthetic rutile plant or vanadium production).
Mineral processing/manufacturing with high impact if catastrophic failure occurs	Similar to the other non-ferrous mineral processing but presenting a high risk from emissions if a catastrophic plant failure occurred (e.g. chloride route pigment plant).
Non-ferrous mineral processing/manufacturing low - moderate energy and water use	Covers a range of possible activities principally using crushing/grinding / hydrometallurgical /drying/coating processes. Typically this would be low – moderate energy and water use (e.g. production of abrasives).
Water Factory	A facility to process multiple sources of water for the OIE. Sources of water include bore water, sea water, industrial by- product water, and discharge water from the sewage/organic by-product treatment plant. The Water Factory can supply a variety of qualities and volumes of water to users in the OIE and should also have the capacity to discharge to ocean outfall.
Power Station/Energy Factory	A co/tri-generation or combined cycle facility, analogous to the Water Factory, to receive natural gas, hot waste process gases, liquids etc and supply electrical energy, steam, hot air, hot water, cool air, cool water back to industries. It is anticipated that the Energy Factory could be built in modules to expand its range of services as the OIE expands.
Industrialised Solid Waste Re-processing (ISWR)	A processing facility that uses industrial processes to convert selected solid wastes from the Region/State into useful products (e.g. a cement kiln to burn tyres and utilise slags from steel works, pyrolysis production of fuels etc).

Industry Type	Description
Organic based industrial processing plant	Industrial scale processes that are based on organic chemicals (e.g. specialised oil refining, gas production).
Warehousing, service centre	Areas dedicated to low impact activities that support the operation of the OIE. These industry types would be well suited to locating within the GIAs.
Agricultural Industrial Processing (AIP)	A facility for processing of grain and other agricultural products (e.g. industrial starch production, biofuels).
Heavy Construction	Area dedicated to large industrial construction, predominantly ferrous but may include coatings, concrete casting. Some construction industries will be associated with large modular constructions and will require access to high wide load routes.
Solid By-product Storage (SBS)	Area dedicated to storage of solid mineral processing (inorganic) by-products. These are typically by-products from the mineral processing/manufacturing that are not immediately useable during the Transition Phase of the OIE. It is anticipated that these materials will be stored to be recovered at a later stage when an appropriate use is identified or a market is developed.
Grain handling	Storage and handling of bulk grain for export.
Infrastructure hub, port related services	A multi-modal facility designed to manage containers and other imports and exports. Also facilities for port and shipping related services.
Marine Construction	Facility to deploy marine related construction facilities. This will link with the heavy construction areas in the SIA via a high wide load road.
Organic Waste Water Treatment (OWWT)	An integrated Organic Waste Water Treatment Facility to treat domestic sewage from Geraldton, industrial agricultural processing wastes etc. Liquid from this facility will be further processed by the Water Factory if required. Solids will generally be suitable for an organic fertiliser, biogas production, pyrolysis production of fuels etc.
Agriculturally related land uses	Temporary holding paddocks and stock export facilities that support the regional agricultural industries, fodder crops, tree crops etc. These uses would most likely be located in the buffer.
Hard rock quarry	Area from which hard rock is removed for the construction and ongoing maintenance of the Port.
Renewable Energy	Suitable locations for renewable energy generation systems (e.g. wind turbines, wave energy generation systems, salt water pumped storage hydro-electricity).

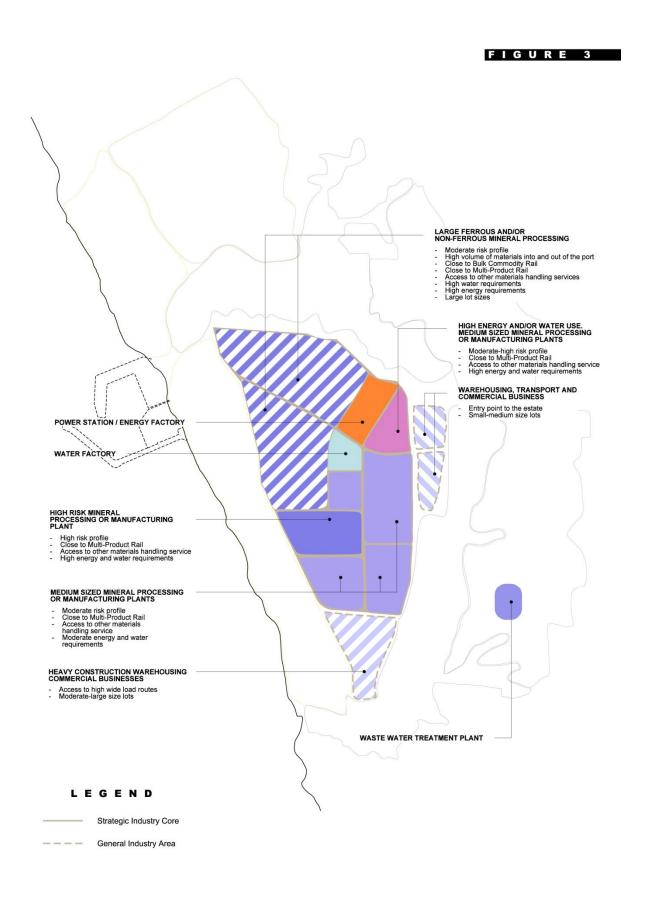
Theme in order of priority	Rationale for Priority of Theme	Location Criteria	Description
Risk	Ongoing operations or catastrophic failure of plant and equipment may have unacceptable	High risk profile	Locate industries with a high risk profile towards the west of the SIA and approximately central to the whole of the OIE.
	impacts on human life, community and the environment. Risk of damage or injury from the failure of critical components of industries operating in the OIE ²⁰ , impacts on neighbours from noise, odour etc, should be minimised by selecting locations adequately separated from neighbouring sensitive uses (notably residential)	Reduce risk between industries	Separate industries that may increase the risk profile within the SIA if they were located next to each other
Transport	The site is constrained by its topography and suitable locations for transport routes are limited. These should not be compromised by	High volume materials into and out of the Port	Place industries with high volume, heavy material import and export requirements close to the Port (generally this would be via conveyors, road or pipeline)
	inappropriate location of other facilities. Different industries require different levels of access to a range of modes of transport (e.g. Bulk Commodity Rail, Port, roads, conveyors etc)	Bulk Commodity Rail	Place industries with high volume, heavy materials inputs close to the bulk commodity rail line
		Multi Product Rail	Provide good access to the multi product rail line
		High wide / wide loads	Industries that import or export high wide loads should be located adjacent to roads that are designed for this purpose
		Access to other material handling services	Industries that require access to conveyors, pipelines

TABLE 2Themes, Priorities and Location Criteria for Industry Clusters within the
Oakajee Industrial Estate

²⁰ Environmental Risk Solutions Pty Ltd *Landcorp Oakajee Proposed Industrial Estate – Quantitative Risk Assessment 2009*, May 2009

Theme in order of priority	Rationale for Priority of Theme	Location Criteria	Description
Energy/Water	Making it easy to interchange energy and water between industries is a major component of industrial ecology. Industries should be located to achieve this objective wherever possible. Orient industries and corridors to maximise the efficiency of energy and water use and to permit sharing of energy and water between industries	High water requirements High energy requirements	Locate industries with high water uses around the Water Factory Locate industries with high, non-electrical, energy requirements (gas, water, steam) around the Energy Factory
Land Use	Match the locations of industries to the statutory requirements, geography, size of area available, industrial synergies etc	Separate significantly different uses	Wherever possible reduce risks of contamination and interference between industries by geographically separating mineral processing / manufacturing and heavy construction from significantly different uses e.g. organic material processes (stock, grain, domestic and organic waste water treatment), infrastructure hub etc
		Specific Areas Large size lots	 Recognise that the site has constraints and opportunities dictated by its topography, geology and ecology. Four landform areas are identified SIA/GIA large flat area north of the Oakajee River, undulating land to the north-east and east of the SIA/GIA coastal zone Industries that require large, generally flat areas for their operations

FIGURE 3 Locations of types of industry clusters in the Oakajee Industrial Estate



3.4 Implications for the Structure Plan: Principle 3 – Design for Overall Efficiency

Locate and orient synergistic industries in relation to each other to optimise the shared use of by-products, energy, water and transport. Design industries to be highly efficient and to minimise materials, energy and water requirements.

While it is important to have a broad suite of industries to support industrial ecology, specific innovations were identified to support the industrial ecology of the OIE. These innovations represent the "glue" needed to join the proposed industries to make the OIE more sustainable and reduce reliance on extracting energy and water from non-sustainable sources.

Water Factory and Power Station / Energy Factory

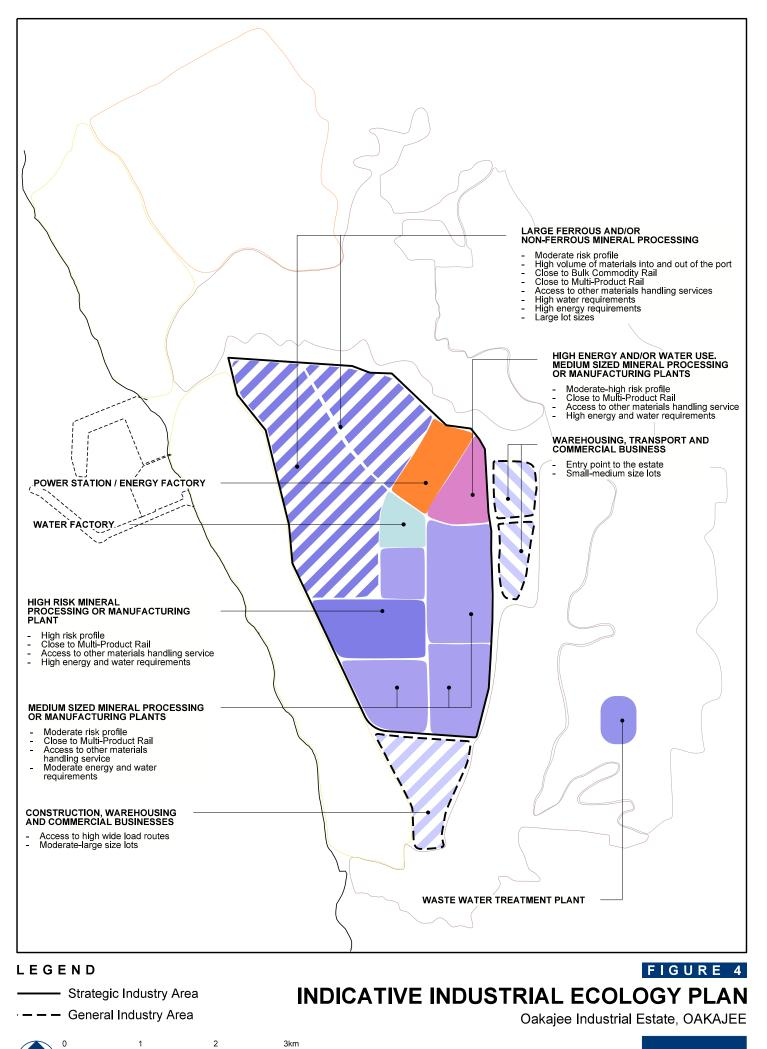
The Water Factory as described in Table 1 would have water processing systems designed to best meet the needs of industries that are located in the OIE. It should be modular and easily expandable, with room for interconnections, process modifications and entire new process trains to match capacity with future developments and changes.

The Power Station / Energy Factory described in Table 1 should also be modular in design to allow it to expand as more industries require its power. It will be located in the heart of the OIE, close to the proposed Dampier to Bunbury Pipeline gas lateral and will be surrounded by energy intensive industries.

Additional characteristics that will help the Water and Energy factories become more efficient include:

- Placing the Water and Energy Factories in close proximity will allow them to work synergistically (e.g. using waste heat in an evaporator to produce high quality water).
- Energy and water supply facilities to meet short term requirements of the pioneer industries of the OIE should locate on the sites of the Energy and Water Factories to allow their integration into the future Factories.
- The Estate Manager may contract the management of the Energy and Water Factories to businesses that specialise in such operations as a cost effective approach to their development and operation.

An indicative illustration of the management of energy and water is shown in Figure 4.



RPS

1:50,000@A4 3570-5-009a.dgn 16 March 2012 Source: Landgate Sip Enabler Dated: June 2005 Checked : NT

Interface between Inorganic and Organic Processes

While there are considerable synergies created by linking inorganic and organic industrial processes, there is some risk that these processes may interfere with each other. For example, dust from a mineral process may negatively impact on the operation of the waste water treatment plant. Consequently the location criteria require that, as far as possible, such processes are separate. Achieving the appropriate balance of separation and linkage will be achieved by:

- Inorganic (mineral) industrial processes will largely be located in the SIA, while Organic (sewage treatment, holding yards etc) industrial processes will be located in the Buffer.
- The infrastructure corridors that pass through the centre of the SIA and into the Buffer will provide the major linkage between the inorganic and organic industrial processes

By-Product Management

Traditionally BAU industries viewed all by-products as wastes to be made environmentally stable and disposed of. In the OIE, it is recommended that a different approach is taken to by-products, including:

- It would be preferred for each industry to treat their by-products to a "re-processing" or "storage ready" state, according to protocols, and relevant regulatory standards, developed by the Estate Manager. These standards may include commercial reprocessing agreements between industries (e.g. there may be an agreement between a cement producer, a construction aggregate recycler and a steel maker to combine steel slags and crushed aggregates to produce building products).
- It would be preferred if inorganic (mineral) by-products are transferred to the Solid Byproduct Storage Areas and stored under protocols developed by Estate Manager.
- The Solid By-product Storage Areas may be managed as a separate business under contract to the Estate Manager.

Organic Waste Water Treatment (OWWT) Facility

There is a proposal from the Water Corporation to locate a sewage treatment plant in the Buffer to treat domestic waste water from Geraldton. Organic wastes will be treated in the OWWT Facility. A major objective of the OWWTP should be the production of useable biosolids. These may be used as fertilisers / soil conditioners, or in some form of downstream processing such as the pyrolysis production of fuels. In the short term, it is hoped that treated discharge water from the OWWT Facility can be used by industry for feedwater. The

suggested location of the OWWT Facility is strategically placed near a key infrastructure corridor which will allow the movement of by-products between the SIA and Buffer.

Industrialised Solid Waste Re-processing (ISWR) Facility

A facility may be developed in the OIE that can re-process selected solid wastes from the region/state into useable materials (e.g. a cement kiln to burn tyres and utilise slags from inorganic industries, pyrolysis production of fuels, etc.). If possible, this Facility could integrate with the operation of the Energy Factory.

Solid By-product Storage Areas (SBS)

All industries, and particularly those associated with mineral processing, will require dedicated areas to store by-products. This will be particularly relevant during the Transition Phase of the OIE, where some industrial ecology options may not be possible and it would be desirable for by-products to be stored and recovered at a later stage or when markets are identified.

Characteristics of the SBS areas will be:

- Characterise and store different by-product streams separately and secure them to minimise environmental impacts.
- Design storage areas such that materials can be easily recovered in the future for reprocessing or use.
- Storage areas should be in locations that are expansive, flat, and geologically suitable with adequate separation from groundwater.
- The Estate Manager may consider contracting the management of the SBS to a business that specialises in such operations and thereby providing a more cost effective outcome for industries in the OIE.

Sizing of Industry

Traditionally United States and Australian industrial plant design assumes large amounts of available space and expansive design. This can lead to significant inefficiencies and losses, particularly in an industrial ecology context where energy, water and materials have to be passed between industries. In addition, while the OIE is a reasonable size, expansion opportunities outside the SIA may be limited and consequently land should be preserved for essential industrial development. Because of this requirement, compact design of industrial plants is supported for the OIE, subject to meeting EPA criteria at their boundaries.

Renewable Energy and Carbon

In addition to the Energy Factory, the OIE can be supported by renewable energy generating capacity. Wind turbines can be located within the OIE, particularly in the northern section of the Buffer which already has planning approval for such development. The high energy coast is also prospective for wave power that could provide a very significant energy resource and pressurised sea water for the Water Factory.

There is also an opportunity for a pump seawater storage hydroelectricity system. This initiative is essentially a large "battery" to manage the peak energy requirements of the OIE and port. A large, elevated, water storage area would be filled with sea water with the pumps being powered from wind turbines, wave power or off-peak power from the grid. When peak load power is required, the water in the storage area would flow back to the ocean through a hydroelectric turbine. This system reduces the need for large generating capacity to meet peak load power requirements and can be brought on-line almost instantaneously.

3.5 Implications for the Structure Plan: Principle 4 – Interfaces between Industries

Provide ample shared corridors for easy transfer of materials, liquids and energy between industries. Provide a "smart" infrastructure (e.g. fibre optic communication links, common process control protocols, common sizing of infrastructure) that enables industries to "talk" to each other and to easily interface with each other

Whilst siting industries in appropriate locations facilitates Industrial Ecology, linkages between industries are essential. Linking criteria were developed to describe how the industry clusters should be joined and addresses issues such as future proofing, the sharing of by-products and co-location of infrastructure. The linkage criteria are listed in Table 3.

There are two main infrastructure corridors planned for the SIA. The most important is the central infrastructure corridor which runs from the Port, through the SIA and eastern GIA, and on to the Oakajee Narngulu Infrastructure Corridor. This corridor will contain the main road access to the Port and will also be the entry point for services (water, power, gas) to the SIA. Another infrastructure corridor will branch off the central corridor and will form the 'spine' of the SIA. Smaller infrastructure and service corridors servicing individual industries will be linked to the two main corridors.

An indicative illustration of a typical cross section of a corridor is shown in Appendix B.

LINKAGE CRITERIA	Description of Criteria
Corridors – key infrastructure corridor	Create central and "spine' infrastructure corridors that forms a "spine" for the Estate. The infrastructure corridors should link the Organic Waste Water Treatment Plant, the industries in the SIA, Energy Factory, Water Factory, and the Port. Services (rail, pipe work, roads etc) will spur off into individual industries
Corridors – appropriate and adequate linkages	Ensure that there are adequate linkages between clusters that reflect the future proposed use of the cluster (e.g. roads, pipe work and conveyors may be needed to access a by-product storage area but rail is probably not necessary).
Corridors – more than one access point for materials handling	Wherever possible, ensure each industry has the opportunity to access materials handling services from more than one point (e.g. road and rail may be at one end of a site with conveyors and pipelines at the other end)
Corridors – hub off the energy and water factory	As energy and water factories will play a vital role in creating efficiencies across the Estate, locate them on the central spine of the Estate
Corridors – location of services	Where possible, locate electrical cabling below ground and pipe work above ground so leaks can be easily identified and repaired and contamination of the environment prevented.
Corridors – collocation of services	Where possible, collocate pipes, conveyors, road and rail within the same corridor and size the corridor to suit.
Corridors – future proofing	Ensure adequate space in the corridors to accommodate additional pipe work, conveyors as new industries locate into the SIA. Space will also need to be available for new by-product synergies.
Corridors – ocean water intake and outfall	Provide a corridor to the Port for ocean intake and outfall. This should be considered within the Oakajee Port Master Plan.
Dust	Contain dust within the boundaries of each industry lot to avoid cross- contamination of other industrial processes
Common interface standards	The Estate Manager should develop protocols and design standards for how each industry will interface with shared infrastructure including pipe work, conveyors, rail, road, the Energy and Water Factories, the solid inorganic and organic by-products storage areas etc
Common data protocols	The Estate Manager should develop protocols for how individual industries share information and process control data so water, energy, materials flows can be coordinated within and around the Industrial Ecology framework

TABLE 3Criteria for linkage between industries

4. Implementation

The Industrial Ecology Strategy provides a "road map" to take structure planning for the OIE beyond a "Business-as-Usual" approach to a design that will one day provide for a highly innovative industrial estate that minimises water and energy use and significantly reduces carbon emissions. By-products from industrial processes will increasingly become inputs for others, creating opportunities for innovative industries to provide these services and consequently reduce the demand on raw materials.

Features such as land availability to accommodate vertical integration of industries over time, opportunities for renewable energy and regional carbon sequestration, the Water and Energy Factories, By-product Storage Areas and ample infrastructure corridors will create a competitive advantage for the OIE.

Integral to the industrial ecology planning for theOIE is the infrastructure and service corridors linking the Port to linked industries within the SIA and GIA, and to the Region, State, Nation and world via the Oakajee-Narngulu Infrastructure Corridor. This approach aims to achieve mimicry of, and integration into, the natural ecology of the region.

While industrial ecology is about the physical location and arrangement between industries, it also requires an administrative and governance structure to create the appropriate context to enable such activities to evolve.

4.1 Implications for the Structure Plan: Principle 5 - Governance, Policy and Administrative Framework

Provide a policy and administration framework that:

- encourages investment in innovative processes, cleaner production and waste management
- creates and capitalises on opportunities to value-add through reprocessing waste and energy recovery
- provides linkages into regional sustainability initiatives (e.g. transport strategies, carbon sequestration opportunities, workforce education and training, community and cultural development)
- provides a forum where industries can develop partnerships, exchange information and develop collaborative projects
- markets the benefits of the OIE and has a well developed industry attraction strategy

- reports on overall performance of the OIE and the role that individual industries are contributing to that performance

The Estate Manager will assist in facilitating industrial ecology and sustainability initiatives through an industry attraction strategy, influencing orderly and appropriate land allocation to prospective industries, the development of key infrastructure corridors, and developing suitable lease agreements and design guidelines for future industries. These, and other issues to be addressed in the governance framework, are discussed below.

4.1.1 Industry Attraction Strategy

The Estate Manager will need to develop a strategy that promotes the sustainability advantages of the OIE and the efficiencies it will bring to industries. In addition, the industry attraction strategy should target specific opportunities for innovative industries such as those identified in Section 3.4 of this report that will act as the "glue" that builds the industrial ecology of the OIE. Particular opportunities in the short term may include:

- an independent power provider that has strengths in renewable energy and is interested in growing with the development of the OIE; and
- a water processing provider with strengths in desalination and industrial effluent treatment.

4.1.2 Development of Corridors

The Industrial Ecology Strategy identifies a broad site layout, general sizes of land allocated for industry types, and the location of the infrastructure corridors. Section 3.5 provides some design criteria for these infrastructure corridors, however these will need further detailed engineering design during the master planning phase of the OIE.

4.1.3 Relationships between Specific Industries

The Estate Manager should develop protocols to guide how an individual industry can link with the wider industrial ecology operation of the OIE. This would include the sizing of physical infrastructure as well as data standards to enable industries to communicate process information with each other.

4.1.4 Management of the Estate

To facilitate the management of the OIE, the Estate Manager should:

- Establish an oversight group, such as an advisory committee or board as is outlined in the 1998 State Heavy Industry Policy, to guide the development of the OIE. This committee or board would provide a forum where industries can work together, develop partnerships, resolve conflicts, exchange information and develop collaborative projects.
- Establish frameworks and protocols for interactions between the advisory committee/board and the State and Local Governments, and the surrounding community. This framework should address matters, such as social impact of the workforce on the surrounding community, and ensure the OIE makes an ongoing positive contribution to the wellbeing of the region. It is also particularly important that this advisory committee/board understands the social dynamics and aspirations of the local community.
- Facilitate the establishment of clusters of industries, as outlined above that may locate into the OIE. This should include identifying opportunities for estate wide assessments of emissions and opportunities for emissions trading between industries within the OIE.
- Work with regulatory agencies to develop a by-products processing, storage and management framework that address the regulatory standards and protocols applied to processing, handling and storage of by-products; and long term responsibilities for final use of sites within the OIE.

4.1.5 Estate Performance

It is important that the OIE can support its sustainability credentials by verifiable data. In this context the Estate Manager should:

- Develop a product, by-product and resource register of industries to assist in identifying synergies.
- Set Estate wide targets and strategies for energy, water, emissions and materials use.
- Provide an Estate wide sustainability reporting framework that enables long term improvements in efficiencies to be tracked and reported.
- Prepare plans and enlist industry funding and support to improve the biodiversity of the OIE and of the region

BIBLIOGRAPHY

Articles relating to the theory of Industrial Ecology and its application to design

Ashford, N.A; Cote, R.P.; *An overview of the special issue* Journal of Cleaner Production Vol. 5 (1997) No. 1-2 pp i-iv

This paper introduces the articles in an entire issue of the Journal of Cleaner Production. Although written in 1997 many of the articles in this edition demonstrate the early thinking that underpinned much of today's directions in industrial ecology.

Ayres, R.U; *Industrial Metabolism* in *Technology and Environment* ed. Ausubel J.H; and Sladovich H.E, National Academy of Engineering National Academy Press (1989) pp23

Brand, E; de Bruijn, T; *Industrial Ecology at the Regional Level - The Building of Sustainable Industrial Estates* Paper for the 7th International Conference of the Greening of Industry Network PARTNERSHIP AND LEADERSHIP - BUILDING ALLIANCES FOR A SUSTAINABLE FUTURE Rome, (November 15-18, 1998)

Chertow, M.R; *INDUSTRIAL SYMBIOSIS: Literature And Taxonomy* Annual Review of Energy and Environment (2000) 25:313–37

This paper provides an overview of different perspectives on the concept of industrial symbiosis and describes the concept of flows of material and energy through economies with an emphasis on "synergistic possibilities offered by geographical proximity". The review also examines the literature and realizations of eco-industrial parks to the date of writing (2000) including the structure of industrial symbiosis at Kalundborg, Denmark which includes the non-industrial advantages of sharing water, distributing district heat to local homes, etc.

The paper discusses five eco-industrial park models: through waste exchanges, within an organization, among collocated firms in a park, among local firms not collocated, among firms organized virtually in broader region; and addresses features gives examples for each model..

It also discusses various tools and approaches for designing industrial ecology including: inputoutput matching, stakeholder processes, materials budgeting, stream based or business based, etc and explores why and when these approaches may be useful. Questions of viability and usefulness of these approaches are examined and reasons given why they may or may not be advantageous for a company. Evolutionary approaches where industries evolve in concert with each other are discussed for the development of industrial symbiosis, particularly places in which development will be economically beneficial and likely to occur as more businesses become aware of the possibilities.

Chertow, M.R; *"Uncovering" Industrial Symbiosis* Journal of Industrial Ecology Volume 11, (2007) Number 1

Raymond, P; Smolenaars, T; *Supporting pillars for industrial ecosystems* Journal of Cleaner Production Vol. 5 (1997) No. I-2, pp. 61-14

Faucheux, S; Nicolai, I; *Environmental technological change and governance in sustainable development policy* Ecological Economics 27 (1998) pp. 243–256

Grant, J; *Planning and Designing Industrial landscapes for eco-efficiency* Journal of Cleaner Production Vol. 5, (1997) No. 1-2 pp 75-78

Kazaglis, A; K; Fagan, J; Damien Giurco, D; *Identifying and Assessing Industrial Ecology Opportunities in Melbourne* Enviro 08

Korhonena, J; Juha-Pekka Analysing the evolution of industrial ecosystems: concepts and application Ecological Economics 52 (2005) pp169–186

Roberts, B; *The Application of Industrial Ecology Principles and Planning guidelines for the development of eco-industrial parks: an Australian Case Study* Journal of Cleaner Production Vol. 12 (2004) No. 1-2 pp 997 – 1010

Shi, H; Chertowa, M; Song, Y; *Developing country experience with eco-industrial parks: a case study of the Tianjin Economic-Technological Development Area in China* Journal of Cleaner Production 18 (2010) 191–199

Yang, P; Boon Lay, O; Applying ecosystem concepts to the planning of industrial areas: a case study of Singapore's Jurong Island Journal of Cleaner Production 12 (2004) 1011–1023

This paper uses the example of Jurong Island to reconcile the concepts of industrial and landscape ecology which have been adopted in the design elements of the Oakajee Industry Ecology Strategy. Industrial ecology focuses on increasing the material and energy flow from producers / consumers to recyclers or industries that can use waste material. Landscape ecology focuses on the spatial and landscape patterns of industrial parks and the surrounding environment to develop an eco-like flow among industries. Yang and Lay propose a new concept of "nurtured landscape" for mediating between the natural ecosystem and urban / industrial environment, a concept that integrates new ecological technology and landscape design to "ameliorate" the effects of pollution.

The article continues to explain a few guidelines for the development of landscape design, in particular four indispensable special patterns that are claimed to be necessary for an ecologically sound environment: large natural vegetation patches, connectivity among patches, major vegetated stream corridors, and "bits of nature" as a stepping stone system between larger patches. They then try to apply these necessities to industrial ecosystems, creating the "nurtured environment", and describe how this might be applied to Jurong Island.

Articles relating to specific applications of industrial ecology

Energy and Carbon

Agnoluccia, P; Ekinsa,P; Iacopinia, G; Andersonb, K; Bowsb, A; Manderb, S; Shackleyb, S; *Different scenarios for achieving radical reduction in carbon emissions: A decomposition analysis* Ecological Economics 68 (2009) 1652 – 1666

Jiang, P; Tovey, K; Overcoming barriers to implementation of carbon reduction strategies in large commercial buildings in China Building and Environment (2009) pp 1–9

Li, J; Colombier, M; *Managing carbon emissions in China through building energy efficiency* Journal of Environmental Management 90 (2009) 2436–2447

Nowak, D; *Atmospheric Carbon Reduction by Urban Trees* Journal of Environmental Management (1992) 37, 207 - 217

Sovacool, B; Brown, M; *Twelve metropolitan carbon foot prints: A preliminary comparative global assessment* Energy Policy (2009)

van Beers, D; Biswas, W.K; A regional synergy approach to energy recovery: The case of the Kwinana industrial area, Western Australia Energy Conversion and Management 49 (2008) 3051–3062

Transport

Hayashi, Y; Isobe, T; Tomita, Y; *Modelling the long term effects of transport and land use policies on industrial location behaviour – A discrete choice model system*, Regional Science and Urban Economics 16(1986) pp123-143

Leitham, S; Ronald W. McQuaid, R; John D. Nelson, J; *The influence of transport on industrial location choice: a stated preference experiment* Transportation Research Part A 34 (2000) pp 515-535

Martina, P; Rogers, C; *Industrial location and public infrastructure* Journal of International Economics 39 (1995) 335-351

Moria, T; Nishikimib, K; *Economies of transport density and industrial Agglomeration* Regional Science and Urban Economics 32 (2002) 167–200

Materials

Lowe, E.A; Creating by-product resource exchanges: strategies for eco-industrial parks Journal of Cleaner Production Vol. 5 (1997) No. 1-2 pp 57-65

van Beers, D; Bossilkova A; Lunda, B; *Development of large scale reuses of inorganic byproducts in Australia: The case study of Kwinana, Western Australia* Resources, Conservation and Recycling 53 (2009) 365–378

van Beers, D; Corder, G; Bossilkov, A; van Berkel, R; *Industrial Symbiosis in the Australian Minerals Industry The Cases of Kwinana and Gladstone* Journal of Industrial Ecology Volume 11 (2007) Number 1

Sagar, A; Frosch, R; A perspective on industrial ecology and its application to a metals-industry ecosystem Journal of Cleaner Production Vol. 5 (1997) No. 1-2, pp. 3945

Willke, T; Vorlop, K; Industrial bioconversion of renewable resources as an alternative to conventional chemistry Applied Microbiology Biotechnology 66 (2004) pp 131–142

Appendix A

Details of Identification of Industries

Details of Identification of Industries

1 Identifying potential industries

A generalised list was developed of industries that, potentially, could locate into the OIE. Sources used to develop this list included:

- The Australian and New Zealand Standard Industrial Classification (ANZSIC)²¹ to provide an overview of types of industries that may be relevant to the region
- Mineral processing industries identified, from a market analysis by ACIL Tasman²², as being economically feasible to locate in the Estate within a relatively short time frame.
- Using regional information sources²³ and discussions with individuals within the mining industry to identify mineral processing industries that may, given the mineralogy of the region and available mining/mineral processing technology etc, locate into the Estate at some stage.
- Regionally significant agriculture-related industries that could locate into the OIE to take advantage of the location and the facilities provided by the Port.
- Industries that are not directly related to heavy industrial processing, as would be located in the SIA, but would support regional economic activities and the Port (e.g. transport, marine related services).
- Other non-mineral processing industries that had been identified as potentially suitable for the Estate (e.g. domestic waste-water treatment plant, stock holding in the buffer).
- Industries relevant to the operation of the industrial ecology of the OIE such as renewable energy generation, water treatment, by-product processing/management and storage.
- Innovative industries that link into global trends in industrial development such as production of non-petroleum based fuels.

This list was refined using the criteria below:

- Had the industry been identified in other studies?
- Did the mineralogy of the region support the notion of down-stream processing?
- Were there any well established competitors to the industry elsewhere in the State that would make it unlikely that it would locate to the OIE?

²¹ Australian Bureau of Statistics Australian and New Zealand Standard Industrial Classification (ANZSIC) 2006 (Revision 1.0)

 ²² ACIL Tasman Oakajee Market Analysis – Market Analysis for the Oakajee Industrial Estate and Oakajee Port 2009
 ²³ for example Mid West Development Commission MAJOR PROJECTS SUMMARY MID WEST REGION OF WA
 NOVEMBER 2009

- Was there an existing industry that was being challenged in its existing location and may want to relocate to the OIE for a more favourable context?
- Were there indications either in government policy, or market comment, that a particular industry would be looking for a favourable location?
- Was an industry needed to make the Industrial Ecology Strategy work?
- Was there a significant potential for the industry to expand to downstream processing or provide raw materials for other industries?

Based on this assessment, a list of industries that potentially could locate into the OIE were identified (refer to Table 1 on pages 12 and 13 of main report).

2 Industry Details

The industries shown in Table 1 were analysed by GHD Pty Ltd to determine their individual transport, water, energy, labour, land area etc. needs. The industries were also grouped according to their general characteristics, for example those that typically have heavy materials handling requirements and should be located close to the port and bulk commodity rail, those with high water and energy use etc. This information is shown in Table 2 on pages 14 – 16 of main report.

3 Generic Criteria for Industrial Cluster Location

The information gathered in Tables 1 and 2 relating to transport, water, energy and land area needs etc, was used to develop generic criteria for locating industrial clusters within the OIE. Four overarching Themes emerged from this analysis, within these Themes specific location criteria were identified. This information is shown in Table 2. These generic location criteria were tested against the likely industry list from Table 1 and are shown in Table A1.

4 Locating Industry Clusters based on Location Criteria

The information in Table 2 above was combined with information about the sizes of land areas required by different industries to create a layout for the Estate that has been included in the report.

Table A1Testing the industry clusters against location criteria

□ X Crucial location criteria O Potential location criteria

LOCATION CRITERIA >	RISK High risk profile	RISK Reduce risk between industries	TRANSPORT High volume materials into and out of the Port	TRANSPORT Close to Bulk Commodity Rail	TRANSPORT Close to Multi Product Rail	TRANSPORT High wide / wide loads	TRANSPORT Access to other material handling services e.g. conveyors	ENERGY / WATER High water requirements	ENERGY / WATER High energy requirements	LAND USE Requires Large Lots	LAND USE Significantly separate from mineral processing / manufacturing	LAND USE Specific area - SIC	LAND USE Specific area - GIA 1	LAND USE Specific area - GIA 2	LAND USE Specific area - Buffer Large Area north of the Oakajee River	LAND USE Specific area - Buffer East and north-east of SIC/GIA	LAND USE Specific area - Coastal zone
Ferrous mineral processing		0	X	X	Х		X	Х	X	X		X					
Large non-ferrous mineral processing		0	Х	X	X		Х	X	Х	Х		X					
Medium size non-ferrous mineral processing		0	Х		Х		Х	Х	Х			Х					
Large scale mineral processing/manufacturing (high impact if catastrophic failure occurs)	X	x	0	0	X		X	X	X			X					
Medium size mineral processing/manufacturing with lower transport requirements		0			X			0	0			X					
Water Factory		0					Х	X	Х			X					
Power Station / Energy Factory		0					Х	X	Х			X					
Industrialised Solid Waste Re-processing (ISWR)		0			X		X	0	0			X					
Agricultural Industrial Processing (AIP)		0			X		Х	0	0		0	Х					

Oakajee Industrial Estate – Industrial Ecology Strategy

Organic based industrial processing plant		0	X		X	0	0			X					
Heavy construction			X								X	X			
Heavy construction (large scale fabrication and transport)			X	X				X				X			
Warehousing and service centres			X					X	X		X	X			
Commercial businesses									X		X	X			
Warehouses and transport companies												X			
Grain handling			X						X						X
Infrastructure hub, port related services			X	Х					X						X
Marine Construction			X	X				X							X
Fuel Storage		X	X						0	0					X
Solid By-product Storage (SBS)					X			X	X				X		
Organic Waste Water Treatment (OWWT)					0				X					Х	
Agriculturally related land uses					0			X	X					X	
Hard rock quarry	0	0							X					Х	
Renewable Energy									0	ο			X		0

Table A2 Estimated land area, energy, water, transport needs based on potential industry types – information supplied by GHD Pty Ltd OAKAJEE INDUSTRIAL ESTATE: INDICATIVE INPUT/OUTPUT ASSESSMENT - SUMMARY Update: 16-Aug-10

e	31	
<u> </u>	de la	-

Land component	Indicative Area (Ha
Strategic industries (~75%)	851
Road / rail reserves, service corridors (~25%)	284
Total Strategic Industrial Area	1,135
General industries (~80%)	64
Road / rail reserves (~20%)	16
Total General Industry Area 1	80
General industries (~80%)	93
Road / rail reserves (~20%)	23
Total General Industry Area 2	116
Coastal zone - OPR (~40%)	401
Coastal zone - non OPR (~20%)	200
Coastal zone - not utilised (~10%)	100
Road / rail reserves, service corridors (~30%)	301
Total Coastal Zone	1,002
Special Control Area available (~90%)	3,664
Road / rail reserves, service corridors (~10%)	407
Total Buffer Zone	4,072
TOTAL OAKAJEE INDUSTRIAL AREA	6,324

Red text = data to be refined

Notes and limitations:

- Underlying assumptions and references are included in worksheet 'Assumptions and References'

- These are indicative and high level estimates based on limited information available at this point in time, and therefor subject to change
- Estimates are subject to industry mix to be located in Oakajee Estate (still unknown)
- There is no certainty about date/year when the Oakajee industrial estate will be fully developed
- Estimates do not take into account ongoing industry expansions and increasing efficiencies and technology developments over time

- Inputs and outputs cover Oakajee Industrial Estate. Inputs and outputs from OPR are not included

- These estimates cover operation of industries. Estimates do not cover potential higher demands during construction period
- Disclaimer: GHD does not control its use therefore the content of the spreadsheet is not assured by GHD

Please direct questions or comments to:

Dick van Beers Principal Sustainability Consultant 239 Adelaide Terrace PERTH WA 6004 Australia

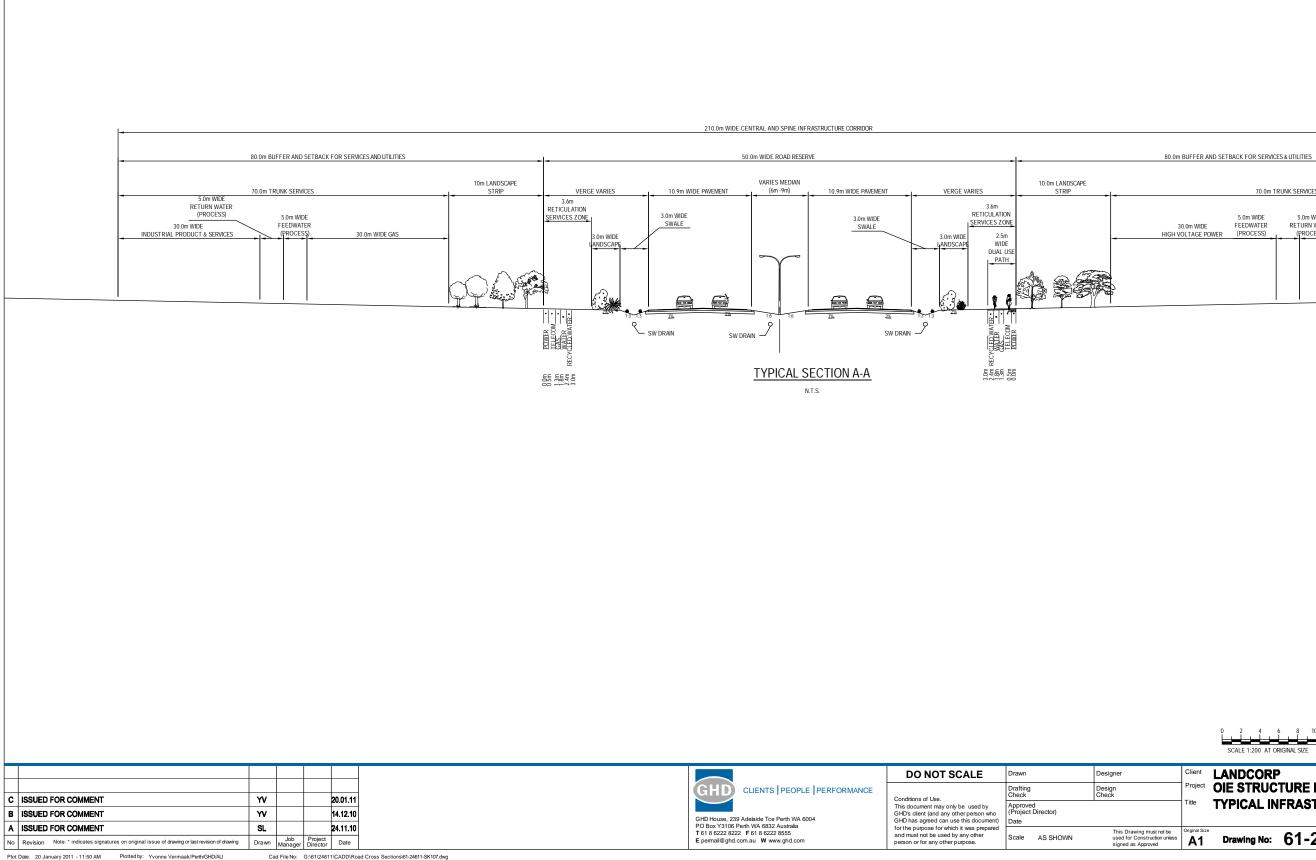
T: 08 6222 8476 dick.vanbeers@ghd.com.au

TDS TDS ~ 100 to 200 mg/L ~ 800 to 1000 mg/L

							DOTE		_		DOTEN		TDUTO
Potential industry types	Total area		Direct employme	nt	Power	Gas		NTIAL KEY INPUTS High quality industry		Raw / source	Water discharge	Products	By-products /
Potential muusity types	i otaj area	Total	'White collar'	'Blue Collar'	Fower	Gas	potable water	feed water	(lower quality)	materials	water discharge	FIGURES	wastes
	Ha	persons	persons	persons	MW	TJ/a	ML/a (ktpa)	ML/a (ktpa)	ML/a (ktpa)	ktpa	ML/a (ktpa)	ktpa	ktpa
STRATEGIC INDUSTRY AREA													
Ferrous mineral stockpiling and pre-treatment		1											
Magnetite iron ore pelletising plant	60	400	120	280	10	2,000	11	1,050	1,950	4,725	2,408	4,500	225
Sub-total	60	400	120	280	10	2,000	11	1,050	1,950	4,725	2,408	4,500	225
Ferrous mineral processing		1	-				-			-	1		
DRI / alternative smelting iron plant	70	400	120	280	60	50,000	11	2,100	3,900	5,250	4,815	2,000	726
Integrated steel making plant	100	400	120	280	80	50,000	11	3,500	6,500	6,072	8,025	2,000	730
Sub-total	170	800	240	560	140	100,000	22	5,600	10,400	11,322	12,840	4,000	1,456
Large size non-ferrous mineral processing / manu	facturing (high ene	rgy and water	use)								1		
Large size nickel processing plant	200	400	120	280	15	20,000	11	1,750	3,250	222	4,013	60	99
Sub-total	200	400	120	280	15	20,000	11	1,750	3,250	222	4,013	60	99
Medium size non-ferrous mineral processing / ma	nufacturing (high e	nergy and wat	er use)										
2 Medium size non-ferrous processing plants	80	400	120	280	15	20,000	11	1,750	3,250	222	4,013	60	39
Sub-tota	80	400	120	280	15	20,000	11	1,750	3,250	222	4,013	60	39
Water supply													
Water factory	40	15	5	11	22	0	0.4	0.2	0	0	10,000	40,000	1.2
Sub-total	40	15	5	11	22	0	0	0.2	0	0	10,000	40,000	1.2
Energy supply													
Energy factory (steam, electricity, heat, chill)	40	25	8	18	Unknown	Unknown	0.7	Unknown	Unknown	0	Unknown	Unknown	0
Sub-total	40	25	8	18	0	0	1	0	0	0	0	0	0
Non-ferrous mineral processing / manufacturing					<u> </u>		<u> </u>				<u> </u>		v
Large scale manufacturing plant	50	200	60	140	10	2,500	5	350	650	1,050	803	1,000	50
Sub-total	50	200	60	140	10	2,500	5	350	650	1,050	803	1,000	50
Non-ferrous mineral processing / manufacturing				140	10	2,000	v	000		1,000		1,000	
3 Medium scale manufacturing plants	60	300	90	210	12	3,000	8	525	975	1,575	1,204	1,500	75
Sub-total	60	300	90	210	12	3,000	8	525	975	1,575	1,204	1,500	75
Solid waste industrial processing (SWIP)	00		50	210	12	3,000	0	525	315	1,575	1,204	1,000	75
Large scale processing plant	50	200	60	140	15	2,500	5	700	1,300	893	1,605	850	43
Sub-total	50	200	60	140	15	2,500	5	700	1,300	893	1,605	850	43
Agricultural industrial processing (AIP)	50	200	60	140	10	2,500	5	700	1,300	093	1,005	000	43
	100	200	60	140	20	500	5	1,000	1,000	2,200	3,300	2,000	200
2 Organic based processing plants													
Sub-total	100	200	60	140	20	500	5	1,000	1,000	2,200	3,300	2,000	200
Heavy construction	10	75	23	53	7	130	2	50	50	105	83	100	<u>^</u>
Heavy construction company	10				-							100	6
Sub-total	10	75	23	53	7	130	2	50	50	105	83	100	6
Total Strategic Industry Area	860	3,015	905	2,111	266	150,630	82	12,775	22,825	22,314	40,266	54,070	2,194
GENERAL INDUSTRIAL AREA 1										1.515		1.500	
6 Warehouses and transport companies	30	300	90	210	5	34	7	8	23	1,515	24	1,500	15
10 Commercial businesses	10	200	200	0	2	75	4	3	0	10	2	10	0
8 General industries	24	320	96	224	4	192	3	160	160	404	264	400	4
Total General Industry Area 1	64	820	386	434	10	301	14	170	183	1,929	290	1,910	19
GENERAL INDUSTRIAL AREA 2													
Heavy construction and general industry					1								
4 Heavy construction companies	40	300	90	210	6	520	8	200	200	315	330	400	24
8 General industries	24	320	96	224	4	312	9	160	160	404	264	400	4
Sub-total	64	620	186	434	10	832	17	360	360	719	594	800	28
Warehousing, service centre					[-			
4 Warehouses and transport companies	20	200	60	140	3	23	4	5	15	1,010	16	1,000	10
10 Commercial businesses	10	200	200	0	2	75	4	3	0	10	2	10	0
Sub-total	30	400	260	140	5	98	9	8	15	1,020	18	1,010	10
Total General Industry Area 2	94	1,020	446	574	15	930	26	368	375	1,739	612	1,810	38
COASTAL ZONE													
Grain handling facility	25	50	15	35	6	29	1	1	4	18	4	18	0.2
Infrastructure hub, port related services	135	250	75	175	30	154	7	50	250	2,525	233	2,500	25
3 marine construction companies	30	225	68	158	21	390	6	150	150	315	248	300	18
Fuel storage	10	50	15	35	2	11	1	10	25	600	28	597	3
Total Coastal Zone	200	575	173	403	59	584	15	211	429	3,458	512	3,415	46
BUFFER ZONE										-,		-,	
Inorganic solid by-product storage and processing	550	40	8	32	15	2,000	1.1	0	1,000	1,490	750	1,118	373
Organic Waste Water Treatment (OWWT)	75	20	4	16	0	2,000	0.5	0	0	1,625	1,300	293	33
Agriculturally related and uses	366	20	4	20	0	0	0.5	0	11	1,625	3	293 18	33 1
5 ,	366	25 10	-	20	0	0		0	0	19	3		1
Renewable energy			2	-	-		0.2		-			Unknown	
Total Buffer Zone	1,358	95	19	76	15	2,000	2	0	1,011	3,134	2,053	1,428	406
Total Oakajee Industrial Estate	2,576	5,525	1,928	3,597	366	154,445	140	13,524	24,822	32,574	43,733	62,633	2,703

Appendix **B**

Typical Infrastructure Corridor



be nless	Original Size	Drawing No:	61-2	24611-	SK107	Rev: C
	Title	TYPICAL IN	IFRAS	FRUCTUR		ł
	Project	OIE STRUC				_
	Client	LANDCORF				
		SCALE 1:200 AT O	RIGINAL SIZE	4		SKETCH

NOTE:

TYPICAL INFRASTRUCTURE CORRIDORS ARE INDICATIVE AND BASED ON ULTIMATE DEVELOPMENT OF THE OIE, FINAL DEVELOPMENT OF THE PROPOSED INFRASTRUCTURE WILL BE STAGED AS REQUIRED TO

MEET DEMAND AS INDUSTRIES LOCATE & EXPAND AT THE OI	ιE
4 6 8 10m	
I:200 AT ORIGINAL SIZE	T/

0		2		4	6		8		10m
						_		-	
	SCA	LE 1	1:200	D AT	OR	IGIN	AL SI	ZE	

	70.0m T	RUNK SERVICES		
30.0m WIDE IGH VOLTAGE POWER	5.0m WIDE FEEDWATER (PROCESS)	5.0m WIDE RETURN WATER (PROCESS)	30.0m INDUSTRIAL PRODUCT & SERVICES	